

AGENDA

SUMTER COUNTY TRANSPORTATION DISADVANTAGED COORDINATING BOARD

Tuesday, December 4, 2018 - 2 p.m.

The Villages Sumter County Service Center 7375 Powell Road, Room 102, Wildwood, FL

CALL REGULAR MEETING TO ORDER

Proper Noticing, Roll-Call, Determination of Quorum

- I. AGENDA UPDATE
- II. **OPPORTUNITY FOR PUBLIC COMMENT** (on agenda items or general comments)
- III. PRESENTATION None

IV. CONSENT AGENDA

- A. <u>Approval of September 11, 2018 Annual Public Hearing Minutes</u> (page 3)
- B. <u>Approval of September 11, 2018 Meeting Minutes</u> (pages 4-6)

V. ACTION ITEMS

A. <u>Approval of 2019 Meeting Schedule</u> (page 7) *Staff recommends four (4) meeting dates in 2019 during the months of March, June, September and December. The dates are recommended in order to accommodate the due dates for required items to be sent to the TD Commission. All TDCB meetings will held at The Villages Sumter County Service Center beginning at 2 pm.*

1. March 12,2019 2. June 11,2019 3. September 10,2019 4. December 3,2019 Attachment: Draft 2019 Sumter County TDCB Meeting Schedule B. <u>Approval of the Sumter County Transportation Disadvantaged Service Plan Major Update.</u> Ann Joslin and Robert Gregg, CUTR (Pages 8-80)

The Transportation Disadvantaged Service Plan (TDSP) reflects Sumter County's commitment to maintain and improve transportation services for the transportation disadvantaged and to serve as a strategic framework for the future. The TDSP is implemented by the CTC and TDCB. The TDSP is updated annually with a major update produced every five years. Completion of a TDSP is a requirement for receiving certain public transportation funds. The TDSP lays out a strategy for meeting these requirements through development, service, and quality assurance components. The TDSP is required by the State of Florida Commission for the Transportation Disadvantaged (CTD) and approved by the Transportation Disadvantaged Coordinating Board (TDCB).

The Lake ~ Sumter MPO has engaged the services of the Center for Urban Transportation Research at the University of South Florida to work cooperatively with the TDCB, members of the general public, and the staff of the MPO and Sumter County Transit to prepare the TDSP Major Update for the period FY 2018/19 – FY 2022/23. Attachments:

VI. DISCUSSION ITEMS

A. <u>FY 2019/20 Section 5310 and 5311 Grant Updates</u> FDOT Section 5310, 5311, CTC staff will provide an update on the grant applications to be submitted.

VII. REPORTS

- A. Florida CTD
- B. FDOT
- C. Ride Right, LLC
- D. Sumter County CTC
- E. Lake~Sumter MPO

VIII. BOARD MEMBER COMMENTS

IX. ADJOURNMENT

X. NEXT MEETING: Tuesday, March 12, 2019 @ 2:00 p.m. - The Villages Sumter County Service Center

Pursuant to the provisions of Chapter 286, Florida Statutes, Section 286.0105, if any person decides to appeal any decision made by the Lake-Sumter Metropolitan Planning Organization with respect to any matter considered at the meeting, he or she may need to ensure that a verbatim record of the proceedings is made, which record includes the testimony and evidence upon which the appeal is to be based. All interested citizens are welcome to attend. Persons with disabilities needing assistance to participate in any of these proceedings should contact the Lake-Sumter MPO, (352) 315-0170, at least 48 hours in advance of the scheduled meeting.



Sumter County Transportation Disadvantaged Coordinating Board Minutes – Annual Public Hearing Tuesday, September 11, 2018 The Villages Sumter County Service Center 7375 Powell Road, Room 102, Wildwood, FL

Members Present

Don Burgess, Chairman Jo Santiago Sheri Peterson Christine Norris Kim Rummell Sandra Woodard Steve Homan Thomas Chase, Vice Chairman Bebe Chudeusz

Members Absent

Jessie Riddle Mildred Haygood Bonnie Cowie Carlina Lindo Tamyika Young Gustavo Henriquez

Staff Present

Mike Woods Doris LeMay Jackey Jackson Brandy Cook Steve Baker Calvin Smith

Representing

Lake~Sumter MPO FDOT Dept. of Children & Families Public Education/Sumter County Schools Veterans Service Office Representing Veterans FL Association CAA/Economically Disadvantaged FL Department of Elder Affairs Medical Community Technical Advisor (non-voting)

Representing

Vocational Rehabilitation/Dept. of Education Person over 60, Representing the Elderly Citizen Advocate/User of the System Children at Risk Florida Agency for Healthcare Administration Regional Workforce Development Board

Representing

Lake~Sumter MPO Lake~Sumter MPO Sumter County Sumter County Ride Right Florida Agency for Healthcare Administration

CALL TO ORDER ANNUAL PUBLIC HEARING

The Annual Public Hearing was called to order by Chairman Burgess at 2:00 p.m. Staff announced that the meeting was properly noticed. Chairman Burgess stated the purpose of the Annual Public Hearing is to receive input on unmet needs or any other areas that relate to the local transportation services.

ADJOURNMENT: There being no public comments, the chairman closed the meeting at 2:02 p.m.

Chairman Don Burgess



Sumter County Transportation Disadvantaged Coordinating Board Minutes – September 11, 2018

The Villages Sumter County Service Center 7375 Powell Road, Room 102 Wildwood, FL

Members Present

Don Burgess, Chairman Thomas Chase, Vice Chair Jo Santiago Sheri Peterson Christine Norris Kim Rummell Sandra Woodard Steve Homan Bebe Chudeusz

Members Absent

Jessie Riddle Mildred Haygood Bonnie Cowie Carlina Lindo Tamyika Young Gustavo Henriquez

Staff Present

Michael Woods Doris LeMay Jackey Jackson Steve Baker

Representing

Lake~Sumter MPO Medical Community FDOT Dept. of Children & Families Public Education/Sumter County Schools Veterans Service Office Representing Veterans FL Association CAA/Economically Disadvantaged FL Department of Elder Affairs Technical Advisor (non-voting)

Representing

Vocational Rehabilitation/Dept. of Education Person over 60, Representing the Elderly Citizen Advocate/User of the System Children at Risk Florida Agency for Healthcare Administration Regional Workforce Development Board

Representing

Lake~Sumter MPO Lake~Sumter MPO Sumter County Ride Right, LLC

CALL TO ORDER

The meeting of the Sumter County Transportation Disadvantaged Coordinating Board (TDCB) was called to order at 2:03 p.m. by Chairman Burgess. Staff announced that the meeting was properly noticed, the roll was called, at which time it was noted that a quorum was present.

I. AGENDA UPDATE None

II. OPPORTUNITY FOR PUBLIC COMMENT (on agenda items or general comments)

III. ACTION ITEM

A. <u>Approval of June 5, 2018 Minutes</u>

On a motion by Christine Norris seconded by Jackey Jackson and carried unanimously by a 9-0 vote, the Board approved the June 5, 2018 minutes as presented.

B. <u>Appointment of Vice-Chair</u>

The Board must appoint a Vice-Chair annually per bylaws. Discussion continued.

On a motion by Sandra Woodard to re-appoint Thomas Chase as Vice-Chair of the Sumter County TDCB, seconded by Jackey Jackson and carried unanimously by a 9-0 vote, the Board approved Thomas Chase as Vice-Chair.

C. <u>Appointment of Grievance Subcommittee Members</u>

Commissioner Don Burgess and Mike Woods provided the following list of Grievance Subcommittee Members to the Board for Approval: Jo Santiago, Karen Nolte, Bonnie Cowie, and Steve Homan. Jackey Jackson volunteered to serve on Subcommittee. Discussion continued.

On a motion by Christine Norris seconded by Jackey Jackson and carried unanimously by a 9-0 vote, the Board approved the above mentioned names to serve as Grievance Subcommittee Members.

D. <u>Appointment of Bylaws Subcommittee Members</u>

Commissioner Don Burgess and Mike Woods provided the following list of Bylaws Subcommittee Members to the Board for Approval: Bonnie Cowie, Sandra Woodard, and Thomas Chase. Discussion continued.

On a motion by Jacky Jackson, seconded by Steve Homan and carried unanimously by a 9-0 vote, the Board approved the above mentioned names to serve as Bylaws Subcommittee Members.

E. <u>Review of Sumter County CTC FY 2017/18 Annual Operations Report</u>

Jackey Jackson provided the CTC FY 2017/18 Annual Operations Report. Discussion continued.

On a motion by Sandra Woodard, seconded by Christine Norris and carried unanimously by a 9-0 vote, the Board approved the CTC 2017/18 Annual Operations Report.

IV. DISCUSSION ITEMS

- A. <u>Sumter County Transportation Disadvantaged Service Plan Major Update</u> Robert Gregg and Ann Joslin, CUTR provided a brief overview of the Sumter County Transportation Disadvantaged Service Plan – 2018 Major Update. Board Members provided input throughout the presentation.
- B. <u>Central Florida Mobility Week 2018</u> Jo Santiago, provided a brief update on Central Florida Mobility Week 2018. Discussion continued.

V. REPORTS

- A. <u>FDOT</u> Jo Santiago provided various updates
- B. <u>Ride Right, LLC</u> Jackey Jackson introduced Steve Baker to Board
- C. <u>Sumter County CTC</u> Jackey Jackson provided various updates
- D. <u>Lake~Sumter MPO</u> Commissioner Don Burgess introduced Mike Woods as new Executive Director of the Lake~Sumter MPO. Mike Woods provided various updates.

BOARD MEMBER COMMENTS – Commissioner Don Burgess remembered 9/11 and the Lives Lost.

ADJOURNMENT

There being no further business to discuss, the meeting adjourned at 3:29 p.m.

2019

			JANUARY	,						F	EBRUAR	Y		
Мо	Tu	We	Th	Fr	Sa	Su	1	Мо	Tu	We	Th	Fr	Sa	S
31	1	2	3	4	5	6		28	29	30	31	1	2	3
7	8	9	10	11	12	13		4	5	6	7	8	9	1
14	15	16	17	18	19	20		11	12	13	14	15	16	1
21	22	23	24	25	26	27		18	19	20	21	22	23	2
28	29	30	31	1	2	3		25	26	27	28	1	2	
4	5	6	7	8	9	10		4	5	6	7	8	9	1
			MARCH								APRIL			
Мо	Tu	We	Th	Fr	Sa	Su	I	Мо	Tu	We	Th	Fr	Sa	S
25	26	27	28	1	2	3		1	2	3	4	5	6	-
4	5	6	7	8	9	10		8	9	10	11	12	13	1
11	12	13	14	15	16	17		15	16	17	18	19	20	2
18	19	20	21	22	23	24		22	23	24	25	26	27	2
25	26	27	28	29	30	31		29	30	1	2	3	4	1
1	2	3	4	5	6	7		6	7	8	9	10	11	1
			MAY								JUNE			
Мо	Tu	We	Th	Fr	Sa	Su	1	Мо	Tu	We	Th	Fr	Sa	S
29	30	1	2	3	4	5		27	28	29	30	31	1	:
6	7	8	9	10	11	12		3	4	5	6	7	8	(
13	14	15	16	17	18	19		10	11	12	13	14	15	1
20	21	22	23	24	25	26		17	18	19	20	21	22	2
27	28	29	30	31	1	2		24	25	26	27	28	29	3
3	4	5	6	7	8	9		1	2	3	4	5	6	
			JULY								AUGUST			
Мо	Tu	We	Th	Fr	Sa	Su	I	Мо	Tu	We	Th	Fr	Sa	S
1	2	3	4	5	6	7		29	30	31	1	2	3	4
8	9	10	11	12	13	14		5	6	7	8	9	10	1
15	16	17	18	19	20	21		12	13	14	15	16	17	1
22	23	24	25	26	27	28		19	20	21	22	23	24	2
29	30	31	1	2	3	4		26	27	28	29	30	31	
5	6	7	8	9	10	11		2	3	4	5	6	7	8
		S	eptembe	R							OCTOBEF	{		
Мо	Tu	We	Th	Fr	Sa	Su	I	Мо	Tu	We	Th	Fr	Sa	S
26	27	28	29	30	31	1		30	1	2	3	4	5	(
2	3	4	5	6	7	8		7	8	9	10	11	12	1
9	10	11	12	13	14	15		14	15	16	17	18	19	2
16	17	18	19	20	21	22		21	22	23	24	25	26	2
23	24	25	26	27	28	29		28	29	30	31	1	2	
30	1	2	3	4	5	6		4	5	6	7	8	9	1
		N	IOVEMBE	R						C	ecembe	R		
Мо	Tu	We	Th	Fr	Sa	Su	I	Мо	Tu	We	Th	Fr	Sa	S
28	29	30	31	1	2	3		25	26	27	28	29	30	
4	5	6	7	8	9	10		2	3	4	5	6	7	:
11	12	13	14	15	16	17		9	10	11	12	13	14	1
18	19	20	21	22	23	24		16	17	18	19	20	21	2
		27	28	29	30	1		23	24	25	26	27	28	2
25	26	27	20	25	50	-		25	<u> </u>	20	20	21		

SUMTER COUNTY TRANSPORTATION DISADVANTAGED SERVICE PLAN

MAJOR UPDATE FY 2018/19 – FY 2022/23

> ADOPTED December 4, 2018

Prepared for:

Lake~Sumter Metropolitan Planning Organization

In Coordination with:

Sumter County Transportation Disadvantaged Coordinating Board

&

Sumter County Transit





Prepared by:

The University of South Florida Center for Urban Transportation Research

Table of Contents

List of Tables	iii
List of Figures	iii
Local Coordinating Board Membership Certification	1
Roll Call Vote	2
Development Plan	3
Introduction to the Service Area	3
Background of the TD Program	3
CTC Designation and History	3
Organizational Chart	4
Consistency Review of Other Plans	5
Public Participation	9
Service Area Profile/Demographics	11
Land Use	11
Population Composition	12
Total Population Estimates, Density, Age, Employment, Disability and Travel Charact	eristics12
Employment Characteristics	17
Largest Employers	
Housing Classification and Patterns	20
Educational Profile	21
Automobile Ownership and Travel Characteristics	22
Travel Mode	23
Inter-County Commuter Flows	23
Major Trip Generators/Attractors	24
Historical Tradition	24
Government and Institutional Descriptions	25
Inventory of Available Services	27
CTD Trend Analysis	
CTC Peer Review Analysis	32
Peer Comparison: Demographics	33
Peer Comparison: Performance Measures	25

Needs Assessment
Forecasts of the Transportation Disadvantaged Population
Goals, Objectives, Strategies41
Implementation Schedule47
Service Plan47
Operations
Types, Hours and Days of Service47
Accessing Services
Transportation Operators and Coordination Contractors51
Public Transit Utilization
School Bus Utilization
Vehicle Inventory
System Safety Program Plan Certification53
Inter-County Services
Emergency Preparedness and Response53
Education Efforts and Marketing54
Education Efforts and Marketing54 Acceptable Alternatives
Acceptable Alternatives
Acceptable Alternatives 54 Service Standards 54 Smoking, Eating and Drinking on Vehicles 58 Local Complaint and Grievance Procedure Process 62 CTC Monitoring Procedures for Coordination Contractors 63 Planning Agency Evaluation Process 63 Cost/Revenue Allocation and Rate Structure Justification 64 Quality Assurance 64
Acceptable Alternatives 54 Service Standards 54 Smoking, Eating and Drinking on Vehicles 58 Local Complaint and Grievance Procedure Process 62 CTC Monitoring Procedures for Coordination Contractors 63 Planning Agency Evaluation Process 63 Cost/Revenue Allocation and Rate Structure Justification 64 Quality Assurance 66 Appendices 67
Acceptable Alternatives 54 Service Standards 54 Smoking, Eating and Drinking on Vehicles 58 Local Complaint and Grievance Procedure Process 62 CTC Monitoring Procedures for Coordination Contractors 63 Planning Agency Evaluation Process 63 Cost/Revenue Allocation and Rate Structure Justification 64 Quality Assurance 66 Appendices 67 Appendix A: Private Provider Inventory A-1
Acceptable Alternatives

List of Tables

Table 1. Population and Population Density	
Table 2. Population Age Distribution, 2016	13
Table 3. Annual Household Income Distribution, 2016	15
Table 4. Employment Characteristics for Sumter County, April 2018	18
Table 5. Sumter County's Largest Employers	18
Table 6. Average Wages by Major Industry. 2016 Preliminary	19
Table 7. Single Family Home Sales 2017 - 2018	21
Table 8. Sumter County Colleges	21
Table 9. Educational Attainment	22
Table 10. Vehicle Availability Distribution, 2016	22
Table 11. Travel Time to Work	22
Table 12. Mode of Travel to Work Distribution	23
Table 13. Inter-County Commuter Flows	23
Table 14. Annual Household Income Distribution	25
Table 15. Sumter County CTC Trend Analysis	30
Table 16. Peer CTC Characteristics	33
Table 17. Demographic Comparison of Peer CTCs	34
Table 18. Demographic Comparison Between Sumter County and Peer CTCs (2017)	34
Table 19. Performance Measures for Peer CTCs (2017)	35
Table 20. Performance Comparison Between Sumter County and Peer CTCs (2017)	36
Table 21. TD Population Estimates	39
Table 22. Critical Need Population	40
Table 23. Critical Need Trip Rates	40
Table 24. Critical Need Trip Demand	41
Table 25. 2018 Poverty Guidelines	49
Table 26. Deviated Fixed Route Ridership	52

List of Figures

Figure 1. Organization Chart for TD Service Delivery	4
Figure 2. Land Use Designations	12
Figure 3. Population 65+ Years of Age	14
Figure 4. Population Below the Poverty Level	16
Figure 5. Sumter County Cities and Census Designated Place	26
Figure 6. Orange Shuttle	28
Figure 7. Wildwood Circulator	29
Figure 8. Passenger Trips (000's)	31
Figure 9. Total Vehicles	31
Figure 10. Total Vehicle Miles (000's)	31

Figure 11. Total Revenue Miles (000's)	
Figure 12. Vehicle Miles per Trip	31
Figure 13. Cost per Paratransit Trip	31
Figure 14. Cost per Total Mile	
Figure 15. Accidents per 100,000 Veh. Miles	
Figure 16. Vehicle Miles Between Roadcalls	
Figure 17. Total Vehicles	
Figure 18. Passenger Trips (000's)	
Figure 19. Total Vehicle Miles (000's)	
Figure 20. Total Revenue Miles (000's)	
Figure 21. Vehicle Miles per Trip	
Figure 22. Cost per Paratransit Trip	
Figure 23. Cost per Total Mile	
Figure 24. Accidents per 100,000 Veh Miles	
Figure 25. Vehicle Miles Between Road Calls	
Figure 26. Category 1 TD Populations	

Local Coordinating Board Membership Certification

Name: Lake~Sumter Metropolitan Planning Organization

Address: <u>225 W. Guava Street, Suite 211, Lady Lake, FL 32159</u>

The Metropolitan Planning Organization/Designated Official Planning Agency named above hereby certifies to the following:

- The Membership of the Local Coordinating Board, established pursuant to Rule 41-2012(3), FAC, does in fact represent the appropriate parties as identified in the following list; and
- 2. The membership represents, to the maximum extent feasible, a cross section of the local community.

Signature: _____

Date: _____

REPRESENTATION	MEMBER	ALTERNATE
Chairman, Lake~ Sumter MPO	Comm. Don Burgess	N/A
Vice-Chair, Medical Community	Thomas Chase	Nathan Overstreet
Citizen Advocate	Vacant	
Children at Risk	Carlina Lindo	N/A
Elderly	Vacant	
Person with a Disability	Vacant	
Public Education	Christine Norris	David Williams
Dept. of Transportation	Joe Santiago	Carlos Colón
Dept. of Children and Families	Sheri Peterson	Beth Thomas
Dept. of Elder Affairs	Steve Homan	Kayla Jones
Dept. of Health Care Adm.	Calvin Smith	Tamyika Young
Regional Workforce Board	Gustavo Henriquez	Donna Andrews
Veteran Services	Kim Rummell	
Private for Profit Transportation Industry	Vacant	
Vocational Rehabilitation/Dept. of Education		Jessie Riddle
FL Association CAA/Economically Disadvantaged	Sandra Woodward	
Citizen Advocate, System User	Bonnie Cowie	N/A
Bebe Chudeusz	Technical Advisor	

we

We further certify that the rates contained herein have been thoroughly reviewed, evaluated and approved. This Transportation Disadvantaged Service Plan was reviewed in its entirety and approved by the Board at an official meeting held on December 4, 2018.

The Transportation Disadvantaged Coordinating Board hereby certifies that an annual evaluation of the Community Transportation Coordinator was conducted consistent with the policies of the Commission for the Transportation Disadvantaged and that all recommendations of that CTC Evaluation have been

Date

Commissioner Don Burgess, TDCB Chair

Approved by the Commission for the Transportation Disadvantaged

addressed or incorporated in this Service Plan.

Steven Holmes, Executive Director CTD

Date	

MEMBER REPRESENTING YES NO ABSENT Lake~ Sumter MPO Comm Don. Burgess Vacant Citizen Advocate Carlina Lindo Children at Risk Vacant Elderly Vacant Person with a Disability **Christine Norris** Public Education, Lake County Schools Jo Santiago Dept. of Transportation Sheri Peterson Dept. of Children and Families Steve Homan Dept. of Elder Affairs Calvin Smith Dept. of Health Care Adm. **Gustavo Henriquez Regional Workforce Board Kim Rummell Veteran Services** Thomas Chase Local Medical Community

FL Association CAA/Economically Disadvantaged

Vocational Rehabilitation/Dept. of Education

Private for Profit Transportation Industry

Citizen Advocate, System User

Transportation Disadvantaged Service Plan Major Update

Approval of Sumter County's

Roll Call Vote

Sandra Woodward

Jessie Riddle

Vacant

Bonnie Cowie

Development Plan

Introduction to the Service Area

Background of the TD Program

Florida's Transportation Disadvantaged (TD) Program was created in 1979 and re-enacted in 1989. The 1989 act created the Florida Transportation Disadvantaged Commission (currently the Florida Commission for the Transportation Disadvantaged) to enhance local participation in the planning and delivery of coordinated transportation services through the creation of local coordinating boards (LCBs) and Community Transportation Coordinators (CTCs). Local planning organizations assist the Commission and Local Coordinating Boards (LCBs) implement the TD program in designated service areas.

CTCs are business units or local public transportation providers that are responsible for providing or arranging the delivery of transportation services to the TD population. TD are "those persons who because of physical or mental disability, income status, or age are unable to transport themselves or purchase transportation and are, therefore, dependent on others to obtain access to health care, employment, education, shopping, social activities, or other life-sustaining activities or children who are handicapped or high-risk or at-risk as defined in s. 411.202, Florida Statutes." (Chapter 427, Florida Statutes).

The designated CTC may provide all trips as a sole source, or the CTC may provide some trips and subcontract some (partial brokerage). The CTC may also function as a complete brokerage subcontracting all trips to approved operators.

The Commission provides financial support to the CTCs utilizing the Transportation Disadvantaged Trust Fund. Funds are for the purpose of reimbursing the CTC for a portion of the cost of each passenger trip provided to eligible non-sponsored transportation disadvantaged individuals, or for equipment to be utilized in the designated service area.

The Trust Fund is appropriated by the Legislature on an annual basis. The Commission then allocates a portion of the funds to each Florida's CTC utilizing a formula that considers the following:

- Performance passenger trips and passenger miles
- Need present of population that are seniors, persons with disabilities or low income
- Equity equal share to each county

CTC Designation and History

Sumter County first became a transportation provider in 1977 when the County established its Senior Services Program which began with one driver and two vehicles. The program provided transportation for residents 60 years of age and older to congregate meal sites, medical appointments, shopping centers and recreational facilities. In April 1993, the Florida Commission for the Transportation Disadvantaged (CTD) selected the Board of Sumter County Commissioners (BOCC) to serve as the Community Transportation Coordinator. In October 1993, the transportation section of the Senior Services Program was transferred into a newly created Transportation Services Department within Sumter County's Division of Public Services for the purpose of administering and operating the County's public transportation system. The system began operating as Sumter County Transit (SCT) under a partial brokerage system until FY 2012 when the County entered into a contract with Ride Right to provide transportation services. Effective October 1, 2011 SCT became a fully brokered system and continues to operate under a contract with Ride Right.

The Lake~Sumter MPO became the Designated Official Planning Agency (DOPA) for Sumter County in 2008. In that role, the MPO is responsible for recommending a CTC for Sumter County to the CTD. At its March 14, 2017 meeting, the CTD approved the MPO's recommendation to designate the BOCC to serve as the CTC through June 30, 2023.

Organizational Chart

Figure 1 below displays the organizational structure of entities involved in the delivery of TD services in Sumter County.

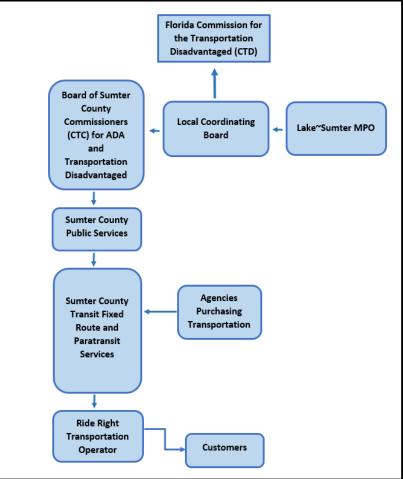


Figure 1. Organization Chart for TD Service Delivery

Consistency Review of Other Plans

Other plans reviewed during the preparation of this TDSP are listed below along with some examples of language included in the plans that are supportive of TDSP initiatives.

Unified Sumter County/Center Hill/Coleman/Webster Comprehensive Plan 2018 Update

Goal 2 Transportation: Provide for a safe, convenient and efficient multi-modal transportation system coordinated with the future land use map and designed to support all elements of this comprehensive plan.

Policy 2.2.1 Promote Compact Growth: The County and Cities shall promote compact growth with a variety of land uses within the Municipal Overlay Areas and Joint Planning Areas around each city as a means to promote walkable communities, support and efficient public transportation system, including transit, and reduce the length of trips to reach destinations.

Policy 2.2.5 Public Transit: The County shall maintain a transit system that meets residents' mobility needs in a cost effective and efficient manner.

a. Coordinate public transit efforts with the cities, adjacent counties, and the LSMPO to create an integrated transit system that will provide greater interconnection between urban areas, workplaces, and marketplaces;

b. By 2017, prepare a transit development plan to establish a strong link between the provision of transit services and land use decisions and future growth within the county; and

c. Promote land use patterns that support a compact public transit system.

Policy 2.2.8 Bicycle, Pedestrian, Transit Level of Service: The County and Cities adopt the following level of service standards for non-automobile modes of transportation (bicycle, pedestrian, and transit). This level of service standards are not regulatory, but provide a basis to monitor congestion and coordinate improvements.

- a. Bicycle Level of Service Standards. The County and Cities adopt a LOS "D" for bicycle facilities within the unincorporated areas of the County that are within the Urban Development Area, as shown on the Future Land Use and within the city limits of the City of Center Hill and the City of Webster. Within the unincorporated areas of the county outside of the Urban Development Areas, the County adopts a LOS "F" for bicycle facilities. A description of the level of service characteristics is provided in the data and analysis of this comprehensive plan.
- b. **Pedestrian Level of Service Standards.** The County and Cities adopt a LOS "D" for pedestrian facilities within the unincorporated areas of the County that are within the Urban Development Area, as shown on the Future Land Use Map and within the

city limits of the City of Center Hill and the City of Webster. Within the unincorporated areas of the county outside of the Urban Development Areas, the County adopts a LOS "F" for pedestrian facilities. A description of the level of service characteristics is provided in the data and analysis of this comprehensive plan

c. **Transit Level of Service Standards.** The County and Cities adopt a LOS "D" for transit within the unincorporated areas of the county that are within the Urban Development Area, as shown on the Future Land Use Map, and within the city limits of the City of Center Hill and City of Webster. Within the unincorporated areas of the county outside of the Urban Development Area, the County adopts a LOS "E" for transit. A description of the level of service characteristics is provided in the data and analysis of this comprehensive plan.

Lake~Sumter MPO 2040 Long Range Transportation Plan

Goal 1 - Investing in Transportation to Support a Prosperous Competitive Regional Economy

Objective - Provide an efficient, interconnected transportation system to advance and support the economic well-being and quality of life of the region.

Objective - Enhance access to jobs

Goal 2 – Provide a Safe and Secure Transportation System for All Users

Objective - Minimize crashes and fatalities for all modes of transportation

Objective - Improve safety for pedestrians and cyclists

Goal 3 - Proactively Manage the Operation of the Regionally Significant Transportation Facilities in the MPO Planning Area for All Users

Objective - Improve transportation options available to residents, business patrons and visitors

Objective - Balance regional capacity needs with human scale accessibility needs (Complete Streets)

Goal 4 – Improve Mobility Options and Connectivity for People and Goods

Objective - Increase modal opportunities and modal enhancements within communities

Goal 5 – Make Transportation Decisions that Support Communities' Visions and Promote Responsible Social, Economic and Environmental Decisions

Objective - Coordinate regional transportation planning efforts and local comprehensive planning efforts

Objective - Ensure Environmental Justice (EJ) is considered in all aspects of MPO planning

Wildwood 2035 Comprehensive Plan

GOAL 1 To provide for a safe, convenient, and efficient transportation system for motorized and non-motorized travel needs for the residents of the City of Wildwood.

OBJECTIVE 1.1 The City shall meet or exceed the Air Quality Standards established by the FDEP.

Policy 1.1.1 The City shall continue to plan for transportation alternatives to gasoline powered automobiles by planning efficient pedestrian and bicycle systems and by evaluating future feasibility for multi-modal systems, including bus and passenger rail transit, and by adapting streets, and parking structures to facilitate the use of alternatively powered vehicles such as electric and hybrid cars.

Policy 1.1.3 The City shall make an effort to promote public awareness about mass transit, car-pooling, bikeways, park-n-ride lots, and other alternative transportation modes as a means to reduce automobile emission pollution.

Policy 1.2.6 The City will work to find opportunities to collaborate on transit and bus routes to better serve citizens and students.

OBJECTIVE 1.3 The City shall target land areas and craft land uses which promote infill and urban renewal to create a vibrant City center of the City of Wildwood within the Central Sub-District.

Policy 1.3.2 General Development Standards. The PD shall incorporate the following principles to guide development in creating walkable, pedestrian friendly neighborhoods and communities: Higher densities and intensities shall be situated along transportation corridors designed to accommodate mass transit

OBJECTIVE 1.8 Develop a sustainable City through actions that reduce the emission of greenhouse gases.

Policy 1.8.2 New development areas shall be developed with neighborhoods that create a sense of place and incorporate the following features: Developed with an orderly transportation network that includes new collector roads and a recreational trail system. c. Provision for facilities to support the development of a public transit system.

OBJECTIVE 1.9 The City shall plan for and promote alternative modes of transportation to provide a safe and efficient multi-modal system and to provide for a possible reduction of individual motor vehicle travel.

Policy 1.9.1 All major roadways shall be designed as complete transportation thoroughfares, incorporating bicycle, pedestrian and transit features to achieve a true multi-modal system.

Policy 1.9.7 The City shall coordinate with Sumter County and the Lake~Sumter MPO to ensure that transit linkages are provided from the major transportation corridors along routes to land uses generating or attracting heavy traffic such as the Downtown area and within future Mixed Use Centers.

Policy 1.9.8 The special needs of transportation disadvantaged person shall be considered in the design of all public transit systems.

Policy 1.9.10 The City shall encourage densities along designation transit corridors and within Mixed Use Centers that promote and support public transportation.

OBJECTIVE 1.10 Promote innovative land development applications principles through the use of Planned Developments, Mixed use Developments and Cluster Design

Policy 1.10.8 The City shall implement development techniques that reduce the negative environmental impacts of development and redevelopment by: Promoting Citywide water and energy conservation through education, site design, landscaping, and building techniques (i.e. mixed uses, mass transit, solar power, increased tree canopy).

Policy 1.10.9 Mixed Use Centers shall require a pedestrian and bicycle friendly environment in which a compact mix of uses with densities and intensities that support transit can demonstrate energy efficiency by discouraging the use of the automobile and reducing vehicle miles traveled.

OBJECTIVE 1.13 The City of Wildwood shall promote transportation choice through construction of well-designed pedestrian, bicycle and transit facilities.

Policy 1.13.2 The City of Wildwood shall prioritize street segments with sidewalk gaps. The following criteria shall be used in prioritizing sidewalk gap improvements: 1. Proximity to public schools. 2. Proximity to major public parks or cultural facilities. 3. Proximity to high-density residential and commercial areas, or any area exhibiting (or potentially exhibiting) a high volume of walking.
4. Arterial and collector streets. 5. Proximity to transit routes. 6. Proximity to identified redevelopment areas.

GOAL 2 To develop a financially feasible transportation system that meets the needs of the City residents with utilization of all public and private funding sources available.

OBJECTIVE 2.1 The City will continue to identify specific revenue sources to be used in funding traffic system improvements.

Policy 2.1.3 The City shall minimize the impacts of development on constrained and backlogged corridors by placing an emphasis on increasing mobility through strategies that do not involve road expansion. Examples of these strategies include small-scale physical operational improvements, demand management strategies (e.g., ridesharing and vanpooling), the encouragement of alternative modes of travel (e.g., bicycle, transit) and others that are identified in the land development regulations

Transit 2060: Florida's Strategic Plan for Public Transportation

Goal: Make transportation decisions to support and enhance livable communities.

Goal: Provide a safe and secure transportation system for all users.

Goal: Maintain and operate Florida's transportation system proactively.

Goal: Improve mobility and connectivity for people and freight.

Public Participation

The powers and duties of Local Coordinating Boards (Chapter 427.0157 F.S) include the development of local service needs and the provision of information, advice, and direction to the CTC on the coordination of services to be provided to the transportation disadvantaged. The members of each board are appointed by the MPO or designated official planning agency. Each board is required to meet at least quarterly and shall:

- 1. Review and approve the coordinated community transportation disadvantaged service plan, including the memorandum of agreement, prior to submittal to the commission;
- 2. Evaluate services provided in meeting the approved plan;
- In cooperation with the community transportation coordinator, review and provide recommendations to the commission on funding applications affecting the transportation disadvantaged;
- 4. Assist the community transportation coordinator in establishing eligibility guidelines and priorities with regard to the recipients of non-sponsored transportation disadvantaged services that are purchased with Transportation Disadvantaged Trust Fund moneys.
- 5. Review the coordination strategies of service provision to the transportation disadvantaged in the designated service area;
- 6. Evaluate multicounty or regional transportation opportunities; and

7. Work cooperatively with local workforce development boards established in Chapter 445 to provide assistance in the development of innovative transportation services for participants in the welfare transition program.

Membership of the LCB is defined as follows:

- Chairperson who is an elected official from a county served by the LCB;
- Vice-Chairperson elected by the LCB;
- Local representative of the Florida Department of Transportation;
- Local representative of the Florida Department of Children and Family Services;
- Local representative of the Public Education Community which could include, but not be limited to, a representative of the District School Board, School Board Transportation Office, or Headstart Program in areas where the School District is repsponsible;
- Local representative of the Florida Division of Vocational Rehabilitation or the Division of Blind Services, representing the Department of Education;
- Person recommended by the local Veterans Service Office representing the veterans of the county;
- Person who is recognized by the Florida Association for Community Action (President), representing the economically disadvantaged in the county;
- Person over sixty representing the elderly in the county;
- Person with a disability representing the disabled in the county;
- Two citizen advocate representatives in the county; one who must be a person who uses the transportation service(s) of the system as their primary means of transportation;
- Local representative for children at risk;
- Chairperson or designee of the local mass transit or public transit system's board, except in cases where they are also the Community Transportation Coordinator;
- Local representative of the Florida Department of Elderly Affairs;
- Experienced representative of the local private for profit transportation industry. In areas where such representative is not available, a local private non-profit representative will be appointed, except where said representative is also the Community Transportation Coordinator;
- Local representative of the Florida Agency for Health Care Administration;
- Local representative of the Agency for Persons with Disabilities;
- Representative of the Regional Workforce Development Board established in chapter 445, F.S.; and,
- Representative of the local medical community, which may include, but not be limited to, kidney dialysis centers, long term care facilities, assisted living facilities, hospitals, local health department or other home and community based services, etc.

The Local Coordinating Board meets on a quarterly basis at the The Villages Sumter County Service Center in Wildwood, FL. that is an accessible location open to the public. In addition to the membership, other transportation partners including transportation disadvantaged passengers and human service and community-based organizations are notified of the meetings. Throughout the year, the MPO provides a variety of opportunities to share information and gain input from the public regarding its projects and initiatives In accordance with the Lake~Sumter MPO's Public Involvement Plan, on September 11, 2018 a publicly noticed TDCB meeting was held and a workshop format was utilized to solicit input from members and the general public about issues and opportunities to be considered during the development of the TDSP.

Service Area Profile/Demographics

Land Use

As shown in Figure 1 below, a large portion of the land use designations in Sumter County are agricultural (blue area) or conservation (green area). In the far northeastern portion of the County, the orange area signifies mixed-use development. Industrial development will occur primarily south of the intersection of U.S. Hwy 27 and I-75. Mixed use (lavender) and rural residential (brown) areas are scattered throughout the County.

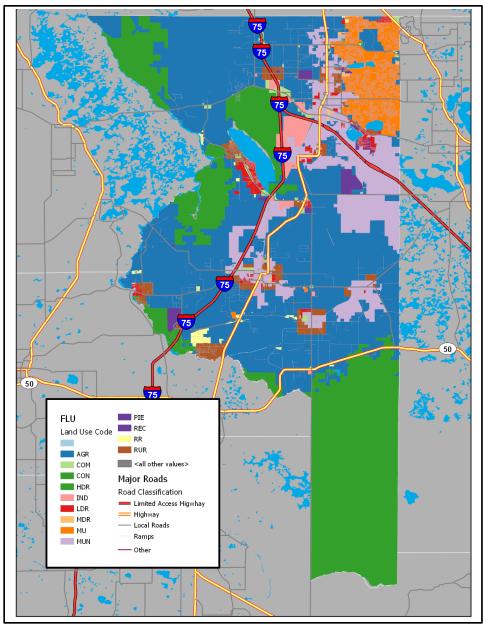


Figure 2. Land Use Designations

Population Composition

Total Population Estimates, Density, Age, Employment, Disability and Travel Characteristics

Table 1 below shows population estimates, growth and density in Sumter County as compared to the State of Florida. Between 2010 and 2016, Sumter County's population growth was estimated at 21.59 percent, which was approximately 16 percent higher than the population growth rate for Florida as a whole. Although a less reliable U.S. Census number due to the smaller sample size, based on the 2017 estimates the County's population growth between 2010 and 2017 was estimated to be 33.98 percent which was approximately 22 percent higher as compared to Florida.

Area	Population (2010)	Population (2016 ACS 5-year estimate)	Population (2017 estimate)	Population Growth (2010 - 2016)	Population Growth (2010 - 2017 estimate)	Land Area (sq. miles)	Density
Sumter County	93,420	113,589	125,165	21.59%	33.98	579.83	170.8
Florida	18,801,310	19,934,451	20,984,400	5.68	11.61	53,624.76	350.6

Table 1. Population and Population Density

Sources: U.S. Census Bureau, 2010 Population Data

U.S. Census Bureau, 2012-2016 American Community Survey 5-Year Estimates

U.S. Census Bureau, QuickFacts 2017 Population Estimates

U.S. Census Bureau, Census of Population and Housing. Land area is based on current information in the TIGER® database, calculated for use with Census 2010.

The population age distribution In Sumter County is significantly different than the state of Florida. There are far fewer younger residents with a major difference in the older population. Sumter County's population is comprised of 53.1 percent of residents 65 years of age and older as compared to 19.1 percent in the State of Florida.

Table 2. Population Age Distribution, 2016

Percentages of Age Cohorts (in Years)						
Area	0-19	20-34	35-54	55-64	65+	
Sumter County	8.6%	8.2%	13.9%	16.2%	53.1%	
Florida	22.8%	19.2%	26.0%	13.0%	19.1%	

Source: U.S. Census Bureau, 2012-2016 American Community Survey 5-Year Estimates

As shown in Figure 3 below, the Census block groups with the highest concentration of Sumter County residents ages 65 years and older (those individuals most likely to need TD services) are located in the northeastern portion of the County in the area of Wildwood and The Villages.

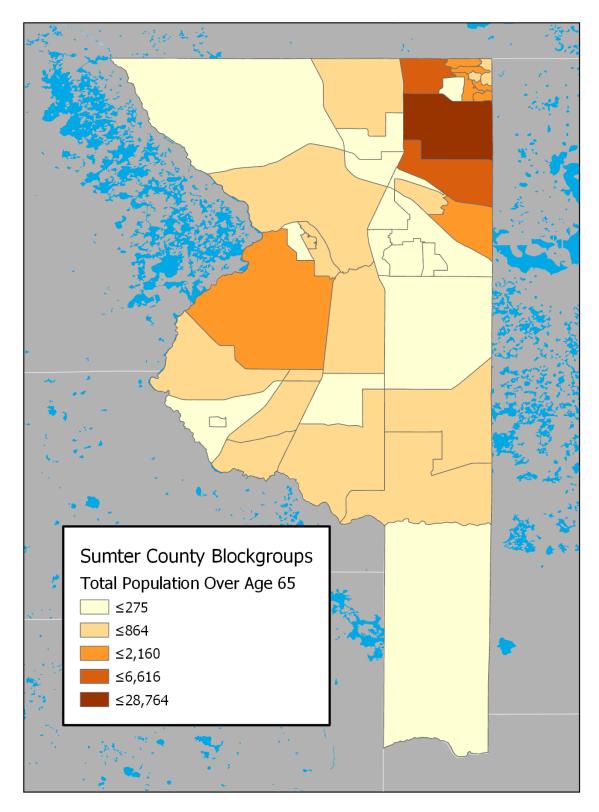


Figure 3. Population 65+ Years of Age

Table 3 displays the annual household income distribution in Sumter County as compared to Florida in 2016. The income of Sumter County residents is slightly lower than the State average in the categories up to an annual household income of \$34,999, slightly higher in the \$50,000 -\$74,999 income level category and identical for households earning \$75,000 or more per year.

Annual Household Income						
Sumter County	\$0-\$9,999	\$10,000- \$24,999	\$25,000- \$34,999	\$35,000- \$49,999	\$50,000- \$74,999	\$75,000+
Population	3,110	6,812	5,380	8,342	10,563	15,203
Percent	6.3%	13.8%	10.9%	16.9%	21.4%	30.8%
Florida						
Population	556,637	1,267,914	838,036	1,102,789	1,350,797	2,277,089
Percent	7.5%	17.1%	11.3%	14.9%	18.3%	30.8%

Table 3. Annual Household Income Distribution, 2016

*Population included is 16 years or older.

Source: U.S. Census Bureau, 2012-2016 American Community Survey 5-Year Estimates

Figure 4 below displays the population of individuals living below the poverty level in Sumter County. The highest concentration is located in the far northeastern portion of the County in the Wildwood area.

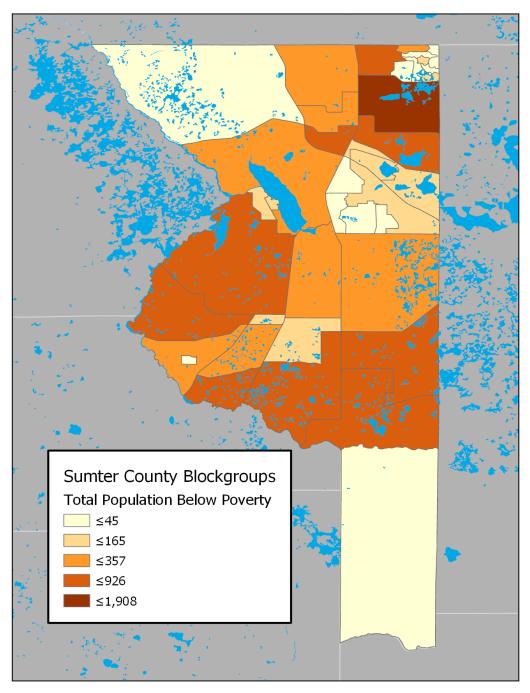


Figure 4. Population Below the Poverty Level

Disability Characteristics

Figure 5 displays the density of residents with a disability residing in each of Sumter County's Census block groups. By far, the highest concentration of residents with a disability are generally located east of U.S. 301 and north of S.R. 44 in the communities of Wildwood and the Villages.

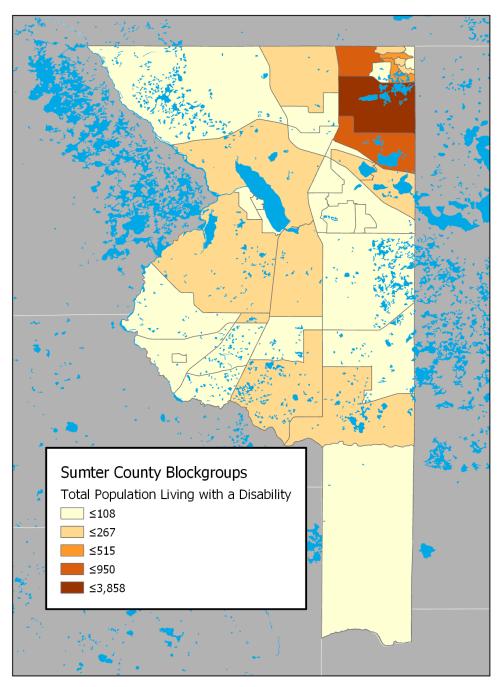


Figure 5. Population with a Disability

Employment Characteristics

At 4.9 percent, the 2018 unemployment rate in Sumter County is 1.5% percent higher than the unemployment rate across the State of Florida (3.4%).

Table 4. Employment Characteristics for Sumter County, April 2018

Area	Percentage of Labor Force Employed	Percentage of Labor Force Unemployed
Sumter County	95.1%	4.9%
Florida	96.6%	3.4%

Source: Local Area Unemployment Statistics Map, Bureau of Labor Statistics,

U.S. Department of Labor, Employment Figures Released April 2018

Largest Employers

Table 5 displays Sumter County's largest employers. The largest, Coleman Federal Prison, employs 1,204 individuals followed by The Villages Regional Medical Center with 1,128 employees.

Employer	Total Employees
Coleman Federal Prison	1,204
Villages Regional Medical Center	1,128
Sumter District Schools	815
Publix	800
T&D Family of Companies	660
Winn Dixie	400
Sumter Correctional Institute	500
The Villages [®] Community	400
Sumter Electric Co-Op	409
Walmart	390

Table 5. Sumter County's Largest Employers

Source: Sumter County Economic Development

Figure 6 below displays the employment characteristics of Sumter County's workforce as it relates to industry sectors. At 20 percent, the trade/transportation/utilities sector is the largest, followed by education and health services (19%) and Government (18%).

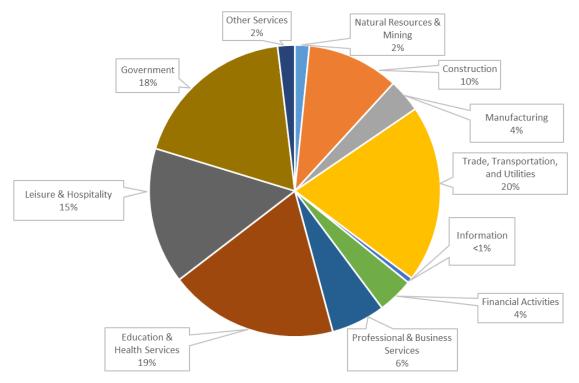
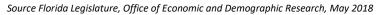


Figure 6. Sumter County Employment by Sector, 2016 Preliminary



As shown in Table 6, average wages in Sumter County fall behind average wages in Florida in most industry sectors, however, wages in the natural resources and mining category and other services are above the State average.

Industry Type	Sumter County	Florida
Natural Resources & Mining	\$34,749	\$31,501
Construction	\$41,468	\$47,342
Manufacturing	\$45,000	\$57,824
Trade, Transportation, & Utilities	\$33,749	\$41,939
Information	\$25,135	\$77,256
Financial Activities	\$53,048	\$69,701
Professional & Business Services	\$54,486	\$56,930
Education & Health Services	\$39,854	\$48,616
Leisure & Hospitality	\$19,250	\$24,399
Government	\$28,383	\$52,022
Other Services	\$46,139	\$33,996

Table 6. Average	e Wages by	Major Industr	y. 2016 Preliminary
------------------	------------	---------------	---------------------

Source: Florida Legislature, Office of Economic and Demographic Research, May 2018

Housing Classification and Patterns

As previously described, Sumter County experienced significant growth between 2012 and 2016 (approximately 16% higher than the statewide average of 5.68%). Much of this population growth can be attributed to The Villages[®], which is comprised of approximately 32 square miles spanning Sumter, Lake and Marion Counties. According the World Population Review, in 2017 The Villages[®] had approximately 125,000 residents and over 60,000 homes.

Table 7 below displays Sumter County single-family home sales information between September 2017 and September 2018, which shows that single-family home sales remained relatively constant for the same period. Other indicators (listings, time to contract/sale, and inventory), however, suggest stronger competition for available units.

As the County tries to attract targeted industries such as manufacturing, distribution, and agriculture, one of the biggest challenges it faces is a lack of housing. Affordable housing (typically multi-unit construction) is needed to draw new businesses as well as to serve existing employees who must often travel from neighboring counties where housing is more plentiful.

A recent market analysis prepared for the County showed great potential for multi-family housing. The study found that 3,000 new housing units are needed to support migration to Sumter County and half of the demand could be met by multi-family housing.

To address this problem, Sumter County recently approved a comprehensive plan amendment allowing 24 housing units per acre. Under the plan amendment, high-density developments are restricted to urban areas where water and sewer services are available. They must have access to a major road and must be within a half mile of a state or federal highway.

The high-density residential land-use designation is intended to create more workforce housing opportunities for service and retail sector employees needed to support a healthy economy. Since multifamily housing has been one of the most profitable real estate sectors since the recession, the comprehensive plan amendment is expected to generate significant interest from developers.

		aRealtors [®] Real Estate [®] in Florida		
Summary Statistics	Summary Statistics September 2018			
Closed Sales	76	77	-1.3%	
Paid in Cash	45	27	66.7%	
Median Sale Price	\$230,000	\$231,000	-0.4%	
Average Sale Price	\$291,419	\$283,917	2.6%	
Dollar Volume	\$22.1 Million	\$21.9 Million	1.3%	
Median Percent of Original List Price Received	96.3%	96.0%	0.3%	
Median Time to Contract	32 Days	54 Days	-40.7%	
Median Time to Sale	83 Days	104 Days	-20.2%	
New Pending Sales	92	77	19.5%	
New Listings	112	108	3.7%	
Pending Inventory	134	140	-4.3%	
Inventory (Active Listings)	298	394	-24.4%	
Months Supply of Inventory	3.1	4.6	-32.6%	

Table 7. Single Family Home Sales 2017 - 2018

Source: Florida Association of Realtors, October 2018

Educational Profile

Sumter County is served by one public college (Lake-Sumter State College) which has a campus located in Sumterville.

Table 8. Sumter County Colleges

Institution	Location
Lake-Sumter State College	Sumterville

Table 9 below displays the educational attainment of Sumter County residents. Sumter County is similar to the State as a whole in all categories. Although small, the biggest difference (2.6%) shows that 12.6

percent of County residents hold a graduate or professional degree as compared to the statewide average of 10 percent.

	Sumter County	Florida
Less than 9 th Grade	2.8	5.2
Some High School, No Diploma	6.7	7.6
High School or Equivalent	30.4	29.2
Some College, No Degree	22.5	20.6
Associate's Degree	7.8	9.6
Bachelor's Degree	17.2	17.8
Graduate or Professional Degree	12.6	10.0
*Population of 25 years or older		

Table 9. Educational Attainment

*Population of 25 years or older Source: U.S. Census Bureau, 2012-2016

American Community Survey 5-Year Estimates

Automobile Ownership and Travel Characteristics

According to the Census Bureau's 5-year estimates, 1,705 households in Sumter County do not own a vehicle while 47,657 percent have one or more vehicles available in the household. This is 3.4 percent higher than the statewide average household vehicle ownership of 93.1 percent as shown in Table 10 below.

Table 10. Vehicle Availability Distribution, 2016

Household Vehicle Availability								
Area None Percent of Total One or More Percent of Tota								
Sumter County	1,705	3.5%	47,657	96.5%				
Florida	511,316	6.9%	6,881,946	93.1%				

Source: U.S. Census Bureau, 2012-2016 American Community Survey 5-Year Estimates

The commute time for Sumter County residents is generally shorter than the commute time for workers across the State, with the one exception. Residents who commute 60 or more minutes per day (7.9%) is slightly higher than the statewide average of 7.5 percent.

Table 11. Travel Time to Work

Area	<10 min	10-19 min	20-29 min	30-44 min	45-59 min	60+ min
Sumter County	14.4%	36.3%	16.6%	17.2%	7.5%	7.9%
Florida	9.3%	27.8%	23.0%	23.9%	8.6%	7.5%

Source: U.S. Census Bureau, 2012-2016 American Community Survey 5-Year Estimates

Travel Mode

Table 12 displays the travel mode utilized by Sumter County commuters. As compared to the State of Florida, fewer residents utilize public transportation for work trips at .5 percent versus 2.1 percent respectively.

Area	Drive Alone	Carpool/Vanpool	Public Transportation	Walk	Other Means	Work at Home
Sumter County						
Population	16,825	1,332	101	191	1,688	1,978
Percent	76.1%	6.0%	0.5%	0.9%	7.6%	8.9%
Florida						
Population	6,874,620	806,897	182,328	127,822	191,437	466,696
Percent	79.5%	9.3%	2.1%	1.5%	2.2%	5.4%

Table 12. Mode of Travel to Work Distribution

Source: U.S. Census Bureau, 2012-2016 American Community Survey 5-Year Estimates

Inter-County Commuter Flows

As shown in Table 13 below, for the period 2009-2013 the highest number of inter-county commute trips occurred between Sumter and Marion Counties. Although there were significant percentage increases and decreases in trips to and from other counties from the previous period analyzed (2006-2010), as compared to the total number of commuters, the changes were relatively small.

Table 13. Inter-County Commuter Flows

	mmuter Flow 2006-2010		Commuter Flow 2009-2013			3 Year % Change
From	То	Total	From	То	Total	// enunge
Sumter County	Sumter County	12,364	Sumter County	Sumter County	12,743	3.0%
Sumter County	Polk County	101	Sumter County	Polk County	127	20.5%
Sumter County	Pasco County	538	Sumter County	Pasco County	275	-95.6%
Sumter County	Hernando	395	Sumter County	Hernando	208	-89.9%
Sumter County	Citrus County	243	Sumter County	Citrus County	256	5.1%
Sumter County	Marion County	1,429	Sumter County	Marion County	976	-46.4%
Sumter County	Lake County	4,273	Sumter County	Lake County	3,880	-10.1%
From	То	Total	From	То	Total	
Sumter County	Sumter County	12,364	Sumter County	Sumter County	67,311	81.6%
Polk County	Sumter County	81	Sumter County	Polk County	3,880	97.9%
Pasco County	Sumter County	593	Sumter County	Pasco County	4,955	88.0%
Hernando	Sumter County	872	Sumter County	Hernando	5,896	85.2%
Citrus County	Sumter County	810	Sumter County	Citrus County	1,576	48.6%
Marion County	Sumter County	4,033	Sumter County	Marion County	951	-324.1%
Lake County	Sumter County	3,780	Sumter County	Lake County	957	-295.0%

Major Trip Generators/Attractors

In addition to Sumter County's popular employment and educational trip generators previously described, popular SCT destinations within Sumter County include:

- Langley Health Services (Sumterville)
- Bushnell Family Practice

Popular out of county destinations for medical trips are:

- Villages Regional Medical Center
- Malcom Randall Veterans Administration Hospital (Gainesville)
- Shands Hospital (Gainesville)
- Leesburg

Historical Tradition

Sumter County was established by the Florida Legislature on January 8, 1853. Named for Revolutionary War hero Gen. Thomas Sumter, the county was originally part of Marion County. The area had been settled for several decades by the time the Legislature chartered it as the states 29th county.

In 1860, the county's first census showed a population of 1,429. Early inhabitants were farmers and citrus growers. In the Secession Convention of 1861, Sumter County Representative David G. Leigh voted to leave the union.

After the state Legislature took a portion of Sumter and Orange counties to form Lake County, an election in 1881 established Sumterville as the new county seat.

By 1886, there were more than 100 orange growers in the County. The freeze of 1894-95 practically destroyed the citrus industry. Many of the farmers converted to cattle ranching. The success of that new industry brought more people to the county, and its population nearly doubled within ten years. The cattle industry became the most important industry rivaled only by the vegetable industry.

Central Beef Industries located in Center Hill, is responsible for approximately 98% of the beef processed in the State of Florida–about 800 head per day. Supplying this growing demand is accomplished in part by the Webster Cattle Market, the largest cattle auction house in the Southeastern US, generating over \$63 million in sales per year.

Although Sumter County has long been extremely rural, in recent years Sumter County has sustained an exceptionally large increase in population almost solely due to the expansion of The Villages[®] retirement complex that has dramatically changed the demographics of the county and has brought in significant income.

Government and Institutional Descriptions

The Board of Sumter County Commissioners is the legislative and governing body of the County. There are five single member District Commissioners, each elected from one of five geographic areas of the County. The Commissioners are elected at large and serve four-year terms.

As shown in Table 14 below, there are five cities in Sumter County and two Census Designated Places (CDPs). The City of Wildwood is the most populated city (5.96% of the County's total population) followed by the City of Bushnell at 2.66 percent. In 2016, the majority of the County's population resided in the Villages[®] (61.15%), Lake Panasoffkee (2.97%) or in the unincorporated areas of the County (25.13%).

Jurisdiction	Population	Percent
City of Bushnell	3,016	2.66%
City of Center Hill	1,051	0.93%
City of Coleman	508	0.45%
City of Webster	862	0.76%
City of Wildwood	6,776	5.96%
Lake Panasoffkee CDP	3,376	2.97%
The Villages CDP	69,457	61.15%
Sumter County	28,543	25.13%
TOTAL	113,589	100.0%

Table 14. Annual Household Income Distribution

*CDP – Census Designated Place Source: U.S. Census Bureau, 2012-2016 American Community Survey 5-Year Estimates

Figure 5 below displays Sumter County's city boundaries, the unincorporated areas of the County, and the County's two Census Designated Places (CDPs).

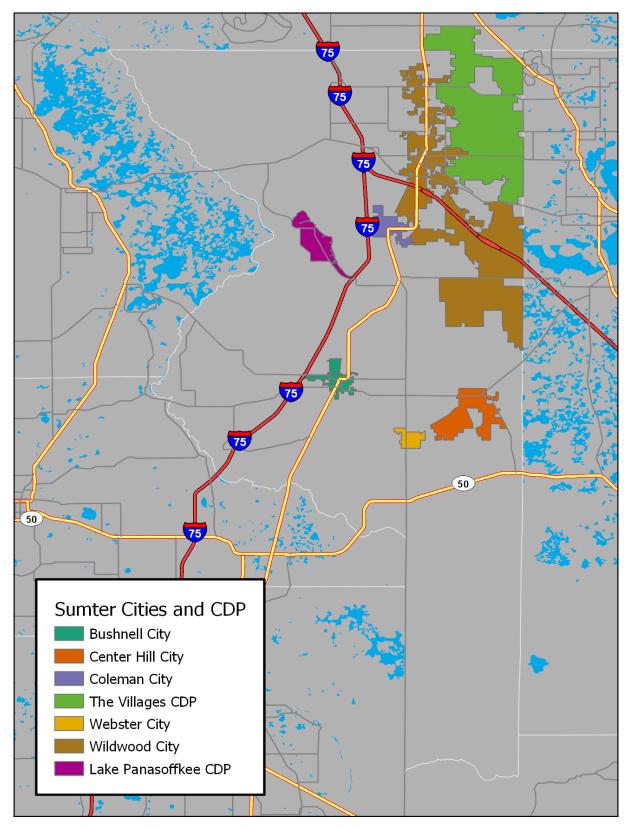


Figure 5. Sumter County Cities and Census Designated Place

Inventory of Available Services

Sumter County Transit offers service Monday, Wednesday, and Friday on two deviated fixed routes as shown in Figures 6 and 7 below. The shuttles- provide transportation along two designated routes but can deviate off the route (up to 3/4 mile) to pick up or drop off. Reservations are required for all deviations. A bus on a shuttle route can be flagged down anywhere on the route just by waving your hand.

Public Transportation

TRANSIT



One-Way Fareo \$ 50 (\$ 25 for serior citizent); \$2.00 to deviate up to % wile off the route (\$ 50 for serior citizent). Reservation required for deviations.

Orange Shuttle

Monday / Wednesday / Friday

Please call 352-568-6683 if you require a deviation.



	Morning	Afternoon
AA Discount Convenience Store	7:45 am	12:00 pm
Web		20.00
Webster Apartments I & II	8:00 am	12:15 pm
Beulah Baptist Church	8:15 am	12:25 pm
Bush	ndi	
Bushnell Health Department	8:22 am	12:35 pm
Bushnell Family Practice / Dollar Gen	eral 8:30 am	12:45 pm
Walmart	8:40 am	12:55 pm
Bushnell Garden Apts	8:55 am	1:00 pm
Bushnell Plaza	9:00 am	1:05 pm
Misty Woods Apts	9:05 am	1:10 pm
Winn Divie	9:15 am	1:15 pm
Sumte	rville	
Langley Health Services	9:35 am	1;40 pm
LSCC / Library	9:43 am	1:45 pm
Bus	hnell	
Winn Divie	10:00 am	2:00 pm
Misty Woods Apts	10:05 am	2:05 pm
Bushnell Plaza	10:10 am	2:10 pm
Bushnell Garden Apts	10:15 am	2:15 pm
Walmart	10:30 am	2:30 pm
Bushnell Family Practice / Dollar Gen	eral 10:40 am	2:40 pm
Web	ster	
Beulah Baptist Church	11:00 am	3:00 pm
Webster Apartments I & II	11:10 am	3:15 pm
Cente	r Hill	
AA Discount Convenience Store	11:20 am	3:30 pm

Figure 6. Orange Shuttle





One-Way Fare: 5.50 (5.25 for senior citizens); 51.00 to deviate up to % mile off the route (5.50 for senior citizens). Reservation required for deviations

Wildwood Circulator Schedule

Monday / Wednesday / Friday

Please call 352-568-6683 if you require a deviation.

Morning Stops						
Parkwood	8:45 AM					
Wildwood Commons	8:55 AM					
Wildwood Terrace Apartments	9:00 AM					
Save-A-Lot	9:05 AM					
Villages Sumter County Service Center	9:10 AM					
Winn Dixie (Pinellas Plaza)	9:15 AM					
Publix (Grand Traverse Plaza)	9:20 AM					
Langley Health Services	9:40 AM					
Lake-Sumter Community College	9:45 AM					
(Orange Shuttle Connection)	2.43 ANT					
Villages Sumter County Service Center	10:10 AM					
Winn Dixie (Pinellas Plaza)	10:15 AM					
Publix (Grand Traverse Plaza)	10:20 AM					
Parkwood	10:25 AM					
Save-A-Lot	10:30 AM					
Wildwood Terrace Apartments	10:35 AM					
Wildwood Commons	10:40 AM					
Moreland Park	10:48 AM					
Walmart	11:00 AM					
Publix (Southern Trace Plaza)	11:10 AM					

Afternoon Stops	
Publix (Southern Trace Plaza)	12:20 PM
Walmart	12:30 PM
Moreland Park	12:42 PM
Wildwood Commons	12:50 PM
Nildwood Terrace Apartments	12:55 PM
Save-A-Lot	1:00 PM
Parkwood	1:05 PM
/illages Sumter County Service Center	1:12 PM
Winn Dixie (Pinellas Plaza)	1:15 PM
Publix (Grand Traverse Plaza)	1:20 PM
Langley Health Services	1:40 PM
ake-Sumter Community College Orange Shuttle Connections)	1:45 PM
Publix (Grand Traverse Plaza)	2:10 PM
Vinn Dixie (Pinellas Plaza)	2:15 PM
Villages Sumter County Service Center	2:20 PM
Save-A-Lot	2:25 PM
Nildwood Terrace Apartments	2:30 PM
Wildwood Commons	2:35 PM
Parkwood	2:45 PM

Figure 7. Wildwood Circulator

In addition to the deviated fixed routes, Sumter County Transit also operates Transportation Disadvantaged (TD) services (as described later in the Service Plan section of this report). Additionally, there are a number of private transportation operators in Sumter County that serve the public (See Appendix A).

CTD Trend Analysis

A trend analysis was completed to compare the performance of Sumter County's paratransit services for FY 2013 through FY 2017. Table 15 shows the performance indicators and measures for each of the five fiscal years. This trend analysis represents a combined set of statistics for all Transportation Disadvantaged (TD) transportation services coordinated through the CTC including TD and paratransit. The source for each of these data sets are the Annual Operating Reports (AOR) released by the Commission for Transportation Disadvantaged. The Annual Operating Reports are based upon locally reported data. Appendix B contains the most recent AOR (2017).

Measure	2013	2014	2015	2016	2017
Total Passenger Trips	93,522	83,015	78,275	78,289	77,747
Total Vehicles	36	39	32	32	32
Total Vehicle Miles	917,137	851,996	609,530	571,187	532,769
Total Revenue Miles	635,777	692,849	504,775	450,538	437,345
Vehicle Miles Per Trip	9.11	9.26	7.79	7.30	6.94
Cost Per Paratransit Trip	\$22.21	\$22.03	\$19.88	\$19.30	\$17.51
Cost Per Total Mile	\$2.44	\$2.38	\$2.55	\$2.65	\$2.55
Accidents Per 100,000 Veh. Miles	1.41	0.52	0.82	0.18	0.19
Vehicle Miles Between Roadcalls	25,250	31,993	46,887	95,198	88,795

Table 15. Sumter County CTC Trend Analysis

Source: Florida Commission for the Transportation Disadvantaged: Annual Performance Reports, 2013 – 2017

Sumter County experienced a downward trend from 2013 to 2017 in total passenger trips, total vehicles, total vehicle miles, and total revenue miles. However, efficiency measures per trip remained relatively stable over the five-year period. Accidents per 100,000 vehicle miles and vehicle miles between road calls improved dramatically over the five-year trend period, especially in 2016 and 2017 when the system recorded only 0.18 and 0.19 accidents per 100,000 vehicle miles respectively. Figures 8 through Figure 16 display Sumter County's five-year trend for each of the performance measures shown in Table 15 above.

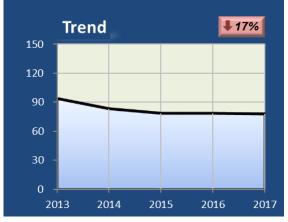


Figure 8. Passenger Trips (000's)



Figure 10. Total Vehicle Miles (000's)

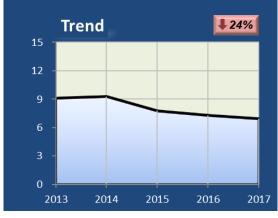


Figure 12. Vehicle Miles per Trip



Figure 9. Total Vehicles



Figure 11. Total Revenue Miles (000's)



Figure 13. Cost per Paratransit Trip



Figure 14. Cost per Total Mile



Figure 15. Accidents per 100,000 Veh. Miles



Figure 16. Vehicle Miles Between Roadcalls

CTC Peer Review Analysis

In this section, demographic characteristics of Sumter County were compared to those of peer Community Transportation Coordinators in Florida. In addition to a comparison of demographic characteristics, the review compared performance measures within the Transportation Disadvantaged program. Sumter County was compared to its CTC peers, which were selected based on its similarity with peers in the following four categories:

- System size (measured in terms of annual TD ridership and number of TD passengers served)
- Operating environment (rural service area designation)
- Organization type (county government or private non-profit)
- Network type (partial brokerage, complete brokerage, or sole source)

The five counties that were selected for the Sumter County CTC peer review include Citrus, Clay, Flagler, Lake, and Putnum Counties. Although these CTCs are not identical to Sumter County, they generally share similar demographic and systemic characteristics, as shown in Table 16. All five CTCs operate in rural service areas.

Characteristics	Sumter	Citrus	Clay	Flagler	Lake	Putnum
Total Trips	77,457	220,434	143,424	110,453	163,516	130,947
No. of TD Passengers Served	1,678	10,533	3,155	8,437	1,713	2,216
Service Area Designation	Rural	Rural	Rural	Rural	Rural	Rural
Organization Type	County	County	Private Non-Profit	County	County	Private Non-Profit
Network Type	Complete Brokerage	Partial Brokerage	Sole Source	Sole Source	Complete Brokerage	Sole Source

Table 16. Peer CTC Characteristics

Source: Florida Commission for the Transportation Disadvantaged: Annual Performance Reports, 2013 – 2017

Peer Comparison: Demographics

Table 17 contains information for each of the five peer counties on total population, potential TD population, population density, median age, percentage of individuals below the poverty level, median household income, and percentage of households with no access to a vehicle. Table 18 shows that Sumter County is above the peer group mean in median age and median household income. Sumter County is below the average in total county population, potential TD population, population density, individuals below the poverty level and percent of households with no vehicle. Overall, Sumter County is older and more affluent as compared to its peers, and has a smaller population.

Measure	Citrus	Lake	Flagler	Clay	Putnum
Total County Population	140,453	317,586	102,917	200,346	74,364
Potential TD Population	105,278	142,145	33,259	69,471	48,000
Population Density (pop/sq. mile)	241.33	338.58	212.2	331.7	89.92
Median Age	55.7	46.7	50.1	39.4	44.5
Individuals Below Poverty Level	17.7%	13.5%	13.2%	10.2%	27.0%
Median Household Income	\$39,054	\$47,141	\$48,898	\$59,179	\$33,003
% of Households with No Access to a Vehicle	5.7%	5.5%	3.9%	3.1%	7.9%

Table 17. Demographic Comparison of Peer CTCs

Sources: U.S. Census Bureau, 2012-2016 American Community Survey 5-year Estimates

Florida Commission for the Transportation Disadvantaged: Annual Performance Reports, 2013 – 2017

Table 18. Demographic Comparison Between Sumter County and Peer CTCs (2017)

Measure	Sumter	Peer Average	% Difference
Total County Population	113,589	167,133	-32%
Potential TD Population	28,656	79,631	-64%
Population Density (pop/sq. mile)	207.66	242.7	-14%
Median Age	66.0	47.3	40%
Individuals Below Poverty Level	9.9%	16.3%	-39%
Median Household Income	\$52,594	\$45,455	16%
% of Households with No Access to a Vehicle	3.5%	5.2%	-33%

Sources: U.S. Census Bureau, 2012-2016 American Community Survey 5-year Estimates, Florida Commission for the Transportation Disadvantaged: Annual Performance Reports, 2013 – 2017

Peer Comparison: Performance Measures

Performance measures for FY 2017 were calculated for each of Sumter County's peer CTCs as shown in Table 19. Table 20 shows that Sumter County is substantially below the peer mean for almost all of the measures. The only measures in which Sumter County was above the peer mean was cost per paratransit trip at 7 percent greater (\$17.51 versus \$16.31) and cost per total mile (\$2.55 versus \$2.49). Sumter County had the lowest accidents per 100,000 miles rate of any of its peers, just 0.19 per 100,000 miles (79 percent fewer than the peer average of 0.89).

Measure	Citrus	Lake	Flagler	Clay	Putnum
Total Passenger Trips	220,434	163,516	110,453	143,424	130,947
Total Vehicles	71	70	40	45	32
Total Vehicle Miles	739,927	1,525,982	709,122	1,184,198	801,609
Total Revenue Miles	419,838	1,213,065	636,795	987,234	641,287
Vehicle Miles Per Trip	3.36	19.70	6.42	8.26	6.12
Cost Per Paratransit Trip	\$9.13	\$21.98	\$13.74	\$17.87	\$18.85
Cost Per Total Mile	\$2.72	\$2.36	\$2.14	\$2.16	\$3.08
Accidents Per 100,000 Veh. Miles	1.49	2.03	0.28	0.42	0.25
Vehicle Miles Between Road Calls	33,633	169,555	177,281	148,025	31,300

Table 19. Performance Measures for Peer CTCs (2017)

Source: Florida Commission for the Transportation Disadvantaged: Annual Performance Reports, 2013 – 2017

Measure	Sumter	Peer Average	% Difference
Total Passenger Trips	77,747	153,755	-50%
Total Vehicles	32	52	-38%
Total Vehicle Miles	532,769	992,168	-46%
Total Revenue Miles	437,345	779,644	-44%
Vehicle Miles Per Trip	6.94	9.23	-48%
Cost Per Paratransit Trip	\$17.51	\$16.31	7%
Cost Per Total Mile	\$2.55	\$2.49	2%
Accidents Per 100,000 Veh. Miles	0.19	0.89	-79%
Vehicle Miles Between Road Calls	88,795	111,959	-21%

Table 20. Performance Comparison Between Sumter County and Peer CTCs (2017)

Source: Florida Commission for the Transportation Disadvantaged: Annual Performance Reports, 2013 – 2017

Figures 17 through 25 show a graphical comparison of Sumter County with its peer counties and the peer mean. These comparisons provide helpful insight into how well Sumter County appears to be performing statistically. However, since many factors affect performance, they should not be used as the sole measures to make inferences about the quality of the Sumter County system.

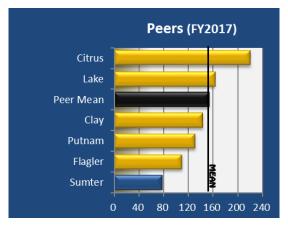


Figure 18. Passenger Trips (000's)

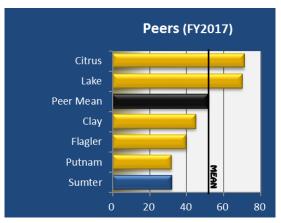


Figure 17. Total Vehicles

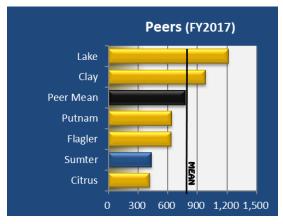


Figure 20. Total Revenue Miles (000's)

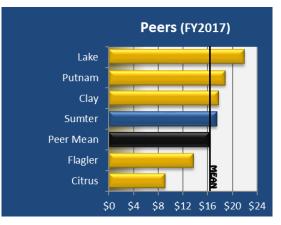


Figure 22. Cost per Paratransit Trip

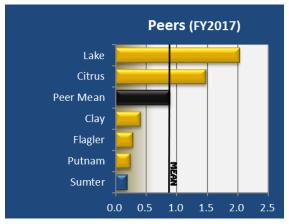


Figure 24. Accidents per 100,000 Veh Miles

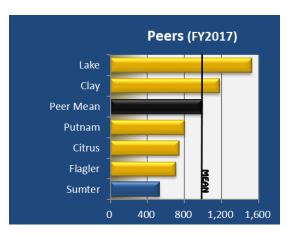


Figure 19. Total Vehicle Miles (000's)

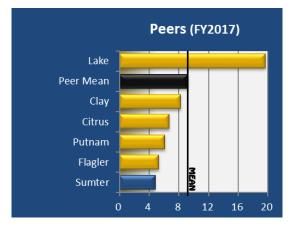


Figure 21. Vehicle Miles per Trip

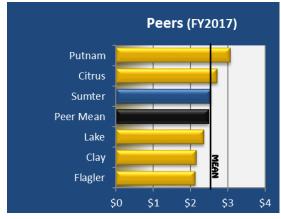


Figure 23. Cost per Total Mile

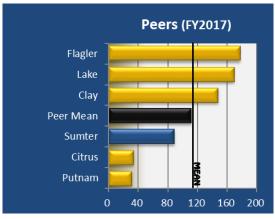


Figure 25. Vehicle Miles Between Road Calls

Needs Assessment

According to the Bureau of Economic and Business Research, the population of Sumter County will increase by approximately 32 percent between 2018 and 2026 from an estimated population of 122,398 to a projected population of 161,032. As compared to the average of other Florida counties, Sumter County also has approximately 34 percent more residents ages 65 years and older (with an associated increase in disability rates due to age). With the population increases and the demographic characteristics of the current population, the potential annual demand for transportation disadvantaged services is estimated to increase from 1,344,069 in 2018 to 1,541,141 in 2026, as described in the TD Population Forecasting methodology below.

Forecasts of the Transportation Disadvantaged Population

Forecasts of the TD population are required by the CTD for major TDSP updates. The CTD recommends a tool developed for the CTD in 2015 that utilizes data from a variety of the most currently available sources to predict demand into the future. Data from the U.S. Census Bureau's American Community Survey (ACS) and the Survey of Income and Program Participation (SIPP), The Bureau of Economic and Business Research County Population Projections, and the National Household Travel Survey and fixed route bus coverage are examples of the data utilized. These sources are helpful in capturing economic trends, population growth, and the changing demographic composition of the population such as aging baby boomers and the associated increases in disabilities.

It is important to note the tool only quantifies potential TD demand in the geography analyzed and trends in potential utilization over time. Other factors such as the quality of available transportation services or other unique community characteristics may impact actual service utilization. Persons with disabilities or seniors who strive to maintain their independence by accessing public transportation may find it is preferable or necessary to rely on family or friends for their transportation needs if the publicly available services are of poor quality. Senior citizens who qualify for TD services based on their age may be able to afford other transportation alternatives such as taxis or ride hailing services such as Uber or Lyft.

Following is a summary of several of the key factors and data analysis steps used to arrive at the TD demand estimates for Sumter County.

Utilizing 2012-2016 U.S Census American Community Survey information (the most current data available) the population estimates for the TD population is shown below in Table 21. As defined by the CTD, the Category I TD population consists of all disabled, elderly, low income and children who are high risk or at risk.

County Pop. By Age	Total Pop by Age	% of Total Pop	Population Below Poverty Level by Age	% of Total Pop Below Poverty Level by Age	Total Population with a Disability by Age	% of Total Pop with a Disability by Age	Total Pop with Disability and Below Poverty Level by Age	% Total Pop with a Disability and Below Poverty Level by Age
< 5 Years of Age	2,026	1.8%	1,191	1.0%	0	0.0%	0	0.00%
5-17	6,194	5.4%	1,361	1.2%	715	0.6%	0	0.00%
18-34	9,384	8.2%	1,387	1.2%	1,092	1.0%	310	0.27%
35-64	27,209	23.8%	3,655	3.2%	3,546	3.1%	894	0.78%
Total Non Elderly	44,813	39.2%	7,594	6.6%	5,353	4.7%	1,204	1.05%
65-74	42,976	37.6%	1,742	1.5%	6,915	6.1%	352	0.31%
75+	26,496	23.2%	3,101	2.7%	10,903	9.5%	1,571	1.37%
Total Elderly	69,472	60.8%	4,843	4.2%	17,818	15.6%	1,923	1.68%
Total	114,285	100%	12,437	10.9%	23,171	20.3%	3,127	2.74%

Table 21. TD Population Estimates

To ensure individuals who fall into two or more categories (e.g. low income and disabled) are not counted twice, the overlapping population must be eliminated as shown in as shown in Figure 26 below.

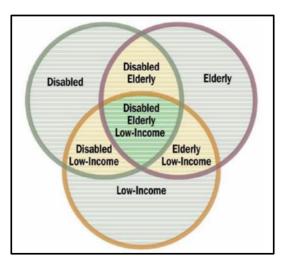


Figure 26. Category 1 TD Populations

Ideally, comparisons of disability estimates should be made using the same survey information, geographic parameters and disability definitions. Because the severity of an individual's disability is not clearly captured in the ACS data, particularly as it relates to the need for specialized transportation, the

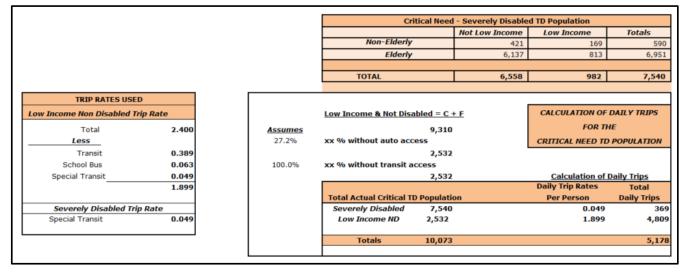
2010 U.S Census Bureau's SIPP is used for the next step in the demand estimates. The rates for those who report a severe disability, or those who have a "critical need" for transportation based on their disability status, are applied to the disability rates reported in the ACS as shown below.

County Pop. By Age	Total Population with a Disability by Age	% with a Severe Disability by Age	Total Population with a Severe Disability by Age	% of Total Pop with Severe Disability by Age	% of Severe Disability Below Poverty Level	Total Severe Disability Below Poverty Level
< 5 Years of Age	0	4.20%	-			
5-17	715	4.20%	30	0.48%		
18-34	1,092	6.30%	69	0.73%		
35-64	3,546	13.84%	491	1.80%		
Total Non Elderly	5,353		590	1.32%	28.60%	169
65-74	6,915	27.12%	1,875	4.36%		
75+	10,903	46.55%	5,075	19.16%		
Total Elderly	17,818		6,951	10.01%	11.70%	813
Total	23,171		7,540	6.60%		982

Table 22. Critical Need Population

Data from the Federal Highway Administration sponsored National Households Survey (NHTS) is used for the next step of the demand methodology. The NHTS collects in-depth information at the individual and household levels about travel patterns including, but not limited to, trip purpose, mode, vehicle availability and travel time. After applying the NHTS trip rates to the TD population in Sumter County, there is an estimated potential demand of 5,178 trips per day for the critical need population as shown in Table 23.





By using population forecasts prepared by the Bureau of Economic and Business Research and applying the changes to the TD population and trip rate estimates previously described, Table 24 displays the future potential demand for critical need transportation in Sumter County through 2026.

Table 24. Critical Need Trip Demand

Critical Need TD Population Forecast	2016	2017	2018	2019	2020	2021	2022	2023	2024	2025	2026
Total Critical TD Population											
Disabled	7,540	7,803	8,076	8,357	8,649	8,951	9,263	9,586	9,920	10,266	10,625
Low Income Not Disabled No Auto/Transit	2,532	2,621	2,712	2,807	2,905	3,006	3,111	3,219	3,332	3,448	3,568
Total Critical Need TD Population	10,073	10,424	10,788	11,164	11,553	11,956	12,374	12,805	13,252	13,714	14,193
Daily Trips - Critical Need TD Population											
Severely Disabled	369	382	396	410	424	439	454	470	486	503	521
Low Income - Not Disabled - No Access	4,809	4,977	5,150	5,330	5,516	5,708	5,907	6,113	6,327	6,547	6,776
Total Daily Trips Critical Need TD Population	5,178	5,266	5,355	5,445	5,537	5,635	5,735	5,837	5,940	6,045	6,140
Annual Trips	1,299,766	1,321,732	1,344,069	1,366,784	1,389,883	1,414,483	1,439,520	1,464,999	1,490,930	1,517,319	1,541,141

Goals, Objectives, Strategies

The mission of Sumter County Transit is to ensure all citizens of the County professional, efficient and cost effective transportation services. Sumter County Transit will provide safe, clean, comfortable and economical transportation and be alert to citizen needs and to prepare for those needs in a timely manner. To support its mission, the following goals, objectives and strategies were developed for the TDSP Major Update.

GOAL 1 Provide an efficient, effective, and fully coordinated transportation system to meet the mobility needs of the transportation disadvantaged in Sumter County.

Objective 1.1 Provide the needed vehicle capacity to meet the demand for transportation disadvantaged services.			
Strategies	Responsible Agency	Date	
<u>1.1.1.</u> Annually develop and update transit capital acquisition/replacement plan, Transit Capital Plan (TCP).	СТС	Annual	
<u>1.1.2.</u> Annually monitor demand versus available vehicle capacity as part of performance monitoring.	СТС	Annual	
Objective 1.2 Ensure the paratransit system continue to remain responsive to the needs of the transportation disadvantaged population and the community.			
Strategies	Responsible Agency	Date	
<u>1.2.1.</u> Maintain adequate, experienced and trained staff needed to operate, maintain and administer all coordinated system functions.	СТС	Ongoing	
<u>1.2.2.</u> Provide connectivity throughout the County with a focus on major attractors and other transportation options or modes.	СТС	Ongoing	
<u>1.2.3.</u> Annually review agency and TD trips to determine major system attractors and the availability of multi-modal options within those areas.	СТС/МРО	Annual	

Objective 1.3 Maximize coordination with public and private agencies and other transportation				
operators serving Sumter County and neighboring counties.	operators serving Sumter County and neighboring counties.			
Strategies	Responsible Agency	Date		
<u>1.3.1.</u> Pursue all available funding opportunities at the				
federal, state and local levels, and from private sources.	CTC/MPO	Annual		
Annually track and report potential new funding sources as	CTC/MPO Annual			
part of the TDSP update.				
<u>1.3.2.</u> Maximize existing coordination contracts and execute	стс	Ongoing		
new ones where feasible, needed and cost effective		Chigoling		
<u>1.3.3.</u> Bring all social service organizations that provide				
transportation into the coordinated system through	СТС	Ongoing		
purchase of service contracts, coordination contracts and/or				
joint use agreements.				
<u>1.3.4.</u> Ensure cooperation between all social service transit	СТС/МРО О	Ongoing		
providers, private sector providers, and the CTC.		engenig		
<u>1.3.5</u> . Pursue coordination with transportation providers	CTC/MPO	Ongoing		
in other counties (e.g. Marion, Lake, and Hernando).				
Objective 1.4 Identify and address actual or preceived barriers regarding coordination of				
transportation services in Sumter County.	1			
Strategies	Responsible Agency	Date		
<u>1.4.1.</u> Research and discuss potential barriers to	CTC/MPO	Ongoing		
coordination with social service transit providers and others.		engenig		
Objective 1.5 Evaluate and educate transportation disadvan	taged customers whe	o are capable		
of using the existing fixed route services.	1			
Strategies	Responsible Agency	Date		
<u>1.5.1.</u> Provide guidance to TD patrons at local special events.	СТС	Ongoing		
<u>1.5.2.</u> Provide mobility management/travel training for				
transportation disadvantaged customers that want to make	CTC/Operator	Ongoing		
use of other transportation services within the region.				

Goal 2 Provide for the most cost-effective pro	vision of transp	ortation
disadvantaged services.		
Objective 2.1 Maximize the multi-loading of vehicle trips to	reduce the cost per	trip to
maximize efficiency.		
Strategies	Responsible Agency	Date
2.1.1 Identify multi-loading opportunities such as group trips	СТС	Quarterly
to major attractors.	CIC	Quarterly
2.1.2. Track and monitor all trips quarterly using		
transportation scheduling software. Map and publish		
major origin and destination maps to encourage	CTC/MPO	Quarterly
coordination with the other providers and/or		
transportation options.		
2.1.3 Monitor and report number of passenger trips per hour	CTC/Operator	Quarterly

Objective 2.2 Reduce the duplication of transportation disac	lvantaged services pr	rovided within
the County.		
Strategies	Responsible Agency	Date
<u>2.2.1.</u> Encourage contractors to use Intelligent Transportatio (ITS), Global Positioning Systems (GPS), Mobile Data		
Terminals (MDTs), Computer Aided Dispatch (CAD), and Automatic Vehicle Location (AVL) to all new buses to assist	CTC/Operator Annua	Annual
with coordination of services and reduce duplications for a more coordinated process.		
Objective 2.3 Determine the most cost effective types of pu	blic/private transpor	tation services
to meet the projected demand within specified service area	s.	
Strategies	Responsible Agency	Date
<u>2.3.1.</u> Conduct quarterly brainstorming sessions with the MPO, County, and municipal staff to identify cost saving initiatives.	СТС/МРО	Quarterly
<u>2.3.2.</u> Encourage Section 5310 grant recipients to participate in the coordination of transportation disadvantaged services and maximize the use of their vehicles.	СТС	Annual
2.3.3. Annually review trip rates to ensure progam sustainability.	СТС	Annual
2.3.4. Ensure all paratransit clients are subject to recertification every three years.	СТС	Ongoing
Objective 2.4 Improve cost-effectiveness through a reduction	on in energy demand	as feasible.
Strategies	Responsible Agency	Date
2.4.1. Continue to evaluate the purchase of alternative fuel vehicles as needed.	СТС	Annual

Goal 3 For all transportation services that are operated, ensure a high level of service is provided, maintained, and improved as necessary.

Objective 3.1 Maintain on-time performance of at least 96 percent.			
Strategies	Responsible Agency	Date	
<u>3.1.1.</u> Maintain a minimum number of drivers to prevent negative consequences when drivers are absent. Have relief drivers available.	CTC/Operator	Ongoing	
<u>3.1.2.</u> Ensure that scheduling is done in a manner that allows the most efficient use of all vehicles.	CTC/Operator	Ongoing	

Objective 3.2 Ensure all performance criteria are maintained	d.	
Strategies	Responsible Agency	Date
3.2.1. Continue to monitor and report performance		
indicators on a monthly basis. These include: on-time		Ongoing
performance, unduplicated passengers, cost per passenger	CTC/MPO	Ongoing
trip and cost per vehicle mile. Include annual report in TDSP.		
<u>3.2.2.</u> Continue to conduct weekly staff/customer service		
meetings to fully review complaints. Report findings to	CTC/MPO	Ongoing
affected parties and take corrective action as necessary.		
Objective 3.4 Maximize customer comfort.		
Strategies	Responsible Agency	Date
3.4.1. Randomly select a preset number of riders		
bi-monthly to conduct a post-trip rider phone survey	CTC/MPO	Ongoing
and/or online survey tool.		
3.4.2. Utilize "mystery riders" and cameras to ensure	стс	Ongoing
accountability of staff to riders.		Ongoing
3.4.3. Maintain the quality of vehicles by replacing older	CTC.	Annual
high mileage vehicles.	СТС	Annuur
Objective 3.5 Increase avenues for customers to access infor	rmation on the coord	inated
transportation system.		
Strategies	Responsible Agency	Date
<u>3.5.1.</u> Distribute schedules and system information in public		
places throughout the County for residents and visitors	CTC/Operator/MPO	Ongoing
(e.g. shopping centers, chamber of commerce, clubs and	CTC/Operator/MFO	Ongoing
community associations, etc.)		
3.5.2. Develop an on-going public involvement process		
through surveys, discussion groups, interviews, public	СТС/МРО	Annual
workshops, marketing efforts and other promotional	CIC/WIFO	Annuur
activities.		
<u>3.5.3.</u> Pursue marketing opportunities through community		
associations and organizations, (e.g newsletters, radio,	CTC/Operator/MPO	Ongoing
television, print media, internet and social marketing).		
3.5.4. Encourage marketing assistance from the TDCB and		
the CTD and obtain resources to expand marketing	CTC/MPO	Ongoing
efforts.		
3.5.5. Ensure that all websites and other electronic media		
	CTC/MPO	Annual
are compliant with Section 508 of the Rehabilitation Act as		Annuui

<u>3.5.6.</u> Update the Rider's Guide annually to reflect changes	CTC/Operator	Annual
in policies and procedures.	. ,	
<u>3.5.7.</u> Conduct informational and travel training workshops		
and training to organizations that serve persons with	CTC/Operator/MPO	Ongoing
disabilities.		
3.5.8. Distribute information to human service agencies in	СТС	Ongoing
accessible formats.		Ongoing
<u>3.5.9.</u> Promote new and existing services in Sumter County		
through participation in community events such as FDOT's	CTC/MPO	Ongoing
annual Mobility Week campaign.		
3.5.10. Expand marketing and implementation of the Sumte	CTC/MDO/Dathink	Annual
County vanpool program.	CTC/MPO/Rethink	Annual
3.5.11. Promote and assist with ReThink for commuter		
assistance programs to target major employers and	CTC/MPO/Rethink	Ongoing
commuter options.		
Objective 3.6 Investigate and pursue all available funding o	pportunities at the fe	ederal, state and
local levels, and from private sources for programs or projec	ts that serve the trar	sportation
disadvantaged.		
Strategies	Responsible Agency	Date
3.6.1. Coordinate with the Lake~Sumter MPO in the		
utilization of its transit planning funds to support/improve	СТС	Ongoing
transit planning in Lake County.		
<u>3.6.2.</u> Work with local agencies and funding partners to	CTC	Oranairan
ensure sufficient funding is available to provice agency trips.	СТС	Ongoing
<u>3.6.3.</u> Educate the general public and local decision makers		
on the importance of public transportation and the need for	CTC/MPO	Ongoing
local financial support.		

Goal 4 Encourage land use patterns that support and promote transit patronage through the clustering of mixed uses and other transit-oriented designs in medium and large scale planneddevelopments.

designs in mediani and large scale plannedaeveropments.			
Objective 4.1 Improve local knowledge of the benefits of transit supportive areas and land uses.			
Strategies	Responsible Agency	Date	
<u>4.1.1.</u> Encourage the expansion of the development review process to include the consideration of impacts on the multi-modal transportation system and infrastructure.	CTC/MPO	Ongoing	
<u>4.1.2.</u> Promote model land use regulations that encourage transit patronage through transit supportive areas and Transit Oriented Development (TOD).	СТС/МРО	Ongoing	
<u>4.1.3.</u> Coordinate with both state and local governments to ensure transit supportive facility and infrastructure design (e.g staging areas) and amenities particularly at health care facilities.	СТС/МРО	Ongoing	
<u>4.1.4.</u> Modify services to address the mobility needs of affordable/workforce housing development as appropriate.	СТС	Ongoing	

Objective 4.2 Improve public transportation connections to a	other modes of trans	portation.
Strategies	Responsible Agency	Date
<u>4.2.1.</u> Improve transit infrastructure along existing and	СТС/МРО	Ongoing
future public transportation corridors. <u>4.2.2.</u> Ensure connectivity of infrastructure to current and	СТС/МРО	Ongoing
<i>future public transportation.</i> Objective 4.3 Provide opportunities for ADA and TD passeng corridors.	ers to safely access n	nulti-modal
Strategies	Responsible Agency	Date
<u>4.3.1.</u> Maximize effective migration of individuals to public transportation through the use of functional assessments, travel training and other efforts to make routes accessible to more people.	СТС	Ongoing
4.3.2. Continue to utilize a 100% accessible fleet.	СТС	Ongoing
<u>4.3.3.</u> Review and update inventory of potential bus stops and shelters including ADA accessibility improvements along shuttle routes.	СТС	Annual
<u>4.3.4.</u> Ensure all new bus stops and shelter are accessible to persons with disabilities and meet ADA Accessibility Guidelines (ADAAG) compliance requirements.	СТС	Ongoing

Goal 5 Ensure the safety of the passengers, drivers, the general public and property in the delivery of all transportation services.

property in the derivery of an transportation services.			
Objective 5.1 Promote and educate the general public about the importance of transit safety.			
Strategies	Responsible Agency	Date	
<u>5.1.1.</u> Establish a culture of safety with Bus Operators that permeates throughout the organization.	стс	Ongoing	
<u>5.1.2.</u> Maintain a transit accident and incident database to effectively evaluate all events in order to establish corrective actions.	СТС/МРО	Ongoing	
<u>5.1.3.</u> Regularly inspect operator and coordination contract vehicles, monitor drivers and adhere to the drug and alcohol program.	СТС	Annual	
<u>5.1.4.</u> Monitor and track safety related comments and complaints and seek ways to minimize.	CTC/Operator	Ongoing	
<u>5.1.5.</u> Maintain and analyze accident records to determine future actions deemed necessary to improve the overall safety record.	CTC/Operator/MPO	Ongoing	
<u>5.1.6.</u> Ensure that services are provided in a safe and secure manner in accordance with CTD and FDOT standards and recommendations.	CTC/Operator	Ongoing	
<u>5.1.7.</u> Complete and maintain Community Transportation of America (CTAA) Transit Safety Accredidation.	CTC/Operator	Ongoing	
<u>5.1.8</u> Identify and pursue additional opportunities for staff and contractor safety and security training (e.g. Certified Safety and Security Officer (CSSO) certificates.	CTC/Operator	Ongoing	

Implementation Schedule

Beyond the strategies identified in the previous section that will be conducted by SCT staff and its partners, SCT's plans are focused on maintaining its current system. Based on anticipated funding levels in FY 2019 through FY 2023 (Section 5310, 5311, TD, general fund etc.), these grant programs will be used to fund operating and capital replacement needs for existing service levels.

The CTC will continue to evaluate and pursue potential new funding sources such as formula funding through the State Block Grant Program or discretionary programs to fund emerging expansion priorities appropriate to the relevant grant programs.

Service Plan

Operations

Types, Hours and Days of Service

The following types, hours and days of service provided or arranged by Sumter County Transit are available through Sumter County's coordinated transportation system:

• Mid-Florida Community Services Senior Programs

Weekdays (excluding holidays) door to door trips to Wildwood and Sumterville congregate meal sites provided by SCT (ambulatory and wheelchair)

• Florida Department of Children and Family Services - Day Training Program Weekday

Weekdays (excluding holidays) trips to SCARC Inc.'s Evaluation, Training and Employment Center in Bushnell, weekday (excluding holidays) trips for lawn maintenance crews to and from jobs, weekday (excluding holidays) community inclusion training trips and field trips provided by coordination contractor, SCARC, Inc., and SCT as back-up (ambulatory and wheelchair)

• Florida Commission for the Transportation Disadvantaged - Non-Sponsored Trips

Weekdays (excluding holidays), 5 days/week door to door reservation and demand response trips for transportation disadvantaged individuals to various destinations in and out of the county provided by SCT and contracted transportation operators (ambulatory, wheelchair and stretcher)

• Florida Department of Transportation/Board of Sumter County Commissioners - General Public Trips

Weekdays (excluding holidays), 5 days/week door to door reservation and demand trips for the general public to various destinations in and out of the county provided by SCT and contracted transportation operators (ambulatory, wheelchair and stretcher)

• Various

7:45 a.m. to 4:00 p.m. Monday-Wednesday-Friday service routes with deviations maps accessed on reservation (advance notification) or demand response (flexible stops along route) basis, operated by SCT (ambulatory and wheelchair)

To provide a consistent, cost effective and efficient operation, SCT has adopted the following service policies:

- a) SCT will regulate expenditures to ensure a consistent level of service for all months of the year.
- b) Trips will be funded in the following prioritized order:
 - 1. Medical
 - 2. Employment
 - 3. Education and training
 - 4. Nutritional
 - 5. Life-sustaining/other
- c) SCT restricts out-of-county trips to appointments between 9:00 a.m. and 2:00 p.m. and incounty trips to appointments between 8:30 a.m. and 3:00 p.m., noncontiguous counties 8:00 a.m. and 11:00 a.m.
- d) In-county trips are encouraged when the required service is available. The local in-county medical facilities include but are not limited to: Langley Health Services, Bushnell Family Practice and the Villages/Lady Lake areas including the Villages Regional Medical Center. Langley Health Services is the primary Medicaid provider in Sumter County. Citizens are encouraged to schedule their medical appointments in Sumter County. When this is not the case, SCT encourages multipassenger loads to the prioritized destinations out-of-county in the designated service area.

Historically, these prioritized out-of-county destinations are the ones most often requested and they generally offer a wide range of services. Therefore, unless approved otherwise by the sponsoring/purchasing agency or within the limits set out below, out-of-county trips will be to the following prioritized destinations when equivalent service can be obtained: Leesburg area, Summerfield/Mulberry Grove Ave., and Gainesville. SCT may require a rider to justify why he/she should be transported to destinations not in the prioritized order or to a non-prioritized destination.

- e) Wheelchair ramps at trip pickup locations must meet American with Disabilities Act specifications (no more than 1 inch per 1-foot slope) in order for transportation services to be provided.
- f) SCT's overall policy as a coordinator and transportation provider is to group trips to the maximum extent possible and to accommodate trip requests with the least expensive service available which meets the rider's needs.

Eligibility for program and sponsored general trips is determined by or through the agencies that purchase or provide those trips. Eligibility for non-sponsored trips subsidized by Transportation Disadvantaged Trust Fund is determined by SCT. Individuals who meet the definition of "transportation disadvantaged" in Chapter 427, F.S., and Rule 41-2, F.A.C., are considered to be eligible for those trips.

Eligibility Requirements for Transportation Disadvantaged Trust Fund (TDTF) Funded Trips are as follows:

- a) Customer has a physical or mental disability, as specified in the Americans with Disabilities Act (ADA); or
- b) Sumter County residents under age 19 and over the age of 55; or
- c) Individuals and households with income status of less than 200% of the Federal poverty level as indicated in the chart below; or
- d) No other funding agency is responsible for a passenger's transportation; or
- e) The customers are unable to provide their own transportation.

2018 Health and Human Services Poverty Guidelines (200%)		
Persons	Poverty	
Family/Household	Guideline	
1	\$24,820	
2	\$32,920	
3	\$41,560	
4	\$50,200	
5	\$58 <i>,</i> 840	
6	\$67,480	
7	\$76,120	
8	\$84,760	

Table 25. 2018 Poverty Guidelines

Accessing Services

Requesting Services During Office Hours

Riders are encouraged to make arrangements for reservation and demand response transportation services 3 days in advance of needed trip by calling SCT's office in Wildwood at (352) 568-6683 between 8:00 A.M. and 1:00 P.M. weekdays, excluding holidays. Holidays include: New Year's Day, Memorial Day (observed), Independence Day, Labor Day, Thanksgiving Day, and Christmas Day. SCT has a toll-free number (1- 866-568-6606) for doctors calling from outside the local calling area during its office hours. Individuals who use TDDs can reach SCT through the Florida Relay Service (1- 800-955-8771).

Requesting Services after Hours and on Holidays

Calls to SCT's office between 5:00 P.M. and 8:00 A.M. and on holidays are received by voice mail. If the call is for emergency transportation, the caller is instructed to hang-up and dial 911. If the call is for non-emergency transportation to be provided at a time prior to SCT's next business day, the caller is

instructed to contact the on-call provider, which is preauthorized to provide transportation to and from Leesburg Regional Medical Center and Villages Regional Medical Center emergency rooms.

If the call is for transportation to be provided on SCT's next business day, the caller is instructed to contact the SCT office during reservation hours: 8:00 A.M. and 1:00 P.M.

Requests for transportation for customers residing in a contiguous county, who have been released from hospitals located in Sumter County, will be the responsibility of the county in which the customer resides.

Advance Notification

Reservation trips require at least a three-day notice. Demand response trips do not have a prior notice requirement, but will be provided only if they can be added to the previously arranged schedule for the day. The deviated fixed routes are available to riders who flag down the van/bus without any advance notification. If a deviation off the service route is needed, a prior day's notice is required. Agencies and riders are encouraged to request all door-to-door trips three days in advance to maximize SCT's ability to group trips.

Pick-up Times, Trip Cancellations and No-Shows

• Pick-up times

To maximize multi-loading when traveling to appointments, riders must be ready for pickup as follows:

- To destinations within the county at least one and one-half (1&1/2) hours prior to their appointment time.
- To destinations in counties contiguous to Sumter County at least two (2) hours prior to their appointment time.
- To destinations in counties not contiguous to Sumter County at least three (3) hours prior to their appointment time.
- Cancellations

Riders can cancel scheduled trips by calling (352) 568-6683. Riders will be issued a cancellation confirmation number negating a "no show" penalty. SCT requests notification of cancellations as early as possible but allows riders to cancel trips without penalty up to the earliest applicable pickup time specified above.

No Shows

Scheduled trips that are not canceled prior to the earliest applicable pickup time specified above are treated as "no shows." "No shows" result when riders are not at their arranged pickup locations, or are not ready to board the vehicle at their earliest applicable pickup time.

When a "no-show" occurs, the driver leaves a copy of SCT's "no show" policy at the pickup location. Three "no shows" within a 90-day period are grounds for up to a one-month suspension of service. SCT will provide written notice to a rider and the purchasing agency, if

applicable, when suspending a rider's service. A suspension may be waived if there are extenuating circumstances or the rider demonstrates the problems causing the "no shows" have been resolved. It is the goal of the CTC to achieve less than two (2) percent no-shows by passenger education and imposing a fee of \$2.00 for each no-show. A "no show" fee of \$2.00 will be assessed for each "no show". The fee will be added to the passenger's next fare collection for their next trip, and/or will be billed to them for collection purposes.

SCT On-Time Performance

On-time performance is defined as delivering the rider to the location of his/her appointment prior to the time of such appointment. SCT's performance standard is to be on time for at least 96% of its rider appointments. To accomplish this, it is imperative that the rider complies with the pick-up time policy specified above.

Transportation Operators and Coordination Contractors

Transportation Operator Contracts

A CTC may contract with a public, private for-profit, private not for profit entity, or a volunteer to provide trips within a coordinated transportation system when the CTC is unable to provide the trips or when the trips can be provided by the contract entity more cost-effectively and efficiently than by the CTC.

Contracts may be with a particular operator(s) selected through a Request for Proposal (RFP) process or with all qualified operators identified through a Request for Qualifications (RFQ) process with trips assigned on a rotation or other basis. If needed, SCT will secure the services of additional transportation operator(s) through: (1) negotiation or by contract, if possible, if the services are needed on very short notice, or (2) use of competitive selection process as recommended by the Sumter County Transportation Disadvantaged Coordinating Board (TDCB). Newspaper advertisements and Demand Star will be used to notify operators of potential contracting opportunities. The TDCB reviews and recommends approval or disapproval of transportation operator contracts.

SCT, in cooperation with the TDCB, reviews transportation operator contracts annually to determine whether their continuation is the most cost effective and efficient utilization possible.

SCTs current operator, Ride Right, LLC. was selected through a RFP process. Ride Right operates the door-to-door and deviated fixed routes providing ambulatory, wheelchair and stretcher services for the Transportation Disadvantaged and other members of the general public.

Ride Right, LLC. Contact: Mark Nelson, Operations Manager Address: 1525 Industrial Drive, Wildwood, FL 34785 Phone: 352-568-6683

Coordination Contracts

Coordination contracts are appropriate for agencies/ organizations that receive Transportation Disadvantaged funds (e.g., Section 5310 grants for vehicle purchases) and are able to demonstrate it is more cost-effective and efficient from a total system perspective for them to provide some or all of their own transportation services. In negotiating each coordination contract, SCT considers whether the contract will promote effective utilization of vehicles in the county's coordinated transportation system, comparative costs, the particular needs of the organization involved, and the intangible benefits of having the organization serve as a transportation provider.

All coordination contracts are submitted to the TDCB for approval. In addition, SCT, in cooperation with the TDCB, reviews coordination contracts annually to determine whether continuation is the most cost-effective and efficient utilization possible.

SCT may secure additional coordination contracts in the future, but it currently has a coordination contract with the following organization:

SCARC, Inc. Contact: Marsha Woodard Perkins, Executive Director Address: 213 West McCollum Avenue, Bushnell, Florida 33513 Phone: (352) 793-5156 Clients: Agency for Person with Disabilities providing ambulatory and wheelchair services Service: Medical, employment and life-sustaining door to door Hours: 8:00 a.m. to 5:00 p.m. weekdays

Public Transit Utilization

The public transit system is Sumter County consists of the two deviated fixed routes (Orange Shuttle and Wildwood Circulator) as previously described.

Fixed route ridership trends seen across the country and within the State of Florida show declining ridership of approximately 11 percent and 21 percent respectively between 2014 and 2017. In urbanized areas with populations under 200,000, the declines were higher. As shown in Table 26, Sumter County Transit's deviated fixed route has decreased over the last five years from 9,510 in FY 2013 to 3,481 in FY 2017.

Table 26.	Deviated	Fixed Route	Ridership

Deviated Fixed Route			
FY	Ridership		
FY 13	9,510		
FY 14	7,560		
FY 15	4,287		
FY 16	3,357		
FY 17	3,481		

School Bus Utilization

There is no agreement between SCT and the Sumter County School Board for the provision of transportation services within the coordinated system.

Vehicle Inventory

There are a total of 32 vehicles operating in the Sumter County coordinated system. SCT currently operates 22 vehicles and the Coordination Contractors (SARC) operate ten.

The SCT vehicle inventory is included in Appendix C.

In prior TDSPs, a vehicle replacement schedule was included based on the useful life as measured in years. A 2017 FDOT policy change now stipulates that vehicles are eligible for replacement based on <u>both</u> the useful life in years <u>and</u> the useful life in miles unless there is a compelling reason to replace the vehicle earlier due to excessive maintenance costs or other special circumstances. It is possible that some vehicles will need to remain in service slightly longer than in prior years and defining replacement needs and eligibility will be somewhat more complex. As SCT plans for its future replacement needs, future mileage projections, anticipated vehicle delivery dates and funding availability will need to be carefully estimated to determine when vehicles will be eligible for replacement based on the revised replacement policy.

System Safety Program Plan Certification

A copy of Sumter County's System Safety Program Approval is included in Appendix D.

Inter-County Services

SCT will continue its efforts to coordinate transportation services between Sumter and Lake Counties with the Lake~Sumter Metropolitan Planning Organization. SCT will continue its efforts to identify opportunities for coordinating transportation services on a regional basis and pursue those opportunities as appropriate.

Emergency Preparedness and Response

SCT is the primary agency responsible for transportation in Sumter County's Emergency Support Function Plan. The Sumter County Emergency Support Function Plan provides for the coordination of transportation support to state and local government entities, voluntary organizations and federal agencies requiring transportation capacity to perform disaster assistance missions following a catastrophic hurricane, significant natural disaster or other event. SCT's primary responsibilities in the event of an emergency include:

- 1. Implement emergency related functions to include prioritization and allocation and /or tasking of all public sector transportation capacity;
- 2. Coordinate the provisions of transportation capacity in support of disaster relief and recovery efforts;

- Act as team leader and point of contact for the Transportation Emergency Support Function (ESF 1) at the Emergency Operations Center (EOC);
- 4. Direct ESF resources and personnel in support of assigned missions;
- 5. Set up fuel supply priority for securing operation supplies during events; and
- 6. Provide transportation as needed for special needs people and their crated pets.

Education Efforts and Marketing

Community awareness of Sumter County's coordinated transportation system and ridership are promoted through various education and marketing efforts. These efforts include:

- 1. Producing literature (e.g., flyers and posters) and distributing widely in doctors' offices, county public health clinics, nursing homes and assisted living facilities, and at sites such as stores and post offices frequented by the public;
- Meeting with representatives from agencies and organizations which provide transportation services for county residents or work with individuals likely to need assistance with transportation;
- 3. Making presentations before civic, social and other groups;
- 4. Involving the local media (public service announcements, news releases and stories, and advertisements as funding permits);
- 5. Having an information booth at the annual Sumter County Fair and Government Day;
- 6. Requesting listings in the information pages of the local telephone book; and
- 7. Painting or marking SCT's vans distinctively to attract attention.

Acceptable Alternatives

There have been no alternatives approved for use in Sumter County under Chapter 427.016(1)(a), F.S., and Rule 41-2.015(2-3) F.A.C.

Service Standards

Service standards have been jointly developed by the TDCB, The Lake Sumter MPO and the CTC and are consistent with those of the Commission. The standards are integral to the development and implementation of a quality transportation program.

Drug and Alcohol

Rule 41-2.006 (4)(a) Drug and alcohol testing for safety-sensitive job positions within the coordinated system regarding pre-employment, randomization, post-accident, and reasonable suspicion as required by the Federal Highway Administration and the Federal Transit Administration.

CTC Standard: The CTC and contracted operators shall maintain a drug and alcohol testing program for safety-sensitive employees meeting the requirements of the Federal Transit Administration regulations: 49 CFR Part 655, "Prevention of Alcohol Misuse and Prohibited Drug Use in Transit Operations," and 49 CFR Part 40, "Procedures for Transportation Workplace Drug and Alcohol Testing Programs."

Transport of Escorts and Dependent Children

Rule 41-2.006 (4)(b) An escort of a passenger and dependent children are to be transported as locally negotiated and identified in the local Service Plan.

CTC Standard: Passengers, who because of age or disability require an escort to ensure their well-being, or the well-being of others, shall be charged the regular fare for their trips but shall be allowed an escort at no additional charge. Dependent children, defined here as children under fifteen (15) years of age, shall be charged the regular fare for their trips and shall be accompanied by an escort, individually or as a family group, at no additional charge.

Child Restraint Devices

Rule 41-2.006 (4)(c) Use of child restraint devices shall be determined locally as to their responsibility and cost of such device in the local Service Plan

CTC Standard: Child restraint devices are not required on SCT's Public bus service, however, if used it is the responsibility of the parent to secure the devices.

Passenger Property

Rule 41-2.006 (4) (d) Passenger property that can be carried by the passenger and/or driver in one trip and can be safely stowed on the vehicle shall be allowed to be transported with the passenger at no additional charge. Additional requirements may be negotiated for carrying and loading rider property beyond this amount. Passenger property does not include wheelchairs, child seats, stretchers, secured oxygen, personal assistive devices, or intravenous devices.

CTC Standard: Passenger property that can be carried by the passenger and/or driver (maximum of thirty (30) pounds) and can be safely stowed on a vehicle shall be allowed at no additional charge. The amount of passenger property allowed is subject to the following conditions due to limited space: (a) no more than five (5) plastic grocery bags or three (3) paper grocery bags per passenger, and (b) no more than one (1) laundry bag per passenger (plastic bag or enclosed in plastic bag).

Vehicle Transfer Points

Rule 41-2.006 (4)(e) Provide Shelter, security, and safety of passengers at vehicle transfer points.

CTC Standard: All vehicle transfer points will provide adequate shelter from inclement weather. Transfer points will be in open, safe and secure area as provided to the general public.

Local Toll Free Number and TD Helpline

Rule 41-2.006 (4)(f) Local toll free phone number for complaints or grievances shall be posted inside the vehicle. The TD Helpline phone number (1-800-983-2435) shall also be posted inside the vehicle. The local complaint process shall be outline as a section in the local Transportation Disadvantaged Service Plan including, advising the dissatisfied person about the Commission's Ombudsman Program as a step within

the process as approved by the Local Coordinating Board. All rider information/materials (brochures, user's guides, etc.) will include the TD Helpline phone number.

CTC Standard: All vehicles of the CTC will have the local phone number for complaints or grievances as well as the TD Helpline number clearly posted inside all vehicle. All vehicles will have the TDD and the Florida Department of Transportation District 5 phone lines listed. These phone numbers will also be included in the brochures and customer information packets provided by the CTC. Local Number 352-689-4447, TDD Toll Free Number 1-800-955-8771, FDOT Toll Free Number 1-877-385-7526.

Out-of-Service-Area Trips

Rule 41-2.006 (4)(g) Out-of-service area trips shall be provided when determined locally and approved by the TDCB, except in instances where local ordinances prohibit such trips.

CTC Standard: Out-of-service-area trips include all trips outside of Sumter County and are limited to the CTC's general service area, with medical trips having priority. Out-of-service-area trips are available on a 24-hour/7-day basis subject to trip priorities, advance notification requirements/prior scheduling and any purchasing agency restrictions.

Vehicle Cleanliness

Rule 41-2.006 (4)(h) The interior of all vehicles shall be free from dirt, grime, oil, trash, torn upholstery, damaged or broken seats, protruding metal or other objects or materials which could soil items placed in the vehicle or provide discomfort for the passenger.

CTC Standard: The interiors of CTC vehicles shall be cleaned as needed as transportation services are being provided and after each day's service to ensure they remain free of dirt, grime, oil or trash and free of damage such as torn upholstery or hazards such as broken seats that might cause discomfort or injury to a passenger. In addition, the exteriors of CTC vehicles shall be cleaned at least weekly or as needed.

Billing Requirements

Rule 41-2.006 (4)(i) Billing requirements of the CTC to subcontractors shall be determined locally by the TDCB and provided in the local Service Plan. All bills shall be paid within seven (7) calendar days to subcontractors, after receipt of said payment by the CTC, except in instances where the CTC is a non-governmental entity.

CTC Standard: Billed amounts owed to subcontractors for services rendered shall be paid by the CTC within seven (7) calendar days of the CTC's receipt of payment from the purchasing agency.

Passenger/Trip Data Base

Rule 41-2.006 (4)(j) Passenger/trip data must be maintained by or accessible to the CTC on each rider being transported within the coordinated system.

CTC Standard: The CTC shall maintain a computer data record on each passenger it provides or arranges transportation services for within the coordinated system including, at a minimum, the following information: name, address, phone number (if available), funding source eligibility, any special requirements and trip history. The computer data records shall be backed up with scanned records held for a period of five (5) years. In addition, the CTC shall maintain access to subcontractor data on passengers through contract requirements.

Adequate Seating

Rule 41-2.006 (4)(k) Adequate seating for paratransit services shall be provided to each rider and escort, child, or personal care attendant, and no more passengers than the registered passenger seating capacity shall be scheduled or transported in a vehicle at any time. For transit services provided by transit vehicles, adequate seating or standing space will be provided to each rider and escort, child, or personal care attendant, and no more passengers than the registered passenger seating or standing capacity shall be scheduled or transported in a vehicle at any time.

CTC Standard: Adequate seating will be provided for each passenger and no more passengers than the registered passenger seating capacity shall be scheduled or transported in a CTC or subcontractor vehicle at any time.

Driver Identification

Rule 41-2.006 (4)(I) Drivers for paratransit services, including coordination contractors, shall be required to announce and identify themselves by name and company in a manner that is conducive to communications with the specific passenger, upon pickup of each rider, group of riders, or representative, guardian, or associate of the rider, except in situations where the driver regularly transports the rider on a recurring basis. Each driver must have photo identification that is in view of the passenger. Name patches, inscriptions or badges that affix to driver clothing are acceptable. For transit services, the driver photo identification shall be in a conspicuous location in the vehicle.

CTC Standard: All drivers shall wear a photo identification badge at all times and identify themselves by name and agency in a manner conducive to effective communication, except in situations where the driver regularly transports the rider on a recurring basis.

Passenger Assistance

Rule 41-2.006 (4)(m) The paratransit driver shall provide the passenger with boarding assistance, if necessary or requested, to the seating portion of the vehicle. The boarding assistance shall include opening the vehicle door, fastening the seat belt or utilization of wheelchair securement devices, storage of mobility assistive devices, and closing the vehicle Page 58 Sumter County Transportation Disadvantaged Service Plan door. In the door-through-door paratransit service category, the driver shall be required to open and close doors to buildings, except in situations in which assistance in opening/closing building doors would not be safe for passengers remaining on the vehicle. Assisted access must be in a dignified manner. Drivers may not assist a wheelchair up or down more than onestep, unless it can be performed safely as determined by the passenger, guardian, and driver. **CTC Standard:** All drivers of the CTC shall provide passengers with boarding assistance, if necessary or requested, to the seating portion of the vehicle. That assistance shall include opening the vehicle door, fastening safety belts or wheelchair securement devices, storage of mobility assistive devices, and closing the vehicle door. If necessary and the safety of other passengers will not be endangered, drivers shall open building doors for passengers. Assisted access must be in a dignified manner. Drivers may not assist passengers in wheelchairs up or down more than one step unless that assistance can be performed safely as determined by the passenger, guardian (if applicable) and driver.

Smoking, Eating and Drinking on Vehicles

Rule 41-2.006 (4)(n) Smoking is prohibited in any vehicle. Requirements for drinking and eating on board the vehicle will be addressed in the local Service Plan.

CTC Standard: Smoking is prohibited on all vehicles used within the coordinated system. Eating and drinking on CTC vehicles are not permitted but exceptions are made for passengers who need to eat or drink during their trips for medical reasons.

Passenger No-Shows

Rule 41-2.006 (4)(o) The CTC and TDCB shall jointly develop a policy on passenger no-shows. Assessing fines to passengers for no-shows is acceptable but such policy and process shall be identified in the local Service Plan.

CTC Standard: Passenger no-shows include the following: (1) scheduled trips that are not canceled prior to the earliest applicable pickup time, and (2) passengers who are not at their arranged pickup locations at their scheduled pickup times or are not ready to board the vehicle at their earliest applicable pickup times.

When a no-show occurs, the driver shall leave a copy of the CTC's no-show policy at the pickup location. Three (3) no-shows within a three (3)-month period shall be grounds for up to a one (1)-month suspension of service. The CTC shall provide written notice to the passenger and the purchasing agency, if applicable, prior to suspending a passenger's service. A suspension may be waived if there are extenuating circumstances or the passenger demonstrates the problems causing the no-shows have been resolved.

It is the goal of the CTC to achieve less than two (2) percent No Shows by passenger education and imposing a fee of \$2 for No Shows.

Two-Way Communication Rule

41-2.006 (4)(p) All vehicles ordered or put into service after adoption of this section of the rule, and providing service within the coordinated system, shall be equipped with two-way communications in good working order and be audible to the driver at all times to the base.

CTC Standard: All CTC and subcontractor vehicles used to provide transportation services within the coordinated system shall be equipped with working two-way communication devices that provide audible communications between the driver and base at all times.

Vehicle Air Conditioning/Heating

Rule 41-2.006 (4)(q) All vehicles ordered or put into service after adoption of this section of the rule, and providing service within the coordinated system, shall have working air conditioners and heaters. Vehicles that do not have a working air conditioner or heater will be scheduled for repair or replacement as soon as possible.

CTC Standard: All CTC and subcontractor vehicles used to provide transportation services within the coordinated system shall have working air conditioners and heaters. If an air conditioner or heater fails, the vehicle will be scheduled for repair or replacement as soon as possible.

First Aid

Rule 41-2.006 (4)(r) First Aid policy shall be determined locally and provided in the local Service Plan.

CTC Standard: All CTC and contracted employees are required to qualify in First Aid within three (3) months of employment and remain qualified in First Aid thereafter. Contractors are not to provide nor administer oxygen as part of its contract. In the event a passenger requires the administration of oxygen during any transport, oxygen shall be provided and administered by the passenger. In the event the operator provides oxygen for such passengers, it will be done at the sole expense and liability of the operator and the operator shall indemnify and hold harmless Sumter County from and against any liability that may arise from providing oxygen services to passengers.

CPR Rule

Rule 41-2.006 (4)(s) Cardiopulmonary Resuscitation policy shall be determined locally and provided in the local Service Plan.

CTC Standard: All CTC and contracted employees are required to qualify in CPR within (3) months of employment and remain qualified in CPR thereafter.

Driver Criminal Background Screening

Rule 41-2.006 (4)(t) Driver criminal background screening should be determined locally, dependent upon purchasing agencies' requirements, and addressed in the local Service Plan.

CTC Standard: The CTC and contracted operators shall perform a criminal history background check, through the Florida Department of Law Enforcement, and E-Verify on all of its employees and require its subcontractors to do the same for their drivers.

Public Transit Ridership

Rule 41-2.006 (4)(u) In areas where fixed route transportation is available, the CTC should jointly establish with the TDCB a percentage of total trips that will be placed on the fixed route system.

CTC Standard: The CTC does not currently offer a fixed route service.

Pick-up Window

Rule 41-2.006 (4)(v) The CTC should establish and address the passenger pick-up windows in the local TDSP. This policy should also be communicated to contracted operators, drivers, purchasing agencies and passengers.

CTC Standard: The pickup windows for passengers traveling to appointments shall be as follows: To destinations within the county -- one and one-half (1 & 1/2) hours prior to their appointment time. To destinations in counties contiguous to Sumter County -- two (2) hours prior to their appointment time. To destinations in counties not contiguous to Sumter County -- three (3) hours prior to their appointment time.

On-Time Performance

Rule 41-2.006 (4)(w) The CTC and LCB should jointly establish a percentage of trips that will be on-time. This performance measure should be communicated to contracted operators, drivers, purchasing agencies, and passengers. This measure should also be included as a part of the CTC's evaluation of its contracted operators and the LCB's evaluation of the CTC.

CTC Standard: The on-time performance standard for the CTC is delivery of passengers to locations of their appointments prior to their appointment times at least ninety-six (96) percent of the time.

Advance Reservation Requirements

Rule 41-2.006 (4)(x) The CTC should establish a minimum 24-hour advance notification time to obtain services. This policy should be addressed in the local Service Plan and communicated to contracted operators, purchasing agencies, and passengers.

CTC Standard: Reservation trips shall require at least 24 hours advance notification, however, a three-day advance reservation is recommended. Also, demand response (same day) trips shall not have a prior notice requirement but shall be provided only if they can be added to the previously arranged schedule for the day.

Accidents

Rule 41-2.006 (4)(y) The CTC and the TDCB should jointly establish and address a performance measure to evaluate the safety of the coordinated system, in the local Service Plan. This measure should be used in the CTC's evaluation of the contracted operators and the TDCB's evaluation of the CTC.

CTC Standard: Accidents should not exceed 1.4 accidents per 100,000 vehicle miles.

Reliability of Vehicles/Road Calls

Rule 41-2.006 (4)(z) The CTC and TDCB should jointly establish and address a performance measure to evaluate the reliability of the vehicles utilized in the coordinated system, in the local Service Plan. This measure should be used in the CTC's evaluation of the contracted operators and the TDCB's evaluation of the CTC.

CTC Standard: Road calls should not exceed 4 per 100,000 vehicle miles.

Call Hold Time

Rule 41-2.006 (4)(aa) This performance measure can be used to address the accessibility of the service. The CTC and TDCB should jointly determine if a standard for call hold time is needed within the coordinated system. If determined necessary, the standard should be jointly established by the CTC and TDCB. The standard should be included as a part of the TDCB's evaluation of the CTC.

CTC Standard: Call hold time should not exceed 2 minutes.

Quality of Service

Rule 41-2.006 (4)(bb) The Community Transportation Coordinator and the LCB should jointly establish and address in the local service plan a performance measure to evaluate the quality of service provided within the coordinated system. The measure should be used in the Community Transportation Coordinator's evaluation of the contracted operators, and the LCB's evaluation of the Community Transportation Coordinator.

CTC Standard:

- 1. A drug and alcohol policy has been developed in accordance with the Federal Transit Administration (FTA) requirements and is available upon request.
- FDOT vehicle ID number (if applicable) is displayed on every vehicle. Telephone numbers for complaints/compliments is listed in every vehicle, which is 689-4447. The CTD Ombudsman number 1-800-983-2435 and TDD services available through Florida Relay Services provided by the Commission for the transportation Disadvantaged at 1-800-955-8771.
- 3. System or service complaints are addressed by the CTC and can be received by telephone or mail. A process for assisting individual or agencies that do not agree with the complaint resolution can utilize the established Grievance process.
- 4. Vehicle interiors shall be free of dirt, grime, oil, trash, torn upholstery, damage or broken seats, protruding metal, and/or other objects/materials, which could soil items, placed in the vehicle or provide discomfort to the passenger. Interior of the vehicles shall be cleaned daily and exterior weekly.
- 5. All vehicles in the Coordinated System are equipped with operating air and heating, as well as two-way communication systems.
- 6. All drivers in the Coordinated System are required to:

- a) Be certified in First Aid;
- b) Be certified in CPR;
- c) Wear Identification Badge at all times during passenger transport;
- d) Successfully complete an FDLE criminal background check prior to hire;
- e) Successfully complete a 3 year DMV driver background check prior to hire;
- f) Successfully complete an FDOT drug and alcohol exam prior to hire;
- g) Successfully complete an FDOT physical evaluation exam prior to hire and the every 2 years; and
- h) On time performance standard of all trips to the scheduled arrival time of 96%.

Service Effectiveness

TDSP Requirement: Service Effectiveness standards should be jointly established by the CTC and the TDCB. These standards should give the TDCB information on how effectively the CTC is operating and can include: trips/vehicle mile, trips/vehicle hour, and trips/capita. The data for establishing these standards can be found in the CTC's Annual Operating Report.

CTC Standard: The 2016-2017 values for the following service effectiveness measures: Passenger trips/driver hour for the coordinated system 2.39, Cost per trip \$18.92; Average trip/paratransit passenger 19.94.

Contract Monitoring

TDSP Requirement: The CTC should have a written contract monitoring process in place to evaluate its coordination contractors and transportation operators.

CTC Standard: The CTC shall have a written contract monitoring process to evaluate its coordination contractors and transportation operators.

Complaints

TDSP Requirement: The CTC and TDCB should jointly establish a standard for complaints.

CTC Standard: Complaints should not exceed one percent of total passenger trips. Complaints include those received from passengers and others (CTC service complaint log) and those identified through regular passenger surveys conducted by the CTC. Page 63 Sumter County Transportation Disadvantaged Service Plan Notes: The TDSP requirements were taken from the Commission for the Transportation Disadvantaged Commission Standards Training Manual (Adopted June 1996, and updated as appropriate) and Rule 41-2, Florida Administrative Code.

Local Complaint and Grievance Procedure Process

The CTC and TDCB are responsible for developing and implementing service complaint and grievance procedures. Service complaints are handled by the CTC. If the complaint cannot be resolved by the CTC, the complaint will become a grievance. A grievance is defined as an unresolved service complaint regarding the operation or administration of services. The TDCB has established policy and procedures

to deal with grievances. It is the intent of the CTC to encourage the resolution of service complaints before it escalates to a grievance.

Service complaints can be defined as customer incidents or concerns normally involving some operational aspect of daily service. These include, but are not limited to:

- Late pickup and drop off
- No show by transportation operator
- No show by client
- Client behavior
- Driver behavior
- Passenger discomfort
- Service denial

Service complaints are telephoned or mailed in a letter to the CTC. Each vehicle has a poster, prominently displayed, which advertises the appropriate phone number for patrons to call with concerns. Once a complaint is received, a complaint/response form is filled out by the CTC with an appropriate cover letter. The completed complaint form with cover letter is given to the applicable transportation provider. A copy is retained by the CTC for follow up.

The transportation provider will immediately investigate the complaint to determine the appropriate response. The provider is responsible for responding, in writing to the CTC, to the complainant within 72 hours from receipt of notification. The provider must ensure the response clearly addresses the complaint. Complaints, which are found to be invalid or baseless, must still be responded to.

Following receipt of the response, the CTC will review and complete the applicable portion of the complaint/response form. If a service complaint evolves into an unresolved complaint (grievance), the complainant should be requested to demonstrate their concern in writing as clearly as possible. Grievances are then heard by the TDCB.

CTC Monitoring Procedures for Coordination Contractors

The CTC monitors its coordination contractors and subcontractors for compliance with contract requirements. The CTC requires operators and coordination contractors to enter into the Commission for Transportation Disadvantaged's (CTD) Standard Coordination Contract. The CTD Standards and Performance Requirements serve as the written monitoring process for the contract.

The same criteria used to negotiate coordination contracts are used to make annual determinations of whether their continuation is the most cost-effective and efficient utilization possible.

Planning Agency Evaluation Process

The Commission for the Transportation Disadvantaged began biennial evaluations of planning agencies in July 1998. The Commission's Quality Assurance and Program Evaluation team conducts the evaluations. In Sumter County the Designated Official Planning Agency is the Lake~Sumter Metropolitan

Planning Organization (MPO). The MPO board appoints the TDCB members. While the TDCB does not review the performance of the planning agency, their input, suggestions, and requests are transmitted directly to the MPO for discussion and action.

Cost/Revenue Allocation and Rate Structure Justification

For the purposes of cost reimbursement, there are three types of funding. They are as follows:

- a) "Sponsored". Rates for sponsored trips are paid by agencies/organizations, typically pursuant to purchase of service contracts or agreements between the agencies/organizations and SCT.
 Sponsored trips can be for the purpose of allowing individuals to participate in specific programs (program trips) or for other purposes (medical care, general trips). Sponsored trips may be either reservation or demand response service.
- b) "Non-sponsored Transportation Disadvantaged". Rates for trips provided to transportationdisadvantaged riders that are not sponsored by an agency/organization are normally 90% subsidized by grants from the Transportation Disadvantaged Trust Fund. Transportation disadvantaged riders pay approximately 10 percent (10%) of the rate as a fare for nonsponsored trips. Non-sponsored trips typically fall into the reservation or demand response service category.
- c) "General Public". Rates for all other trips are 50% subsidized by Section 5311 operating grants from the Federal Transit Administration and the Board of Sumter County Commissioners. General public riders pay approximately 10% of the rate as a fare for trips. General public trips typically fall into the reservation, demand response service, or deviated fixed route categories.

Rate/Fare Structure

The Florida Commission for the Transportation Disadvantaged has established a Rate Calculation Model to be used as the standard in developing rates for transportation services arranged or provided by Community Transportation Coordinators. The CTD's Rate Calculation Model is updated annually by SCT to reflect changes in revenues and expenditures related to providing transportation services. The model was used by SCT to determine the latest rates provided. See Appendix E for the FY 2018-2019 Rate Model Calculations.

Based on the results of the Rate Calculation Model, the following rates and fares are established for the purposes of agency cost reimbursement, purchase of services and general public ridership for trips provided by SCT:

a) Reservation/Demand Response Service:

Sponsored Riders - The charge to the sponsoring agency/organization will be \$23.61 for ambulatory passengers and \$40.48 for wheelchair passengers.

- b) Non-sponsored Transportation Disadvantaged Riders The charge to the FCTD will be \$23.61 for ambulatory passengers and \$40.48 for wheelchair passengers.
- c) General public Charge to riders (farebox) is a portion of the fully allocated trip cost.

- d) Escorts The charge to sponsoring agency for escorts will be \$23.61.
- e) Service Routes The fares for riders who board or disembark from the deviated fixed routes will be \$0.50 if no deviation or \$1.00 with deviation.
- f) SCARC, Inc. Per trip rates are set by the Agency for Persons with Disabilities Program Office by level and type of trip.

<u>Cost Standards</u>

SCT established a management information system to fully report allocated costs on a per one-way passenger trip, per system vehicle mile, and per driver hour basis for each mode or type of service provided.

Fully allocated costs are based on the cost accounting categories described in The Florida Commission for the Transportation Disadvantaged Rate Calculation Model.

Fares will be based on the fully allocated cost and the latest operational statistics available. Calculations and operational data used in determining fares will be in a format suitable for review by funding sources.

Plan Fund Disbursement Rate Mechanism

SCT will monitor its trip activity and expenditures to ensure that its level of service for non-sponsored and public trips is consistent throughout the year. This will be done by controlling the number and types of trips provided each day. Riders whose medical trips cannot be provided on the day requested will be given first priority for the following day.

Because non-sponsored and public transportation funds are limited, SCT's policy is to give priority to medical trips for in and out-of-county travel. During the service plan year, SCT may need to install additional mechanisms for controlling the rate at which these funds are used. If warranted by the level of expressed demand, SCT, in cooperation with the Sumter County Transportation Disadvantaged Coordinating Board, will consider establishing one or more additional mechanisms (e.g., adjustments to advance notice requirements and hours/days of service).

Eligibility Criteria

Riders meeting the definition of transportation disadvantaged in Chapter 427, Part I, F.S., and Rule 41-2, F.A.C. and expressing a need for fare assistance are considered eligible for non-sponsored trips in conformance with subsection A.

Public Awareness of Non-Sponsored Funds

SCT informs the public of the availability of non-sponsored funds primarily through its literature, advertisements and information booths set up at the annual Sumter County Fair and Villages Government Day events. When available funds exceed the expressed demand, SCT may advertise in a newspaper of general circulation in Sumter County, provide public services announcements and make presentations to civic, social and other groups.

Utilization Standards

SCT will annually determine the total amount of funded public transportation provided for Sumter County residents, and the amount of such transportation within the coordinated system, and determine the coordinated systems percentage of the total. When available, the coordinated system will utilize public transit and school buses to the maximum extent feasible.

Quality Assurance

Community Transportation Coordinator Evaluation Process

The evaluation of the Sumter County Community Transportation Coordinator (CTC) is conducted annually by the Transportation Disadvantaged Coordinating Board (TDCB) with the guidance of the Lake~Sumter MPO planning staff. The purpose of the annual review is to evaluate the CTC's performance. The evaluation ensures quality of service is being obtained and that it is being provided in the most cost effective, efficient, unduplicated manner.

The evaluation also ensures that all requirements are met in providing provision of any services by operators or coordination contractors in the coordinated system. The evaluation is conducted utilizing the Commission for the Transportation Disadvantaged CTC Evaluation Workbook. The workbook outlines a formal process for evaluation the CTC (and its operators). Several of the CTC Evaluation Workbook worksheets are used in order to fully evaluate the CTC.

At a minimum, the TDCB reviews the following areas:

- Chapter 427, Rules 41-2 and 14-90, CTD Standards and Local Standards
- Following up on the Status Report from the prior year and any calls from the Ombudsman Program
- Monitoring of contractors
- Surveying riders/beneficiaries, purchasers of service

The coordinators are also evaluated against the established standards for service that ensure quality transportation for the transportation disadvantaged community.

The CTC Evaluation sub-committee performs the evaluation and presents the CTC evaluation report in its entirety at the 4th quarterly meeting and provides a list of recommendations at this time. If there are any deficiencies noted the board will recommend a timeline for corrective action. A follow up report addressing how the CTC is addressing the recommendations is presented at the next quarterly meeting.

Appendices

Appendix A: Private Provider Inventory

Private Transporat	ion Providers Serving Sum	ter County
Pronto Limo Bushnell	Bushnell	(352)-427-2942
Yellow Cab	Ocala	(352) 877-3528
Bushnell Taxi	Bushnell	(352) 325-7900
Max's Taxi	Ocala	(352) 454-4861
Mid-State Limo and Taxi	Wildwood	(352) 748-2222
Ronny's Ride	Leesburg	(352) 360-1333
A-1 Taxi	Fruitland Park/Lady Lake	(352) 753-1415
A-1 Taxi	Wildwood	(352) 399-7796
Angies Taxi	Leesburg	(352) 396-7649
Mid-State Limo and Taxi	Bushnell	(352) 748-2222
A-1 Taxi	Lady Lake	(352) 753-1415
Lucky's Taxi	Lady Lake	(352) 617-2008
Mark's Car Service	Leesburg	(352) 396-7337
Sandy's Taxi	Lake Panasofkee	(352) 568-0402
Villages Airport Van	Lady Lake	(352) 241-2000
KJ's Taxi	Lady Lake	(352) 753-5000
A-1 Taxi	Leesburg	(352) 728-8294
Village Airport Express	Leesburg	(352) 323-1630

Appendix B: Annual Operating Report (2017)

County:	Sumter		De	emographics	Number	Flark	dia Commission for th	e .
CTC:	Board of Sumter (County Commission	ners					
Contact:	Jackey Jackson		То	tal County Population	123,996		A	
	319 E Anderson A Bushnell, FL 335: 352-689-4400	12.2	Po	tential TD Population	28,656	Tre	ansportation	
Email:		umtercountyfi.gov	UC	OPHC	1,678		advantage	
Trips By	Type of Service	2015	2016	2017	Vehicle Data	2015	2016	2017
Fixed Rout	e (FR)	0	0	0	Vehicle Miles	609,530	571,187	532,769
Deviated F	R	4,287	3,537	3,481	Revenue Miles	504,775	450,583	437,345
Ambulatory	1	68,964	69,934	69,516	Roadcalls	13	6	6
Non-Ambul	atory	5,023	4,817	4,460	Accidents	5	1	1
Stretcher	(n.)	1	1	0	Vehicles	32	32	32
School Boa	rd	0	0	0	Driver Hours	29,120	36,248	31,520
TOTAL TR	IPS	78,275	78,289	77,457				
Passenge	er Trips By Trip Pu	rpose			Financial and Gener	ral Data	NEWS	
Medical		11,338	8,472	7,158	Expenses	\$1,556,001	\$1,511,227	\$1,356,283
Employmen	nt	16,130	17,606	17,807	Revenues	\$1,579,029	\$1,473,578	\$1,446,632

Employment	16,130	17,606	17,807
Ed/Train/DayCare	15,560	16,791	16,596
Nutritional	9,107	8,513	8,156
Life-Sustaining/Other	26,140	26,907	27,740
TOTAL TRIPS	78,275	78,289	77,457

Passenger Trips By Funding Source CTD 18,862

AHCA	401	0	0
APD	12,742	13,059	11,299
DOEA	4,725	4,749	4,478
DOE	0	0	0
Other	41,545	42,887	44,640
TOTAL TRIPS	78,275	78,289	77,457

17,594

17,040

Financial and General	Data	NUMBER OF STREET, STRE	
Expenses	\$1,556,001	\$1,511,227	\$1,356,283
Revenues	\$1,579,029	\$1,473,578	\$1,446,632
Commendations	148	142	117
Complaints	0	2	2
Passenger No-Shows	369	409	618
Unmet Trip Requests	0	0	0

Performance Measures

Accidents per 100,000 Miles	0.82	0.18	0.19
Miles between Roadcalls	46,887	95,198	88,795
Avg. Trips per Driver Hour	2.69	2.16	2.46
Avg. Trips per Para Pass.	51.23	50.74	46.16
Cost per Trip	19.88	19.30	17.51
Cost per Paratransit Trip	19.88	19.30	17.51
Cost per Driver Hour	53.43	41.69	43.03
Cost per Total Mile	2.55	2.65	2.55

Appendix C: Vehicle Inventory

Fleet Inventory November 1, 2018								
Unit No.	Make/Type/Size	Current Mileage	Mileage/Month	Model Year	Estimated Retirement			
237	Chev. Cutaway 22'	225,879	2,334	2010	2017			
238	Dodge Minivan 16'	92,754	368	2010	2017			
242	Chev. Cutaway 23'	219,042	607	2012	2019			
243	Chev. Cutaway 23'	195,031	0	2012	2019			
244	Chev. Cutaway 23'	206,452	2,041	2012	2020			
245	Chev. Cutaway 21'	162,000	641	2013	2020			
247	Chev. Cutaway 21'	153,235	2,353	2013	2020			
5595	Chev. Cutaway 23'	119,462	1,674	2014	2021			
5596	Chev. Cutaway 23'	121,171	969	2014	2021			
5771	Ford Cutaway 23'	117,470	2,556	2015	2022			
5772	Ford Cutaway 23'	117,488	2,106	2015	2022			
6091	Chev. Cutaway 22'	80,597	3,525	2016	2023			
6092	Chev. Cutaway 22'	65,003	1,054	2016	2023			
6093	Chev. Cutaway 22'	76,410	1,569	2016	2023			
6094	Chev. Cutaway 22'	75,400	2,784	2016	2023			
6478	IHC School Bus	5,618	499	2002	TBD			
6479	IHC School Bus	103,211	501	2002	TBD			
7071	Ford Cutaway 23'	26,102	3,989	2017	2022			
7072	Ford Cutaway 23'	20,492	3,903	2017	2022			
7073	Mobility Transit Van	19,814	1,786	2017	2022			
7074	Mobility Transit Van	11,059	1,066	2017	2022			
7075	Mobility Transit Van	17,201	3,949	2017	2022			

Appendix D: System Safety Program Plan Approval



Florida Department of Transportation

RICK SCOTT GOVERNOR

133 S. Semoran Blvd Orlando, FL 32807

MIKE DEW SECRETARY

August 6, 2018

Jackey Jackson Assistant Public Works Director Sumter County Transit 319 E. Anderson Ave, Suite 130 Bushnell, Florida 33513-6149

Re: Sumter County Transit System Safety Program Plan Letter of Concurrence (2018)

Dear Mr. Jackson:

The Department has completed a review of the Sumter County Transit System Safety Program Plan (SSPP). We find the SSPP to comply with the 2016 FDOT State Management Plan, FDOT Procedural Topic No. 725-030-009-j, and Florida Administrative Code (F.A.C.) Rule Chapter 14-90. Therefore, the Department is in concurrence with the Sumter County Transit SSPP.

We appreciate the opportunity to review the document and ensure compliance with the federal and state requirements. Please include a copy of this letter as an appendix to your agency's SSPP. The Department also recommends proper documentation of the receipt of concurrence letter in the plan's activity log.

If you have any questions, please contact me at (407) 482-7860 or e-mail diane-poitras@dot.state.fl.us.

Sincerely,

Diane Poitras

Transit Programs Administrator

Appendix E: Rate Model Worksheets

	Worksheet for Program-wide Rates CTC: Sumter County Bo Version 1.4 County: Sumter County
	Complete Total Projected Passenger Miles and ONE-WAY Passenger Trips (GREEN cells) below
	Do <u>NOT</u> include trips or miles related to Coordination Contractors! Do <u>NOT</u> include School Board trips or miles UNLESS INCLUDE all ONE-WAY passenger trips and passenger miles related to services you purchased from your transportation operators! Do <u>NOT</u> include trips or miles for services provided to the general public/private pay UNLESS Do <u>NOT</u> include escort activity as passenger trips or passenger miles unless charged the full rate for service! Do <u>NOT</u> include fixed route bus program trips or passenger miles!
	PROGRAM-WIDE RATES
	Total Projected Passenger Miles = 517,103 Fiscal Year
	Rate Per Passenger Mile = \$ 2.26 2017 - 2018
	Total Projected Passenger Trips = 55,009
	Rate Per Passenger Trip = \$ 21.20 Avg. Passenger Trip Length = 9.4 Miles
	Rates If No Revenue Funds Were Identified As Subsidy Funds Rate Per Passenger Mile = \$ 3.11 Rate Per Passenger Trip = \$ 29.19
	Once Completed, Proceed to the Worksheet entitled "Multiple Service Rates"
2. Follow the DARK RED pr 3. If you answered Yes to # P 4. How much will you charg SECTION IV: Group Se 1. If the message "You Mus number of Group Service	Invice Loading Do NOT Complete It Complete This Section" appears to the right, what is the projected total Pasenger Mise (for where leave blank) And what is the projected total number of Group Vehicle Revenue Miles? Loading Rate 0.00 to 1.00
 Input Projected Passeng * Miles and Trips you Inp and trips for contracted * Annual State State	ulations for Multiple Services: er Miles and Passenger Trips for each Service in the GREEN cells and the Rates for each Service will be calculated automatically ut must eum to the total for all Services entered on the "Program-wide Rates" Worksheet, MINUS miles services IF the rates were calculated in the Section II above nrice <u>BLANE</u> If you answerd NO In Section I or YES to question #2 in Section II RATES FOR FY: 2017 - 2018
Projected Pa	Ambul Wheel Chair Stretcher Group Leve Elaws Leve Elaws Leve Elaws ssenger Miles (excluding totally contracted services addressed in Section II) = 517,103 - 450,206 + - + 0 Rate per Passenger Mile - \$2,15 \$3,68 \$0.00 \$0.00 \$0.00 \$0.00 per passenger Mile - \$2,15 \$3,68 \$0.00 \$0.00 \$0.00
Projected Pa	Ambul Wheel Chair Borbuler Group Ambul Wheel Chair Borbuler Group tasenger Trips (excluding totally contracted services addressed in Section II) = 55,009 - 51,355 + 3,644 + + + + + + + + + + + + + + + + + +
2 If you answered #1 abo	ve and want a COMBINED Rate per Trip PLUS a per Mile add-on for 1 or more services, Combination Trip and Mile Rate
	Ambul Wheel Chair Steacher Group INPUT the Desired Rate per Trip (but must be isse than per trip rate above) -
	Rales if No Revenue Funde Were Identified As Subsidy Funds Ambul Wheel Chair Stretaher Group \$2.55 \$5.7 \$0.00 \$0.00 per passenger Rale per Passenger Trip - Ambul Wheel Chair Stretaher Group Rale per Passenger Trip - \$2.57 \$47.78 \$0.00 \$0.00 per passenger Control of the per Passenger Trip - \$2.57 \$47.78 \$0.00 \$0.00 per passenger Program These Rales Into Your Medicaid Encounter Data Program These Rales Into Your Medicaid Encounter Data \$0.00 \$0.00 \$0.00



Project Status Report as of November 16, 2018

		LAKE				
	SR 46 from west of US 44	41 to Round Lake Road	l (Wekiva Parkv	vay Sections 3A and 3	3B)	
FIN #	238275-2-52-01, 238275-3-52-01					
CONTRACT #	T5589					
		Conventional Cor	struction			
PROJECT DESCI	RIPTION: The project includes an at-grade inte	rsection of U.S. 441 and S	State Road (S.R.)	46. with a grade separ	ated flyover fro	om southbound U.S. 441
	46. The project also includes the reconstruction					
					TIME	7900
CONTRACTOR			0/44/0047			COST
CONTRACTOR:	GLF Construction Corporation	LET DATE:	6/14/2017	ORIGINAL:	850	\$32,839,302.36
FED. AID #:	8886919A	NTP:	8/01/2017	CURRENT:	908	\$33,099,278.43
FUND TYPE	Conventional	TIME BEGAN:	10/30/2017	ELAPSED:	380	\$15,141,647.27
		WORK BEGAN:	10/30/2017	% ORIGINAL:	44.71%	46.11%
		EST. COMPLETION:	Summer 2020	% TO DATE:	41.85%	45.75%
	CONTACT			PHONE		EMAIL
CEI PROJECT AD	MINISTRATOR	Scott Moffatt	C: 321-624-886	61	smoffatt@rkk.	<u>com</u>
FDOT PROJECT	MANAGER:	Eric Jaggers	O: 352-326-77	15 C:352-459-9751	eric.jaggers(0dot.state.fl.us
CONTRACTOR'S	PROJECT MANAGER:	Kevin Wishnacht	C: 407-955-194	14	kwishnacht@	glfusa.com

		LAKE SR 19 over Little Lake Har	ric Pridao # 110	0.26		
-IN #	238319-2-52-01	SK 19 OVEL LILLIE LAKE HAI	lis bridge # 110	JU20		
CONTRACT #	E5Y62					
		Design Bı	ıild			
ROJECT DESC	RIPTION: Design and construction of State			#11026 from Savage C	Circle to north o	f Hickory Points.
	-		-	-	TIME	COST
CONTRACTOR:	Leware Construction Co. of Florida	LET DATE:	3/21/2017	ORIGINAL:	950	\$22,219,000.00
ED. AID #:	00B5025B	NTP:	6/15/2017	CURRENT:	996	\$22,338,735.39
UND TYPE	Design Build	TIME BEGAN:	6/15/2017	ELAPSED:	515	\$14,723,944.89
		WORK BEGAN:	6/15/2017	% ORIGINAL:	54.21%	66.27%
		EST. COMPLETION:	Summer 2020	% TO DATE:	51.71%	65.91%
	CONTACT			PHONE		EMAIL
CEI PROJECT AI	DMINISTRATOR	David Smith	O: 352-324-64	72 C: 407-948-3946	dsmith@met	riceng.com
			O: 352-326-7715 C: 352-459-9751		eric.jaggers@dot.state.fl.us	
DOT PROJECT	MANAGER:	Eric Jaggers	0: 352-326-77	'15 C: 352-459-9751	eric.jaggers(<u>@dot.state.fl.us_</u>
	MANAGER: PROJECT MANAGER:	Jeremy Welch		' <u>15 C: 352-459-9751</u> 16 C:352-516-7248	eric.jaggers(jwelch@lewa	
CONTRACTOR'S	PROJECT MANAGER:		0:352-787-16	16 C:352-516-7248		
CONTRACTOR'S	5 PROJECT MANAGER: US 27 A 429157-1-72-14	Jeremy Welch	0:352-787-16	16 C:352-516-7248		
CONTRACTOR'S	PROJECT MANAGER:	Jeremy Welch LAKE sphalt Repair from US 192	0:352-787-16	16 C:352-516-7248		
ONTRACTOR'S	B PROJECT MANAGER: US 27 A 429157-1-72-14 E5U93	Jeremy Welch LAKE sphalt Repair from US 192 Maintenance C	O:352-787-16 to Golden Eag Contract	16 C:352-516-7248		
CONTRACTOR'S	5 PROJECT MANAGER: US 27 A 429157-1-72-14	Jeremy Welch LAKE sphalt Repair from US 192 Maintenance C	O:352-787-16 to Golden Eag Contract	16 C:352-516-7248	jwelch@lewa	
CONTRACTOR'S	B PROJECT MANAGER: US 27 A 429157-1-72-14 E5U93	Jeremy Welch LAKE sphalt Repair from US 192 Maintenance C	O:352-787-16 to Golden Eag Contract	16 C:352-516-7248		arecc.com
CONTRACTOR'S	B PROJECT MANAGER: US 27 A 429157-1-72-14 E5U93 RIPTION: Mill and resurface US 27 in Cl	Jeremy Welch LAKE sphalt Repair from US 192 Maintenance C ermont from US 192 to Golder	O:352-787-16 to Golden Eag Contract	16 C:352-516-7248	jweich@lewa	arecc.com
CONTRACTOR'S	B PROJECT MANAGER: US 27 A 429157-1-72-14 E5U93 RIPTION: Mill and resurface US 27 in Cl Lane Construction Corporation	Jeremy Welch LAKE sphalt Repair from US 192 Maintenance C ermont from US 192 to Golder	O:352-787-16 to Golden Eag Contract n Eagle Boulevar 6/05/2018	le Boulevard	jwelch@lewa	arecc.com COST \$1,454,577.56
CONTRACTOR'S	B PROJECT MANAGER: US 27 A 429157-1-72-14 E5U93 CRIPTION: Mill and resurface US 27 in Cl Lane Construction Corporation N/A	Jeremy Welch LAKE sphalt Repair from US 192 Maintenance C ermont from US 192 to Golder LET DATE: NTP:	O:352-787-16 to Golden Eag Contract h Eagle Boulevar 6/05/2018 8/07/2018	16 C:352-516-7248 le Boulevard d ORIGINAL: CURRENT:	jwelch@lewa TIME 120 130	arecc.com COST \$1,454,577.56 \$1,454,577.56
CONTRACTOR'S	B PROJECT MANAGER: US 27 A 429157-1-72-14 E5U93 CRIPTION: Mill and resurface US 27 in Cl Lane Construction Corporation N/A	Jeremy Welch LAKE sphalt Repair from US 192 Maintenance C ermont from US 192 to Golder LET DATE: NTP: TIME BEGAN:	O:352-787-16 to Golden Eag Contract a Eagle Boulevar 6/05/2018 8/07/2018	le Boulevard oRIGINAL: CURRENT: ELAPSED:	jweich@lewa TIME 120 130 99	arecc.com COST \$1,454,577.56 \$1,454,577.56 \$1,377,285.49
ONTRACTOR'S	B PROJECT MANAGER: US 27 A 429157-1-72-14 E5U93 CRIPTION: Mill and resurface US 27 in Cl Lane Construction Corporation N/A	Jeremy Welch LAKE sphalt Repair from US 192 Maintenance C ermont from US 192 to Golder LET DATE: NTP: TIME BEGAN: WORK BEGAN:	O:352-787-16 to Golden Eag contract n Eagle Boulevar 6/05/2018 8/07/2018 8/7/2018 8/7/2018	le Boulevard oRIGINAL: CURRENT: ELAPSED: % ORIGINAL:	jweich@lewa TIME 120 130 99 82.50%	arecc.com COST \$1,454,577.56 \$1,454,577.56 \$1,377,285.49 94.69%
CONTRACTOR'S	B PROJECT MANAGER: US 27 A 429157-1-72-14 E5U93 RIPTION: Mill and resurface US 27 in Cl Lane Construction Corporation N/A Maintenance CONTACT	Jeremy Welch LAKE sphalt Repair from US 192 Maintenance C ermont from US 192 to Golder LET DATE: NTP: TIME BEGAN: WORK BEGAN: EST. COMPLETION:	O:352-787-16 to Golden Eag Contract n Eagle Boulevar 6/05/2018 8/07/2018 8/7/2018 8/7/2018 8/7/2018	I6 C:352-516-7248 Ie Boulevard ORIGINAL: CURRENT: ELAPSED: % ORIGINAL: % TO DATE: PHONE	TIME 120 130 99 82.50% 76.15%	arecc.com COST \$1,454,577.56 \$1,454,577.56 \$1,377,285.49 94.69% 94.69% EMAIL
CONTRACTOR'S	B PROJECT MANAGER: US 27 A 429157-1-72-14 E5U93 RIPTION: Mill and resurface US 27 in Cl Lane Construction Corporation N/A Maintenance CONTACT	Jeremy Welch LAKE sphalt Repair from US 192 Maintenance C ermont from US 192 to Golder LET DATE: NTP: TIME BEGAN: WORK BEGAN:	O:352-787-16 to Golden Eag contract n Eagle Boulevar 6/05/2018 8/07/2018 8/7/2018 8/7/2018	le Boulevard ORIGINAL: CURRENT: ELAPSED: % ORIGINAL: % TO DATE: PHONE 716	jweich@lewa TIME 120 130 99 82.50% 76.15% frank.kelch@c	arecc.com COST \$1,454,577.56 \$1,454,577.56 \$1,377,285.49 94.69% 94.69%

Project Status Report as of November 16, 2018

	SR 429/46 from west of Old I	McDonald Road to east of	Wekiva Park R	oad (Wekiva Parkway	Section 6)	
FIN #	238275-7-52-01					
CONTRACT #	E5Y47					
		Design Bu	uild			
PROJECT DESC	CRIPTION: Design 5.5 miles of limited access	s toll road largely along the ex	xisting State Roa	d 46 corridor from west o	of Old MacDor	ald Road to east of Wel
Park Road. The p	project will include designing: an additional n	on-tolled, service road for loc	al travel; a new,	higher-profile bridge that	t is aestheticall	y pleasing over the Wel
River; and, three	wildlife bridges to allow animals to pass safe	ly between the Seminole State	e Forest, Rock S	prings Run State Reserv	e and Lower	Wekiva River Preserve
					TIME	COST
CONTRACTOR:	Superior Construction Co. Southeast	LET DATE:	3/22/2017	ORIGINAL:	1,270	\$234,544,468.00
FED. AID #:	3141036P	NTP:	6/27/2017	CURRENT:	1,333	\$232,375,345.09
FUND TYPE	Design Build	TIME BEGAN:	10/18/2017	ELAPSED:	503	\$103,170,533.21
		WORK BEGAN:	10/18/2017	% ORIGINAL:	39.61%	43.99%
		EST. COMPLETION:	Spring 2021	% TO DATE:	37.73%	44.40%
						· · · · · · · · · · · · · · · · · · ·
	CONTACT			PHONE		EMAIL
	DMINISTRATOR	Arnaldo Larrazabal	C: 786-205-20	699	arnaldo larr	azabal@rsandh.com
CEI PROJECTA					rick.vallier@dot.state.fl.us	
		Rick Vallier		283 C: 386-846-4149		
FDOT PROJECT		Rick Vallier Jeremy Andrews		283 C: 386-846-4149	rick.vallier@	
FDOT PROJECT CONTRACTOR'S	MANAGER: S PROJECT MANAGER: CR 46A Realignment	Rick Vallier	O: 386-943-52 C: 904-509-08	283 C: 386-846-4149 368	rick.vallier@ jandrews@	dot.state.fl.us
FDOT PROJECT CONTRACTOR'S FIN #	MANAGER: S PROJECT MANAGER: CR 46A Realignment 238275-8-52-01	Rick Vallier Jeremy Andrews LAKE	O: 386-943-52 C: 904-509-08	283 C: 386-846-4149 368	rick.vallier@ jandrews@	dot.state.fl.us
FDOT PROJECT CONTRACTOR'S FIN #	MANAGER: S PROJECT MANAGER: CR 46A Realignment	Rick Vallier Jeremy Andrews LAKE from SR 46 to North of Ar	O: 386-943-5; C: 904-509-08	283 C: 386-846-4149 368	rick.vallier@ jandrews@	dot.state.fl.us
FDOT PROJECT CONTRACTOR'S FIN # CONTRACT #	MANAGER: S PROJECT MANAGER: CR 46A Realignment 238275-8-52-01 T5582	Rick Vallier Jeremy Andrews LAKE from SR 46 to North of Ar Conventional Co	O: 386-943-5; C: 904-509-08 rundel Way (Wo	283 C: 386-846-4149 368 ekiva Parkway Section	rick.vallier@ jandrews@	odot state.fl.us
FDOT PROJECT CONTRACTOR'S FIN # CONTRACT # PROJECT DESC	MANAGER: S PROJECT MANAGER: CR 46A Realignment 238275-8-52-01 T5582 CRIPTION: Design the non-tolled relocation	Rick Vallier Jeremy Andrews LAKE from SR 46 to North of Ar Conventional Co	O: 386-943-52 C: 904-509-08 rundel Way (Wo	283 C: 386-846-4149 368 ekiva Parkway Section	rick.vallier@ jandrews@	odot state.fl.us
FDOT PROJECT CONTRACTOR'S FIN # CONTRACT # PROJECT DESC	MANAGER: S PROJECT MANAGER: CR 46A Realignment 238275-8-52-01 T5582 CRIPTION: Design the non-tolled relocation	Rick Vallier Jeremy Andrews LAKE from SR 46 to North of Ar Conventional Co	O: 386-943-52 C: 904-509-08 rundel Way (Wo	283 C: 386-846-4149 368 ekiva Parkway Section	rick.vallier@ jandrews@	odot state.fl.us
FDOT PROJECT CONTRACTOR'S FIN # CONTRACT # PROJECT DESC	MANAGER: S PROJECT MANAGER: CR 46A Realignment 238275-8-52-01 T5582 CRIPTION: Design the non-tolled relocation	Rick Vallier Jeremy Andrews LAKE from SR 46 to North of Ar Conventional Co	O: 386-943-57 C: 904-509-08 rundel Way (We nstruction e State Forest for	283 C: 386-846-4149 368 ekiva Parkway Section 2.5 miles from north of A	rick.vallier@ jandrews@	o connect to State Road
FDOT PROJECT CONTRACTOR'S FIN # CONTRACT # PROJECT DESC east of Camp Cha CONTRACTOR:	MANAGER: S PROJECT MANAGER: CR 46A Realignment 238275-8-52-01 T5582 CRIPTION: Design the non-tolled relocation allenge Road. Halifax Paving, Inc	Rick Vallier Jeremy Andrews LAKE from SR 46 to North of Ar Conventional Co of CR 46A out of the Seminole	O: 386-943-57 C: 904-509-08 Fundel Way (Wo nstruction e State Forest for 2/22/2017	283 C: 386-846-4149 368 ekiva Parkway Section 2.5 miles from north of A	rick.vallier@ jandrews@ 5) Arundel Way to TIME 650	o connect to State Road
FDOT PROJECT CONTRACTOR'S FIN # CONTRACT # PROJECT DESC east of Camp Cha CONTRACTOR: FED. AID #:	MANAGER: S PROJECT MANAGER: CR 46A Realignment 238275-8-52-01 T5582 CRIPTION: Design the non-tolled relocation allenge Road.	Rick Vallier Jeremy Andrews LAKE from SR 46 to North of Ar Conventional Co of CR 46A out of the Seminole	O: 386-943-57 C: 904-509-08 Fundel Way (Wo nstruction e State Forest for 2/22/2017 5/09/2017	283 C: 386-846-4149 368 ekiva Parkway Section 2.5 miles from north of A	rick.vallier@ jandrews@ 5) Arundel Way to TIME 650 711	0 connect to State Road \$9,883,549.93 \$9,890,468.19
FDOT PROJECT CONTRACTOR'S FIN # CONTRACT #	MANAGER: S PROJECT MANAGER: CR 46A Realignment 238275-8-52-01 T5582 CRIPTION: Design the non-tolled relocation allenge Road. Halifax Paving, Inc	Rick Vallier Jeremy Andrews LAKE from SR 46 to North of Ar Conventional Co of CR 46A out of the Seminole LET DATE: NTP: TIME BEGAN:	O: 386-943-52 C: 904-509-08 Trundel Way (Wo nstruction e State Forest for 2/22/2017 5/09/2017 6/13/2017	283 C: 386-846-4149 368 ekiva Parkway Section 2.5 miles from north of A ORIGINAL: CURRENT: ELAPSED:	rick.vallier@ jandrews@ 5) Arundel Way to TIME 650 711 522	Idot state fl.us superiorfla.com o connect to State Road \$9,883,549.93 \$9,890,468.19 \$5,732,456.19
FDOT PROJECT CONTRACTOR'S FIN # CONTRACT # PROJECT DESC east of Camp Cha CONTRACTOR: FED. AID #:	MANAGER: S PROJECT MANAGER: CR 46A Realignment 238275-8-52-01 T5582 CRIPTION: Design the non-tolled relocation allenge Road. Halifax Paving, Inc 8886602A	Rick Vallier Jeremy Andrews LAKE from SR 46 to North of Ar Conventional Co of CR 46A out of the Seminole LET DATE: NTP:	O: 386-943-52 C: 904-509-08 Trundel Way (Wo nstruction e State Forest for 2/22/2017 5/09/2017 6/13/2017	283 C: 386-846-4149 368 ekiva Parkway Section 2.5 miles from north of A ORIGINAL: CURRENT: ELAPSED: % ORIGINAL:	Tick.vallier@ jandrews@ jandrews@ 5) Arundel Way to TIME 650 711 522 80.31%	Image: constraint of the state of
FDOT PROJECT CONTRACTOR'S FIN # CONTRACT # PROJECT DESC east of Camp Cha cONTRACTOR: FED. AID #:	MANAGER: S PROJECT MANAGER: CR 46A Realignment 238275-8-52-01 T5582 CRIPTION: Design the non-tolled relocation allenge Road. Halifax Paving, Inc 8886602A	Rick Vallier Jeremy Andrews LAKE from SR 46 to North of Ar Conventional Co of CR 46A out of the Seminole LET DATE: NTP: TIME BEGAN:	O: 386-943-52 C: 904-509-08 Trundel Way (Wo nstruction e State Forest for 2/22/2017 5/09/2017 6/13/2017	283 C: 386-846-4149 368 ekiva Parkway Section 2.5 miles from north of A ORIGINAL: CURRENT: ELAPSED:	rick.vallier@ jandrews@ 5) Arundel Way to TIME 650 711 522	Idot state fl.us superiorfla.com o connect to State Road \$9,883,549.93 \$9,890,468.19 \$5,732,456.19
FDOT PROJECT CONTRACTOR'S FIN # CONTRACT # PROJECT DESC east of Camp Cha cONTRACTOR: FED. AID #:	MANAGER: S PROJECT MANAGER: CR 46A Realignment 238275-8-52-01 T5582 CRIPTION: Design the non-tolled relocation allenge Road. Halifax Paving, Inc 8886602A Conventional	Rick Vallier Jeremy Andrews LAKE from SR 46 to North of Ar Conventional Co of CR 46A out of the Seminole LET DATE: NTP: TIME BEGAN: WORK BEGAN:	O: 386-943-52 C: 904-509-08 Trundel Way (Wo nstruction e State Forest for 2/22/2017 5/09/2017 6/13/2017	283 C: 386-846-4149 368 ekiva Parkway Section 2.5 miles from north of A ORIGINAL: CURRENT: ELAPSED: % ORIGINAL: % TO DATE:	Tick.vallier@ jandrews@ jandrews@ 5) Arundel Way to TIME 650 711 522 80.31%	Cost Cost 0 connect to State Road COST \$9,883,549.93 \$9,890,468.19 \$5,732,456.19 58.00% 57.96% 57.96%
FDOT PROJECT CONTRACTOR'S FIN # CONTRACT # PROJECT DESC east of Camp Cha CONTRACTOR: FED. AID #:	MANAGER: S PROJECT MANAGER: CR 46A Realignment 238275-8-52-01 T5582 CRIPTION: Design the non-tolled relocation allenge Road. Halifax Paving, Inc 8886602A Conventional CONTACT	Rick Vallier Jeremy Andrews LAKE from SR 46 to North of Ar Conventional Co of CR 46A out of the Seminole LET DATE: NTP: TIME BEGAN: WORK BEGAN:	O: 386-943-52 C: 904-509-08 Trundel Way (Wo nstruction e State Forest for 2/22/2017 5/09/2017 6/13/2017	283 C: 386-846-4149 368 ekiva Parkway Section 2.5 miles from north of A ORIGINAL: CURRENT: ELAPSED: % ORIGINAL: % TO DATE: PHONE	Tick.vallier@ jandrews@ jandrews@ a 5) Arundel Way to TIME 650 711 522 80.31% 73.42%	Image: constraint of the state of

		LAKE						
	SR 25 (US	6 27) from CR 561 to	North of O'Brie	en Road				
FIN #	434407-1-52-01							
CONTRACT #	T5592							
		Conventional Cor	struction					
	RIPTION : Milling and resurfacing, widening turn la is, guardrail, signalization and ITS on SR 25 (US 2							
					TIME	COST		
CONTRACTOR:	D.A.B. Constructors, Inc.	ET DATE:	8/30/2017	ORIGINAL:	400	\$6,864,444.44		
FED. AID #:	3612039P N	ITP:	11/14/2017	CURRENT:	443	\$6,864,444.44		
FUND TYPE	Conventional T	IME BEGAN:	12/14/2017	ELAPSED:	333	\$5,655,300.14		
	N	VORK BEGAN:	12/14/2017	% ORIGINAL:	83.25%	82.39%		
	E	ST. COMPLETION:	Spring 2019	% TO DATE:	75.17%	82.39%		
	CONTACT			PHONE		EMAIL		
CEI PROJECT A	DMINISTRATOR A	shley Vickers	O: 352-568-72	230 C: 407-463-9350	avickers@e	ismanrusso.com		
FDOT PROJECT	MANAGER: K	aren Madrid	O: 352-326-77	736 C: 352-459-2049	karen.madri	d@dot.state.fl.us		
CONTRACTOR'S	PROJECT MANAGER:	1ike Lemke	C: 352-601-80)43	mikel@dabc	on.com		

Local Program Administrative Support Grant Agreement Tasks Quarterly Progress Report

Local Program Administrative Support Program Agency	Sumter County Board of County Commissioners	County	Sumter
		Invoice #	Q1
Reporting Period	July 1, 2018 through September 30, 2018	Grant #	GOY43

I.	PROGRAM MANAGEMENT	PROGRESS
Α.	Develop and maintain a process for the appointment and reappointment of voting and non-voting members to the local coordinating board. (41- 2.012, FAC)	No activity this quarter.
Β.	Prepare agendas for local coordinating board meetings consistent with the <i>Local Coordinating Board and Planning Agency Operating Guidelines</i> . (Task 2)	Agenda and meeting packet was prepared as outline by the LCB Planning Agency Operating Guidelines for the September 11, 2018 LCB Meeting.
C.	Prepare official minutes of local coordinating board meetings regardless of a quorum) and submit a copy along with the quarterly report to the Commission. For committee meetings, prepare minutes in the form of a brief summary of basic points, discussions, decisions, and recommendations to the full board. Keep records of all meetings for at least five years. (Task 2)	Agenda and Meeting Minutes prepared and attached.
D.	Provide at least one public workshop annually by each local coordinating board, and assist the Commission, as requested, in co-sponsoring public workshops. This public workshop must be in addition to the local coordinating board meetings. It may, however, be held in conjunction with the scheduled local coordinating board meeting (immediately following or prior to the local coordinating board meeting). (Task 3)	Public Hearing Agenda and Meeting Minutes prepared and attached.
E.	Provide staff support for committees of the local coordinating board. (Task 2)	Staff provided support to the LCB during the September 11, 2018 meeting.
F.	Develop and update annually by-laws for local coordinating board approval. Approved by-laws shall be submitted to the Commission. (Task 4)	By-laws subcommittee members were approved at September 11, 2018 LCB Meeting.
G.	Develop, annually update, and implement local coordinating board grievance procedures in accordance with the Commission guidelines. Procedures shall include a step within the local complaint and/or grievance procedure that advises a dissatisfied person about the Commission's Ombudsman Program. A copy of the approved procedures shall be submitted to the Commission. (Task 5)	LCB Grievance Procedures subcommittee members were approved at the September 11, 2018 LCB Meeting.
H.	Provide the Commission with a current membership roster and mailing list of local coordinating board members. The membership roster shall be submitted with the first quarterly report and when there is a change in membership. (Task 2)	Updated LCB Membership roster and mailing list is attached.
I.	Provide public notice of local coordinating board meetings and local public workshops in accordance with the <i>Coordinating Board and Planning Agency Operating Guidelines</i> . (Task 2)	Public Notice of the September 11, 2018 LCB Meeting was published in the Daily commercial and a copy is being provided for your review.
J.	Review and comment on the Annual Operating Report for submittal to the local coordinating board, and forward comments/concerns to the Commission for the Transportation Disadvantaged. (Task 6)	The LCB reviewed, provided comment and approved the Annual Operating Report at their regular meeting on September 11, 2018.

К.	Report the actual expenditures (AER) of direct federal and local	The Annual Expenditures were submitted
	government transportation funds to the Commission for the	on September 15, 201 and revised on
	Transportation Disadvantaged no later than September 15th. (Task 7)	September 26, 2018.

II.	SERVICE DEVELOPMENT	PROGRESS
Α.	Jointly, with the community transportation coordinator and the local coordinating board, develop the Transportation Disadvantaged Service Plan (TDSP) following CTD guidelines. (Task 1)	The LS MPO and the CTC are working with CUTR who is handling the major update of Sumter County's TDSP. It is anticipated the final TDSP will be reviewed and possibly approved at the December 4, 2018 LCB quarterly meeting.
В.	Encourage integration of "transportation disadvantaged" issues into local and regional comprehensive plans . Ensure activities of the local coordinating board and community transportation coordinator are consistent with local and state comprehensive planning activities including the Florida Transportation Plan. (427.015, FS)	No activity this quarter.
C.	Encourage the local community transportation coordinator to work cooperatively with regional workforce boards established in Chapter 445, F.S., and provide assistance in the development of innovative transportation services for participants in the welfare transition program. (427.0157, FS)	No activity this quarter.

III.	TECHNICAL ASSISTANCE, TRAINING, AND EVALUATION	PROGRESS
Α.	Provide the LCB with quarterly reports of local TD program administrative support accomplishments as outlined in the grant agreement and any other activities related to the TD program. (Task 8)	Discussion took place at the September 11, 2018 LCB meeting regarding the support and participation of the CTC in the upcoming Mobilty Week October 29 - November 2, 2018.
В.	Attend at least one Commission-sponsored training , including but not limited to, the CTD's regional meetings, the CTD's annual training workshop, or other sponsored training. (Task 9)	No activitiy this quarter.
C.	Attend at least one CTD meeting each year within budget/staff/schedule availability.	No activity this quarter.
D.	Notify CTD staff of local TD concerns that may require special investigations.	No activity this quarter.
Ε.	Provide training for newly-appointed LCB members. (Task 2)	No activity this quarter.
F.	Provide assistance to the CTC, purchasing agencies, and others, as needed, which may include participation in, and initiating when necessary, local or regional meetings to discuss TD needs, service evaluation and opportunities for service improvement.	LS MPO is assisting the CTC with the development of the Major Update of the TDSP.
G.	To the extent feasible, collect and review proposed funding applications involving "TD" funds consistent with Chapter 427, F.S., and Rule 41-2, F.A.C., and provide recommendations to the LCB. (427.0157, FS)	No activity this quarter.
Н.	Assist the CTD in joint reviews of the CTC.	No activity this quarter.
Ι.	Ensure the LCB annually reviews coordination contracts to advise the CTC whether the continuation of said contract provides the most cost effective and efficient transportation available, consistent with Rule 41-2, F.A.C.	No activity this quarter
J.	Implement recommendations identified in the CTD's QAPE reviews.	No activity this quarter.

Other Items of Development and Update in accordance with Laws, Rules, and Commission policy:

No activity this quarter.

By submission of this Quarterly Report, the information provided is accurate and accountable and corresponds with the activities for this quarter.

Representative

<u>11/15/2018</u> Date

LAKE ~ SUMTER MPO PROJECT UPDATES – December 2018

• US 301 Project Development and Environment (PD&E) Study (Sumter County)

US 301 is being studied from SR 44 in Wildwood south to C-470 (west) in Sumterville. The study will lead to specific operational improvements and design improvements to the interchange of US 301 and Florida's Turnpike and to the intersection of US 301 and SR 44. The study is also examining the concept of a new alignment east and south of Coleman. The planning effort is being coordinated with other Sumter County projects including the I-75/CR 514 proposed interchange and the C-470 study. Public Alternatives Meeting #2 was held in May. A public hearing on the recommended alternatives will be held in summer 2018. The preferred design alternative will be presented for public comments at the Hearing. At the end of the study in spring 2019, a recommended design alternative will be selected, and all engineering and environmental reports will be finalized. The project is funded for the design phase in FY 2019/20.

A **Public Hearing** will be held on Monday, Dec. 3, 2018. The hearing will begin as an open house at 5:30 p.m. with a formal presentation at 6 p.m.

Location: Trinity Baptist Church - Fellowship Hall Address: 3305 E. CR 468, Wildwood, FL 34785 Time: 5:30 p.m. Presentation: 6 p.m. For More information please visit the Project Website: US301_Sumter.com

• I-75/CR 514 PD&E Study (Sumter County near Coleman)

The Florida Department of Transportation (FDOT), District 5 has initiated a Project Development & Environment (PD&E) Study to evaluate a new interchange near the Interstate 75 (I-75) at County Road (C.R.) 514 (Warm Springs Avenue) overpass. The project area is located approximately 4.0 miles south of the I-75 and Florida Turnpike interchange and approximately 3.5 miles north of the I-75 at C.R. 470 interchange in Sumter County. The project limits extend north and south along I-75 at C.R. 514 and along C.R. 514 from 0.5 mile west of I-75 east 0.75 mile to the C.R. 525 Extension.

C.R. 514 is a two-lane, undivided, local roadway that crosses over I-75 at the project location. The purpose of this project is to improve the existing transportation network and support regional travel demand by providing additional access to I-75 at C.R. 514. The planned Florida Crossroads Industrial Activity Center (FCIAC) will serve as an intermodal freight logistics center and distribution hub, contributing to projected future travel demand in the region. In addition, residential development is expanding from the north and east toward the project area, increasing the amount of traffic in the region. The existing transportation network facilities in the project and surrounding area will be unable to support projected future demand.

Project webpage: <u>http://www.cflroads.com/project/435476-1/I-75_at_C_R_514</u>

• C-470 PD&E Study

FDOT is nearing completion of a Project Development and Environment Study for C-470 in Sumter County east into Lake County across Florida's Turnpike. The study is examining future needs for the roadway through 2040. The study is also part of an initiative to have 470 in both counties designated as a state road from I-75 in Sumter County east to US 27 in Lake County. A public hearing was held in April on the recommended alternatives. The study is now in final documentation phase and concludes this month. The project is funded for the design phase in FY 2019/20.

Project webpage: http://www.cflroads.com/project/434912-1/C_-_470_PD_E_Study

• Wekiva Parkway Project

The Central Florida Expressway Authority is now constructing all remaining segments in Orange County and new SR 453 from Orange County into Lake County from SR 429 to SR 46. The FDOT has moved into the construction phase for segments of SR 46, SR 429, and CR 46A in Lake County. Project Website: <u>http://wekivaparkway.com/fdot-projects.php</u>

• Trails: Central Florida C2C Trail and Wekiva Trail

Because of the Central Florida MPO Alliance prioritization of Regional Trails, almost all phases of the C2C Trail have received advancements of funding from FDOT for each needed phase in both counties. The FDOT recently announced forthcoming programming of the subsequent phases of each segment of the C2C. Only the segment through downtown Groveland is absent from the FDOT Work Program. Meanwhile, the Wekiva Trail has two segments out of four segments committed for construction to be complete by 2019/20. The other two segments are now in the design phase. Project website: http://www.floridasuntrail.com/

• Lake-Orange Parkway & Schofield Road Concepts (US 27 to SR 429)

The Central Florida Expressway Authority is preparing to start a Feasibility, Project Development and Environment (PD&E) Study for the Lake / Orange Connector. The study will take a fresh look at previously studied alignment alternatives seeking to promote regional connectivity via a limited access facility.

CFX will be providing more information on this study once it gets underway. Public involvement and intergovernmental coordination will be a crucial part of this study.

Two options are being examined to construct roads between US 27 south of Clermont east to existing interchanges with SR 429. The northern corridor, Wellness Way, would connect to the New Independence Parkway interchange. The corridor to the south would connect to the Schofield Road interchange.

Project website: https://www.cfxway.com/agency-information/plans-studies/projectstudies/lake-orange-connector-study/

SR 50 PD&E Study

SR 50 is being studied from US 301 in Hernando County east to CR 33 in Mascotte. The Project Development and Environment Study is examining safety and capacity needs and will take into account the environmental issues relative to the Green Swamp and the Withlacoochee State Forest. The study commenced in January and the first public meeting was held in July. The study will conclude at the end of 2018.

The Florida Department of Transportation (FDOT) will hold two public hearings for the State Road (S.R.) 50 Project Development and Environment (PD&E) Study. The PD&E Study recommends the widening of S.R. 50 to four lanes from U.S. 301 in Hernando County to County Road (C.R.) 33 in Lake County, a distance of 20 miles. The need for these improvements includes roadway capacity and safety. For convenience purposes, the FDOT has scheduled these hearings on the following dates/times:

Public Hearing #1 Tuesday, Nov. 27, 2018 Mascotte Civic Center 121 N Sunset Ave., Mascotte, FL 34753 From 5:30 p.m. to 7:30 p.m. <u>SR 50 PD&E Newsletter</u>

Public Hearing #2 Thursday, November 29, 2018 Ridge Manor Community Center 34240 Cortez Blvd. Dade City, FL 33523 From 5:30 p.m. to 7:30 p.m.

Project website: http://www.cflroads.com/project/435859-1/SR_50_PD_E_Study_from_US_301_in_Hernando_County_to_CR_33_in_Lake_County

Complete Streets Projects

The MPO is managing two Complete Streets projects, East Ave. in Clermont and US 301 in Wildwood. Both projects are in the initial study phases and will be completed by June 2019.