

FDOT District Five - Leesburg Operations 1405 Thomas Road Leesburg, Florida 34748 352-315-3100

Outside Consultant
In-House Construction
Maintenance

Project Status Report as of April 19, 2018

		LAKE				
	SR 46 from west of l	US 441 to Round Lake Road	d (Wekiva Parkv	way Sections 3A and	3B)	
FIN#	238275-2-52-01, 238275-3-52-01					
CONTRACT#	T5589					
		Conventional Cor	nstruction			
PROJECT DESC	RIPTION: The project includes an at-grade	e intersection of U.S. 441 and	State Road (S.R.) 46, with a grade sepa	rated flyover fr	om southbound U.S. 441
	46. The project also includes the reconstru					
b ddobddiid dii ti	To. The project also includes the resentate		4111404 00111 0110	a access readinay.	1	
			_		TIME	COST
CONTRACTOR:	GLF Construction Corporation	LET DATE:	6/14/2017	ORIGINAL:	850	\$32,839,302.36
FED. AID #:	8886919A	NTP:	8/01/2017	CURRENT:	869	\$32,839,302.36
FUND TYPE	Conventional	TIME BEGAN:	10/30/2017	ELAPSED:	170	\$5,525,543.82
		WORK BEGAN:	10/30/2017	% ORIGINAL:	20.00%	16.83%
		EST. COMPLETION:	Summer 2020	% TO DATE:	19.56%	16.83%
		•	•		•	
	CONTACT			PHONE		EMAIL
CEI PROJECT AL	DMINISTRATOR	Scott Moffatt	C: 321-624-88	61	smoffatt@rkk.com	
FDOT PROJECT	MANAGER:	Eric Jaggers	O: 352-326-77	15 C:352-459-9751	eric.jaggers	@dot.state.fl.us
CONTRACTOR'S	PROJECT MANAGER:	Kevin Wishnacht	C: 407-955-1944		kwishnacht(oglfusa.com
CONTRACTOR'S	PROJECT ENGINEER	Parna Daeimojdehi	c: 407-608-826	66	pdaeimojdel	ni@glfusa.com
SENIOR PROJEC	CT ENGINEER:	Lindsey Barnwell, P.E.	C: 813-390-45	C: 813-390-4598		kk.com

		LAKE					
		SR 19 over Little Lake Har	ris Bridge # 110	026			
FIN#	238319-2-52-01						
CONTRACT#	E5Y62						
		Design Bu	ild				
PROJECT DESC	RIPTION: Design and construction of State	Road (S.R.) 19 over Little La	ke Harris Bridge	#11026 from Savage C	ircle to north o	f Hickory Points.	
					TIME	COST	
CONTRACTOR:	Leware Construction Co. of Florida	LET DATE:	3/21/2017	ORIGINAL:	950	\$22,219,000.00	
FED. AID #:	00B5025B	NTP:	6/15/2017	CURRENT:	985	\$22,226,917.66	
FUND TYPE	Design Build	TIME BEGAN:	6/15/2017	ELAPSED:	305	\$7,510,133.66	
		WORK BEGAN:	6/15/2017	% ORIGINAL:	32.11%	33.80%	
		EST. COMPLETION:	Summer 2020	% TO DATE:	30.96%	33.79%	
	CONTACT			PHONE		EMAIL	
CEI PROJECT AI	DMINISTRATOR	David Smith	O: 352-324-64	O: 352-324-6472 C: 407-948-3946		dsmith@metriceng.com	
FDOT PROJECT MANAGER: Eric Jaggers O: 352-326-7715		15 C: 352-459-9751					
		Jeremy Welch	O:352-787-161	O:352-787-1616 C:352-516-7248 jwelch@lewarecc		arecc.com	
CONTRACTOR'S	SUPERINTENDENT						
SENIOR PROJECT ENGINEER: Bert W		Bert Woerner	O: 352-324-64	72 C: 407-301-4903	bert woerne	r@metriceng.com	

LAKE AND SEMINOLE COUNTIES SR 429/46 from west of Old McDonald Road to east of Wekiva Park Road (Wekiva Parkway Section 6) FIN # 238275-7-52-01 CONTRACT # E5Y47 Design Build

PROJECT DESCRIPTION: Design 5.5 miles of limited access toll road largely along the existing State Road 46 corridor from west of Old MacDonald Road to east of Wekiva Park Road. The project will include designing: an additional non-tolled, service road for local travel; a new, higher-profile bridge that is aesthetically pleasing over the Wekiva River; and, three wildlife bridges to allow animals to pass safely between the Seminole State Forest, Rock Springs Run State Reserve and Lower Wekiva River Preserve.

						COST
CONTRACTOR:	Superior Construction Co. Southeast	LET DATE:	3/22/2017	ORIGINAL:	1,270	\$234,544,468.00
FED. AID #:	3141036P	NTP:	6/27/2017	CURRENT:	1,295	\$234,544,468.00
FUND TYPE	Design Build	TIME BEGAN:	10/18/2017	ELAPSED:	293	\$49,680,454.42
		WORK BEGAN:	10/18/2017	% ORIGINAL:	23.07%	21.18%
		EST. COMPLETION:	Spring 2021	% TO DATE:	22.63%	21.18%

CONTACT		PHONE	EMAIL
CEI PROJECT ADMINISTRATOR	Arnaldo Larrazabal	C: 786-205-2699	arnaldo.larrazabal@rsandh.com
FDOT PROJECT MANAGER:	Rick Vallier	O: 386-943-5283 C: 386-846-4149	rick.vallier@dot.state.fl.us
CONTRACTOR'S PROJECT MANAGER:	Jeremy Andrews	C: 904-509-0868	jandrews@superiorfla.com_
CONTRACTOR'S SUPERINTENDENT			
SENIOR PROJECT ENGINEER:	Bill Downey	C: 386-527-5281	bill.downey@rsandh.com

	LAKE				
CR 46A Realignment from SR 46 to North of Arundel Way (Wekiva Parkway Section 5)					
FIN#	238275-8-52-01				
CONTRACT#	T5582				
	Conventional Construction				

PROJECT DESCRIPTION: Design the non-tolled relocation of CR 46A out of the Seminole State Forest for 2.5 miles from north of Arundel Way to connect to State Road 429 east of Camp Challenge Road.

						COST
CONTRACTOR:	Halifax Paving, Inc	LET DATE:	2/22/2017	ORIGINAL:	650	\$9,883,549.93
FED. AID #:	8886602A	NTP:	5/09/2017	CURRENT:	692	\$9,890,468.19
FUND TYPE	Conventional	TIME BEGAN:	6/13/2017	ELAPSED:	312	\$4,122,697.52
		WORK BEGAN:	6/13/2017	% ORIGINAL:	48.00%	41.71%
		EST. COMPLETION:	Summer 2019	% TO DATE:	45.09%	41.68%

CONTACT		PHONE	EMAIL
PROJECT ADMINISTRATOR	Kim Navarro	O: 407-482-7829	kim.navarro@dot.state.fl.us
CONTRACT SUPPORT SPECIALIST (CSS)	Patrick White		patrick.white@dot.state.fl.us
CONTRACTOR'S PROJECT MANAGER:	Steve Blair	O: 386-676-0200 C: 386-547-3422	hpi-steve@cfl.rr.com
CONTRACTOR'S SUPERINTENDENT:			
CONSTRUCTION ENGINEER	Todd Womick	O: 407-482-7833 C: 407-234-1322	todd.womick@dot.state.fl.us_



LAKE SR 25 (US 27) from Boggy Marsh Road to Lake Louisa Road FIN # 238422-1-52-01 CONTRACT # T5558 Conventional Construction

PROJECT DESCRIPTION: Widening SR 25 (U.S. 27) from Boggy Marsh Road to 1,000 feet north of Lake Louisa Road from a rural four-lane roadway to a suburban six-lane road.

					TIME	COST
CONTRACTOR:	Ranger Construction Industries, Inc	LET DATE:	10/28/2015	ORIGINAL:	967	\$37,503,443.23
FED. AID #:	3612038P	NTP:	12/29/2015	CURRENT:	1,014	\$37,863,499.29
FUND TYPE	Conventional	TIME BEGAN:	2/15/2016	ELAPSED:	764	\$34,478,365.47
		WORK BEGAN:	2/15/2016	% ORIGINAL:	79.01%	91.93%
		EST. COMPLETION:	Spring 2019	% TO DATE:	75.35%	91.06%

CONTACT		PHONE	EMAIL
CEI PROJECT ADMINISTRATOR	Paresh Shah	O: 352-708-6664 C: 407-202-3877	paresh.shah@metriceng.com
FDOT PROJECT MANAGER:	Eric Jaggers	O: 352-326-7715 C: 352-459-9751	eric.jaggers@dot.state.fl.us
CONTRACTOR'S PROJECT MANAGER:	Andrew McMurray	O: 407-656-9255 C: 863-559-1218	Andrew.McMurray@rangerconstruction.
CONTRACTOR'S SUPERINTENDENT	Ira Wilson	C: 386-527-0457	Ira.Wilson@rangerconstruction.com
SENIOR PROJECT ENGINEER:	Bill Wages	C: 407-948-8281	bwages@metriceng.com

LAKE				
SR 25 (US 27) from CR 561 to North of O'Brien Road				
FIN#	434407-1-52-01			
CONTRACT#	T5592			
	Conventional Construction			

PROJECT DESCRIPTION: Milling and resurfacing, widening turn lanes, base work, shoulder treatment, drainage improvements, curb and gutter, sidewalks, signing and pavement markings, guardrail, signalization and ITS on SR 25 (US 27) from just west of CR 561 (Lake Minneola Shores/Southern Breeze Drive) to 400 feet north of O'Brien Road.

						COST
CONTRACTOR:	D.A.B. Constructors, Inc.	LET DATE:	8/30/2017	ORIGINAL:	400	\$6,864,444.44
FED. AID #:	3612039P	NTP:	11/14/2017	CURRENT:	418	\$6,864,444.44
FUND TYPE	Conventional	TIME BEGAN:	12/14/2017	ELAPSED:	120	\$2,271,025.57
		WORK BEGAN:	12/14/2017	% ORIGINAL:	30.00%	33.08%
		EST. COMPLETION:	Spring 2019	% TO DATE:	28.71%	33.08%

CONTACT		PHONE	EMAIL
CEI PROJECT ADMINISTRATOR	Ashley Vickers	O: 352-568-7230 C: 407-463-9350	avickers@eismanrusso.com
FDOT PROJECT MANAGER:	Karen Madrid	O: 352-326-7736 C: 352-459-2049	karen.madrid@dot.state.fl.us_
CONTRACTOR'S PROJECT MANAGER:	Mike Lemke	C: 352-601-8043	mikel@dabcon.com
CONTRACTOR'S SUPERINTENDENT	Bruce Johnson	C: 352-453-9151	BruceJ@dabcon.com
SENIOR PROJECT ENGINEER:	Elie Assi	O: 352-568-7230 C: 904-237-9296	eassi@eismanrusso.com



		LAKE				
		SR 44 from SR 25/US	27 to US 441			
FIN#	430651-1-52-01					
CONTRACT#	E5Y73					
		Construction Lu	ımp Sum			
PROJECT DESC	RIPTION: Milling and resurfacing o	fthe roadway pavement, sidewalk	improvements, a	and the addition of a raise	ed median.	
					TIME	COST
CONTRACTOR:	D.A.B. Constructors, Inc.	LET DATE:	6/06/2017	ORIGINAL:	180	\$2,882,444.44
FED. AID #:	N/A	NTP:	8/10/2017	CURRENT:	217	\$2,925,242.84
FUND TYPE	Lump Sum	TIME BEGAN:	9/20/2017	ELAPSED:	217	\$1,969,125.61
		WORK BEGAN:	9/20/2017	% ORIGINAL:	120.56%	68.31%
		EST. COMPLETION:	Spring 2018	% TO DATE:	100.00%	67.31%
			•			•
	CONTACT			PHONE		EMAIL
PROJECT ADMIN	NISTRATOR	Karen Madrid	O: 352-326-77	767	karen.madrio	d@dot.state.fl.us
CONTRACTOR'S	PROJECT MANAGER:	Kathy Barnes	O: 352-447-54	488 C: 352-302-4413	kathrynb@da	ancon.com
CONTRACTOR'S	SUPERINTENDENT:	Bruce Johnson	C: 352-453-9 ²	151	BruceJ@dab	ocon.com
CONSTRUCTION	I MANAGER	Eddie Ferris	O: 352-326-77	708	eddie.ferris@	odot.state.fl.us

		LAKE				
	SR 25/500 (L	IS 441) from Avenida Central/Gr	iffin Avenue to	Sumter County Line		
FIN#	432333-1-52-02					
CONTRACT#	T5584					
		Construction Lu	ımp Sum			
PROJECT DESC	RIPTION: Milling and resurfacing of	SR 25/500 (U.S. 441) in Lake Cou	nty from Avendia	Central/Griffin Avenue	to Sumter Cour	nty line.
					TIME	COST
CONTRACTOR:	D.A.B. Constructors, Inc.	LET DATE:	3/29/2017	ORIGINAL:	130	\$1,998,888.88
FED. AID #:	8886922A	NTP:	5/24/2017	CURRENT:	285	\$2,123,136.09
FUND TYPE	Lump Sum	TIME BEGAN:	7/10/2017	ELAPSED:	280	\$1,963,998.33
		WORK BEGAN:	7/10/2017	% ORIGINAL:	215.38%	100.00%
		EST. COMPLETION:	Spring 2018	% TO DATE:	98.25%	92.50%
					•	•
	CONTACT			PHONE		EMAIL
PROJECT ADMIN	NISTRATOR	Karen Madrid	O: 352-326-77	767	karen.madrio	d@dot.state.fl.us
CONTRACTOR'S	PROJECT MANAGER:	Kathy Barnes	O: 352-447-5488 C: 352-302-4413		kathrynb@d	ancon.com_
CONTRACTOR'S	SUPERINTENDENT:					
CONSTRUCTION	MANAGER	Eddie Ferris	O: 352-326-77	708	eddie.ferris@	Odot.state.fl.us



		LAKE				
		Tav-Lee Trail Ex	tension			
FIN#	433673-1-52-01					
CONTRACT#	T5620					
		Conventional F	ay Item			
PROJECT DESC	RIPTION: Construct a multi-use trail from	m Wooten Park to north of Sincla	ir Avenue/Ruby	Street in Tavares.		
					TIME	COST
CONTRACTOR:	Atlantic Civil Constructors Corp.	LET DATE:	10/25/2017	ORIGINAL:	240	\$633,984.79
FED. AID #:	D517012B	NTP:	12/26/2017	CURRENT:	248	\$633,984.79
FUND TYPE	Conventional	TIME BEGAN:	1/25/2018	ELAPSED:	81	\$295,652.75
		WORK BEGAN:	1/25/2018	% ORIGINAL:	33.75%	46.63%
		EST. COMPLETION:	Summer 2018	% TO DATE:	32.66%	46.63%
		•	•	•	•	
	CONTACT			PHONE		EMAIL
PROJECT ADMIN	IISTRATOR	Frank Kelch	O: 352.326.77	16	frank.kelch@	<u>Odot state.fl.us</u>
CONTRACTOR'S	PROJECT MANAGER:	Chris Sousa	O: 407-277-84	10	chris.sousa(@atlantic-civil.com
CONTRACTOR'S	SUPERINTENDENT:					<u> </u>
CONSTRUCTION	I MANAGER	Eddie Ferris	O: 352-326-77	08	eddie.ferris(0)dot.state.fl.us

		Marion and Sumt	er County			
		Truck Parking Availa	bility System			
FIN#	440222-1-52-01					
CONTRACT#	E5Z15					
		Construction Des	sign Build			
PROJECT DESCI	RIPTION: Truck Parking Availability S	System installation in six locations a	along I-75 in Mari	on and Sumter counties	}	
	-				TIME	COST
CONTRACTOR:	Traffic Control Devices, Inc.	LET DATE:	9/25/2017	ORIGINAL:	220	\$1,614,614.00
FED. AID #:	D517059B	NTP:	11/29/2017	CURRENT:	248	\$1,614,614.00
FUND TYPE	Design Build	TIME BEGAN:	11/29/2017	ELAPSED:	138	\$746,320.88
		WORK BEGIN:	11/29/2017	% ORIGINAL:	62.73%	46.22%
		EST. COMPLETION:	Summer 2018	% TO DATE:	55.65%	46.22%
	•	•	-			
	CONTACT			PHONE		EMAIL
FDOT PROJECT	ADMINISTRATOR	Steven Fisher	O: 352-620-30	19 C: 352-812-6990)	steven.fisher	r@dot.state.fl.us
CONTRACTOR'S	PROJECT MANAGER:	Chris Gallagher	C: 321-229-09	56		er@tcd-usa.com
CONTRACTOR'S	SUPERINTENDENT:	Joey Hamil	C: 407-937-86)1		
CONSTRUCTION	I MANAGER	Denise Larkin	O: 352-620-30	07	denise.larkir	n@dot.state.fl.us



SUMTER I-75 from South of CR 470 to South of the Turnpike 242626-3-52-01 FIN# CONTRACT# E5W11 Design Build PROJECT DESCRIPTION: Widen 7.6 miles of Interstate 75 (I-75) in Sumter County, including complete reconstruction of the interchange at CR 470, and reconstruction of CR 475 from south of the I-75 ramps to CR 470. TIME COST CONTRACTOR: D.A.B. Constructors, Inc. 900 \$43,150,088.88 LET DATE: 11/21/2014 ORIGINAL: FED. AID #: 07511851 NTP: 2/26/2015 CURRENT: 1,152 \$43,336,252.22 **FUND TYPE** Design Build TIME BEGAN: 2/26/2015 ELAPSED: 1,145 \$43,011,454.72 127.22% 99.68% WORK BEGAN: 2/26/2015 % ORIGINAL: **EST. COMPLETION:** Spring 2018 % TO DATE: 99.39% 99.25% CONTACT **PHONE EMAIL** CEI PROJECT ADMINISTRATOR O: 352-326-7745 C: 904-237-9296 Elie Assi eassi@eismanrusso.com FDOT PROJECT MANAGER: Eric Jaggers O: 352-326-7715 C: 352-459-9751 eric.jaggers@dot.state.fl.us CONTRACTOR'S PROJECT MANAGER: William Gelner O: 352-447-5488 C: 352-363-9196 willg@dabcon.com CONTRACTOR'S SUPERINTENDENT bpielstick@eismanrusso.com **SENIOR PROJECT ENGINEER:** Brett Pielstick O: 904-733-1478 C: 904-591-0824



Notable Lane Closures

Lake County:

Wekiva Parkway Activities:

Traffic diversion and shifts at US 441 and SR 46

238422-1 -- SR 25 (US 27) from Boggy Marsh Road to Lake Louisa Road

Now through October 2018 -- Two continuous inside northbound lane closures on U.S. 27 from south of Margaux Drive to north of Lake Louisa Road.

Motorists should be aware of a new traffic pattern on U.S. 27 between Boggy Marsh Road and Lake Louisa Road in Clermont. Southbound traffic will be shifted to the southbound outside lane. This will allow the contractor to start working in the median

430651-1 -- SR 44 from SR 25/US 27 to US 441

Intermittent single lane closures possible in either direction as paving continues.

434407-1 -- SR 25 (US 27) from CR 561 to north of O'Brien Road

Single inside and outside lane closures possible day or night for road widening and drainage work.

437755-1 -- Districtwide Design Build Safety Improvements

A continuous outside lane closure on westbound U.S. 441 near the intersection of Lakeshore Boulevard in Tavares will begin the week of March 26 and remain in place during construction of a new barrier wall.

242626-3 -- SR 93 (I-75) from South of CR 470 to South of the Turnpike

Ramp closures scheduled at CR 470 for week of April 23. Detours will be in place.

Sumter County

440222-1 -- Truck Parking Availability System

No lane closures are anticipated; however, motorists will see construction work now through August 2018 at some rest areas and weigh stations along I-75 in Marion and Sumter counties.

SUMTER COUNTY TRANSIT

OCTOBER	NOVEMBER	DECEMBER	JANUARY	FEBRUARY
\$104,116.46	\$95,761.99	\$87,794.04	\$93,361.72	\$91,218.81
6,252	5,694	4,961	5,177	4,920
38,237	34,975	36,407	36,366	32,356
0	0	0	0	2
95.83%	99.00%	98.67%	98.67%	99.67%
1 SECOND	2 SECONDS	1 SECOND	1 SECOND	1 SECOND
2.52	2.1	1.98	1.91	2.02
\$2.73	\$2.73	\$2.41	\$2.58	\$2.82
\$17.23	\$17.41	\$18.33	\$18.64	\$18.54
15	19	12	14	7
0	0	1	0	0
	\$104,116.46 6,252 38,237 0 95.83% 1 SECOND 2.52 \$2.73 \$17.23	\$104,116.46 \$95,761.99 6,252 5,694 38,237 34,975 0 0 95.83% 99.00% 1 SECOND 2 SECONDS 2.52 2.1 \$2.73 \$2.73 \$17.23 \$17.41 15 19	\$104,116.46 \$95,761.99 \$87,794.04 6,252 5,694 4,961 38,237 34,975 36,407 0 0 0 95.83% 99.00% 98.67% 1 SECOND 2 SECONDS 1 SECOND 2.52 2.1 1.98 \$2.73 \$2.73 \$2.41 \$17.23 \$17.41 \$18.33 15 19 12	\$104,116.46 \$95,761.99 \$87,794.04 \$93,361.72 6,252 5,694 4,961 5,177 38,237 34,975 36,407 36,366 0 0 0 0 95.83% 99.00% 98.67% 98.67% 1 SECOND 2 SECONDS 1 SECOND 1 SECOND 2.52 2.1 1.98 1.91 \$2.73 \$2.73 \$2.41 \$2.58 \$17.23 \$17.41 \$18.33 \$18.64 15 19 12 14

BOCC/SUMTER COUNTY TRANSIT DID NOT RECEIVE ANY OMBUDSMAN COMPLAINTS THIS REPORTING PERIOD.

SUMTER COUNTY COORDINATED TRANSPORTATION SYSTEM

MONTHLY REPORT
PERIOD COVERED: 2017-2018

	1		PERIO	D COVERE	ED: 2017-2	018				1	1	1		
	JULY	AUG	SEPT	OCT	NOV	DEC	JAN	FEB	MAR	APR	MAY	JUNE	TOTAL	%
ONE-WAY PASSENGER TRIPS														1
SCT / RIDE RIGHT	1,352	1,825	1,406	3,009	2,695	2,439	2,647	2,577					17,950	37.5%
SUMTER COUNTY YOUTH CENTER	-	1,975	1,753	2,643	2,364	1,829	1,895	1,753					14,212	29.7%
SERVICE ROUTE-ORANGE	187	185	133	167	164	209	174	171					1,390	2.9%
SERVICE ROUTE-WILDWOOD CIRCULATOR	90	80	99	93	120	119	119	118					838	1.8%
WRAP PROGRAM TRIPS	679	732	417	6	1	1	-	-					1,836	3.8%
MFCS-SENIOR TRIPS	285	358	160	334	350	364	342	301					2,494	5.2%
TOTAL	2,593	5,155	3,968	6,252	5,694	4,961	5,177	4,920	-	_	_	_	38,720	80.9%
CONTRACT PROVIDERS	2,000	0,100	0,000	0,202	0,001	1,001	0,	1,020					00,720	00.070
SCARC-TRIPS	1,484	1,756	945	1,294	1,132	751	776	975					9,113	19.1%
TOTAL COORDINATED SYSTEM TRIP COUNT	4,077	6,911	4,913	7,546	6,826	5,712	5,953	5,895	-	-	-	-	47,833	100.0%
PARATRANSIT BILLING CODES W/ESCORTS														1
AMBULATORY IN COUNTY	3,330	6,063	4,249	6,724	5,898	4,823	5,094	5,093					41,274	81.7%
AMBULATORY OUT OF COUNTY	200	222	150	191	235	206	231	226					1,661	4.9%
WHEELCHAIR IN COUNTY	255	326	235	312	334	327	321	269					2,379	6.3%
WHEELCHAIR OUT OF COUNTY	15	35	47	59	75	28	14	18					291	0.4%
DEVIATED FIXED ROUTES COMBINED	277	265	232	260	284	328	293	289	-	-	-	-	2,228	6.8%
TOTAL	4,077	6,911	4,913	7,546	6,826	5,712	5,953	5,895			_	_	47,833	100.0%
	, ,,,,,,	-,	,,,,,,				,	-,					.,,,,,,,,,,,,,,,,,,,,,,,,,,,,,,,,,,,,,,	
FUNDING SOURCES														
	1.004	4 000	4 000	0.040	4 000	4.000	4 700	4.070					40.540	26.20/
CTD SPONSORED	1,021	1,389	1,203	2,019	1,822	1,683	1,732	1,679					12,548	26.2%
PUBLIC	1,287	3,408	2,605	3,899	3,522	2,914	3,103	2,940					23,678	49.5%
MFCS CONTRACT TRIPS	285	358	160	334	350	364	342	301	-	-	-	-	2,494	5.2%
SCARC CONTRACT SERVICE	1,484	1,756	945	1,294	1,132	751	776	975	-	-	-	-	9,113	19.1%
TOTAL	4,077	6,911	4,913	7,546	6,826	5,712	5,953	5,895	-	-	-	-	47,833	100.0%
PASSENGER TYPES														
ELDERLY (60+)	1,705	2,070	1,310	2,016	1,891	1,929	1,758	2,037	_	_	_	_	14,716	30.8%
LOW-INCOME	953	1,175	707	1,197	1,136	1,083	1,143	1,372						30.070
													8,766	
DISABLED	132	188	186	242	250	246	223	183					1,650	
LOW-INCOME & DISABLED	527	623	325	485	425	493	270	366					3,514	-
OTHER (SHUTTLE)	93	84	92	92	80	107	122	116					786	
CHILDREN (<15)	69	2,080	1,859	2,801	2,485	1,948	2,021	1,906	-	-	-	-	15,169	31.7%
LOW-INCOME	33	2,060	1,849	2,785	2,470	1,917	2,007	1,894					15,015	
DISABLED	0	0	0	0	0	0	0	0	0	0	0	0	-	
LOW-INCOME & DISABLED	0	0	0	0	0	0	0	0	0	0	0	0	-	
OTHER (SHUTTLE)	36	20	10	16	15	31	14	12					154	
,						1,121	1,103							24.69/
DISABLED (ALL AGES)	1,759	2,102	1,234	1,676	1,526			1,246	-	-	-	-	11,767	24.6%
OTHER (16-59)	2,303	2,761	1,744	2,729	2,450	1,835	2,174	1,952	-	-	-	-	17,948	37.5%
LOW-INCOME	1,105	1,353	936	1,683	1,460	1,320	1,445	1,139					10,441	-
DISABLED	143	158	103	140	143	124	104	88					1,003	
LOW-INCOME & DISABLED	957	1,133	620	809	708	258	506	609					5,600	
OTHER (SHUTTLE)	98	117	85	97	139	133	119	116					904	
TOTAL	4,077	6,911	4,913	7,546	6,826	5,712	5,953	5,895	-	-	_	-	47,833	100.0%
TRIP PURPOSE														
	E40	620	406	602	630	575	520	£17					4 526	0.5%
MEDICAL	548	639	486	602	630	575	529	517					4,526	9.5%
EMPLOYMENT	1,411	1,556	824	1,235	3,381	822	886	954					11,069	23.1%
EDUCATION/TRAINING	1,062	1,518	973	1,815	1,508	1,220	1,475	1,519					11,090	23.2%
NUTRITIONAL	548	616	400	604	629	716	647	595					4,755	9.9%
LIFE-SUSTAINING/OTHER (SCYC)	508	2,582	2,230	3,290	678	2,379	2,416	2,310					16,393	34.3%
TOTAL	4,077	6,911	4,913	7,546	6,826	5,712	5,953	5,895	-	-	-	-	47,833	100.0%
UNDUPLICATED CUSTOMERS	410	486	440	376	433	342	253						2,740	
UNMET TRIP REQUEST	T	-	-	-	-	_	L T	•		L		T	-	
MEDICAL	-	-	-	-	-	-	-	-	-	-	-	_	-	
EMPLOYMENT	-	_	-	-	_	-	_		-	-	-	-		
EDUCATION/TRAINING	-		-	-	-			-	-				-	
	-	-	-		-			-		-	-	-	-	
NUTRITIONAL	-		-	-	-	-	-	-	-	-	-	-	-	
LIFE-SUSTAINING/OTHER PURPOSE	-		-	-	-	-	-	-	-	-	-	-		
DENIAL REASON FOR UNMET TRIPS	-	-	-	-	-	-	-	-	-	-	-	-	-	
LACK OF FUNDING	-		-	-	-	-	-	-	-	-	-	-	-	
VEHICLE AVAILABILITY	-	-	-	-	-	-	-		-	-	-	-	-	
DRIVER AVAILABILITY											-	_		
OUTSIDE OF SERVICE AREA	-	- 1	-	-	-	-	-	-	-	-	-	_		
OTHER	_		_	-	_	_	_	_	_	-	-	_	_	
PASSENGER NO SHOWS	28	32	38	45		53	48	E4						
					60			51					355	
VEHICLE MILES-COORDINATED SYSTEM	40,221	45,364	34,475	40,601	37,378	38,331	38,269	34,276	-	-	-	-	308,915	4
			ļ									1	li li	
REVENUE MILES-COORDINATED SYSTEM	31,661	35,499	24,355	31,556	30,400	27,178	29,040	38,273	-	-	-	-	247,963	
REVENUE MILES-COORDINATED SYSTEM RIDE RIGHT VEHICLE MILES RIDE RIGHT REVENUE MILES			24,355 31,538 22,328	31,556 38,237 29,925	30,400 34,975 28,742	27,178 36,407 25,850	36,366	38,273 32,356 36,948	-	-	-	-	247,963 285,883 232,070	

SCARC VEHICLE MILES	4,448	5.133	2.937	2.364	2,403	1.924	1.903	1.920	23.032
SCARC VEHICLE MILES	4,448	5,133	2,937	2,364	2,403	1,924	1,903	1,920	23,032
SCARC REVENUE MILES	3,069	3,542	2,027	1,631	1,658	1,328	1,313	1,325	15,893
ON TIME PERFORMANCE	97.33%	97.00%	96.33%	95.83%	99.00%	98.67%	98.67%	99.67%	97.81%
NUMBER OF ROADCALLS	3	2	1	0	0	1	0	0	7
NUMBER OF ACCIDENTS (P: Preventable / N= Non-preventable)	. 0	0	0	0	0	0	0	2N	_
NUMBER OF VEHICLES	22	22	22	22	23	20	23	23	22
NUMBER OF PHONE CALLS	2,061	2,329	1,768	2,238	2,045	1,758	1,987	1,917	16,103
AVERAGE HOLD TIME	0:00:01	0:00:02	0:00:01	00:00:01	0:00:02	0:00:01	0:00:01	0:00:01	0:00:01
COMPLAINTS	-	-	-	-	-	1	-	-	1
SERVIC	-	-	-	-	-	-	-	-	0
POLIC		-	-	-	-	-	-		0
VEHICLE	-	-	-	-	-	-	-	-	0
OTHE	- ۶	-	_	_			-	-	0
COMPLIMENTS	5	11	7	15	19	12	14	7	90

LSMPO – Sumter County Road Report

Design Phase

C-478 Resurfacing from SR 471 to Center Hill City limits (FM#4392231) (LAP) – Design in progress. Final design anticipated in July 2018.

C-478 Safety Improvements from SR 471 to Center Hill City limits (FM#4399121) (LAP) – Negotiating Design Fee. Design to commence June 2018.

C-575 Safety Improvements between C-476 and CR 624 (FM #4361851) (LAP) – 100% design under review.

C-470 Safety Improvements between C-424 and Wilderness Drive (FM #436151) (LAP) – 100% design under review.

C -462 Safety Improvements (FM#437604) (LAP) – 100% design under review.

C-673 Widening and resurfacing from west of US 301 to I-75 (FM#433670-1-54-01)(SCOP) – 100% design under review, completing ROW acquisition.

C-48 at Withlacoochee River Bridge Rehabilitation (FM#419058-1-54-01)(SCOP) – 100% design complete . Project anticipated to bid in June 2018.

C-476 at Withlacoochee River Bridge Rehabilitation (FM#437467-1-54-01)(SCOP) – 100% design complete . Project anticipated to bid in June 2018.

C-470 at Lake Panasoffkee Outlet Bridge Rehabilitation (FM#437465-1-54-01)(SCOP) – 100% design complete . Project anticipated to bid in June 2018.

C-48 at Jumper Creek Bridge Rehabilitation (FM#437466-1-54-01)(SCOP) - 100% design complete . Project anticipated to bid in June 2018.

C-466 Intersection Improvement Project (CR 105 to Buena Vista Boulevard) – working toward 30% design.

C-525E Phase 2 - working toward 30% design.

Bid and Construction Phase

C-48 shoulders and resurfacing project from Citrus County line to CR 616 (FM#439912)(LAP) – construction 70% complete.

C-475 North safety Improvements from SR 44 to Marion County line (FM#4361491)(LAP) – Project currently out to bid. Bid opening May 2018.

C-475 South widening and resurfacing from C-470 to CR 542 (FM#429944-1-58-01)(SCOP) – Currently out to bid. Bid Opening May 2018. Proposed closure from June 2018 until December 2018 for Jumper Creek Bridge replacement.

CR-603 (Battlefield Parkway) (FPN#435495-1-54-01)(CIGP) – Construction to commence May 7, 2018. 30, 2018. Local Traffic Only closures anticipated from May 2018 to July 2018.

C-468 Widening from US 301 to CR 505 – Construction 35% complete

C-501 Widening from C-468 to a point 5000 feet south – Construction underway. Road closure with detour now in place until December 2018.

CR 525 E Phase 1 (New construction) – Road construction 100% complete.

FOR MAY 30, 2018





Prepared by:

Lake County Transit Division 2440 U.S. Highway 441/27 Fruitland Park, FL 34731 Phone: 352-323-5733

Website: RideLakeXpress.com



LAKE COUNTY CONNECTION RIDERSHIP FISCAL YEAR COMPARISON MAY 30, 2018 FY 17-18

Trips per Month FY 16-17

Ī	Oct-16	Nov-16	Dec-16	Jan-17	Feb-17	Mar-17	Apr-17	May-17	Jun-17	Jul-17	Aug-17	Sep-17	Total
	6,511	7,049	6,971	6,879	6,663	6,307	6,409	8,341	8,152	6,383	7,326	5,067	82,158

Trips per Month FY 17-18

Oct-1	7 Nov-17	Dec-17	Jan-18	Feb-18	Mar-18	Apr-18	May-18	Jun-18	Jul-18	Aug-18	Sep-18	Total
7,23	6,786	6,530	7,005	7,023	7,809							42,388

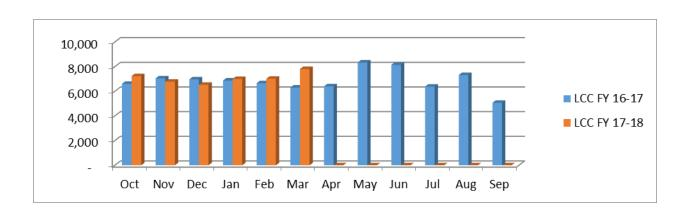
Increase

Oct-17	Nov-17	Dec-17	Jan-18	Feb-18	Mar-18	Apr-18	May-18	Jun-18	Jul-18	Aug-18	Sep-18	Total
625	-263	-441	126	360	1,502							1,908

Percentage Increase/Decrease

0	ct-17	Nov-17	Dec-17	Jan-18	Feb-18	Mar-18	Apr-18	May-18	Jun-18	Jul-18	Aug-18	Sep-18	Total
g	9.45%	-3.73%	-6.33%	1.83%	5.40%	23.81%							30.42%

LAKE COUNTY CONNECTION RIDERSHIP



LAKEXPRESS RIDERSHIP FISCAL YEAR COMPARISON

MAY 30, 2018 FY 17-18

Trips per Month FY 16-17

Oct-16	Nov-16	Dec-16	Jan-17	Feb-17	Mar-17	Apr-17	May-17	Jun-17	Jul-17	Aug-17	Sep-17	Total
28,432	28,923	27,942	27,512	27,945	29,643	26,462	30,146	26,142	24,362	29,247	25.793	332,549

Trips per Month FY 17-18

Oct-17	Nov-17	Dec-17	Jan-18	Feb-18	Mar-18	Apr-18	May-18	Jun-18	Jul-18	Aug-18	Sep-18	Total
31,898	29,178	27,438	27,786	28,482	28,661							173,443

Increase

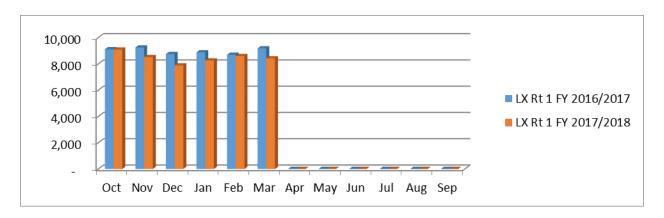
Oct-17	Nov-17	Dec-17	Jan-18	Feb-18	Mar-18	Apr-18	May-18	Jun-18	Jul-18	Aug-18	Sep-18	Total
3,466	255	504	274	537	-982							4,054

Percentage Increase

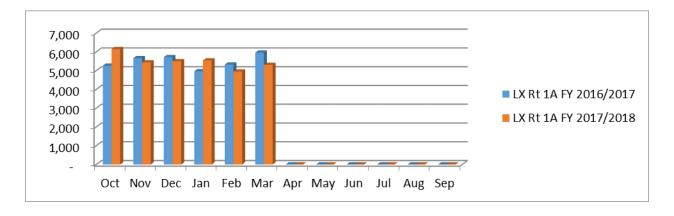
Oct-17	Nov-17	Dec-17	Jan-18	Feb-18	Mar-18	Apr-18	May-18	Jun-18	Jul-18	Aug-18	Sep-18	Total
12.19%	0.88%	-1.80%	1.00%	1.92%	-3.31%							10.88%

LAKEXPRESS RIDERSHIP

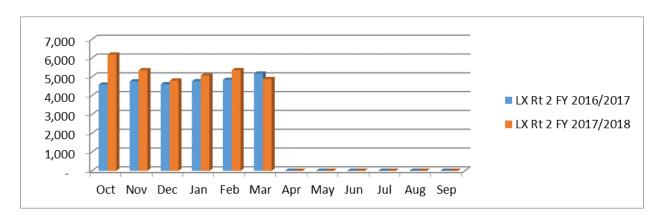
ROUTE 1



ROUTE 1A

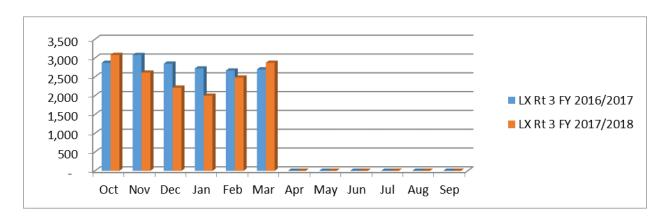


ROUTE 2

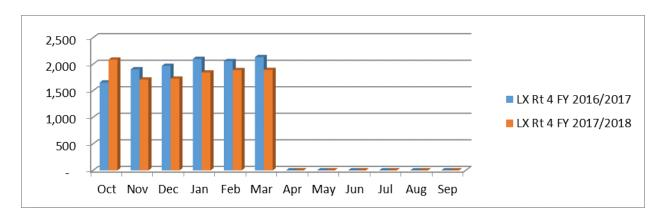


LAKEXPRESS RIDERSHIP

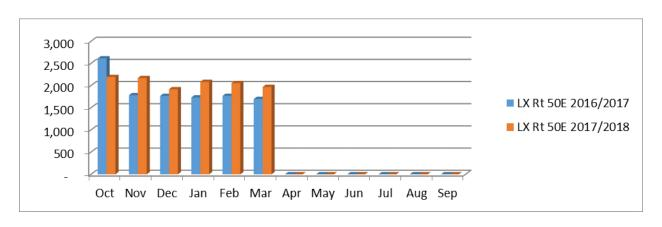
ROUTE 3



ROUTE 4

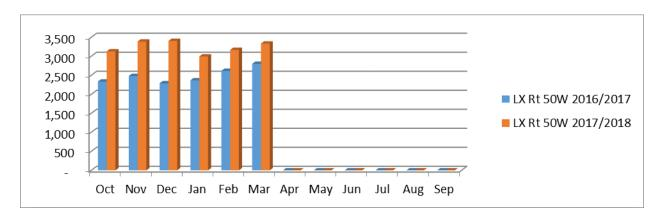


ROUTE 50 EAST

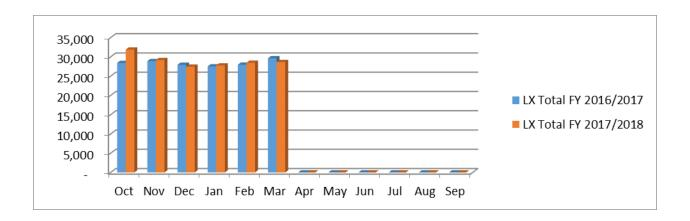


LAKEXPRESS RIDERSHIP

ROUTE 50 WEST



TOTAL LAKEXPRESS RIDERSHIP



LYNX ROUTE 55 TOTAL RIDERSHIP

Lake County Transit Division staff has not received an updated LYNX 55 Ridership Report although it has been requested.

LAKEXPRESS BUS SHELTER PROGRAM UPDATE

MUNICIPALITY	BUS SHELTERS	BUS STOP PADS
Eustis	Ardice Ave. and Ruleme St.	SR 19 & Stevens
	Eustis Public Library	SR 19 & Golflinks
	Florida Hospital Waterman	SR 19 & Chelsey (both sides)
	Lake Tech	SR 19 & Bates
	Wall St.	
Fruitland Park	Fruitland Park Public Library	
	Transit Office	
Leesburg	Citizens Blvd. Transfer Station	US Hwy. 441/27 & Rural King
	Lake-Sumter Community College	US Hwy. 441/27 & Hill St.
	Lake St & LRMC	US Hwy. 441 across from Comcast
	Martin Luther King, JR. & Walmart	US Hwy. 441 & Wilco
	US Hwy. 441 & 3 rd St.	US Hwy. 441 & Gator Harley
	Griffin Rd. & Turtle Oaks Apt	US Hwy. 441 & 44
	CR 468 & Lisa Dare Rd.	US Hwy. 441 near the Mall
	SR 27 & Leesburg High School	US Hwy. 441 & Tavares
	Griffin Rd. & Thomas Ave.	
	Hope Springs Villa on Bentley Rd.	
Lady Lake	Lady Lake Public Library	US Hwy. 441/27 South of Lemon
	US Hwy. 441 & Kohl's	US Hwy. 441/27 South of Lakeview
	US Hwy. 441 & W. Guava St.	US Hwy. 441/27 East of Lakeview
		US Hwy. 441/27 East of Lady Lake Blvd.
Mount Dora	Lincoln Ave. and Grandview St.	US Hwy. 441 & Quality Inn
	Sun Trust Bank	
	Old Hwy. 441 & Morningside	
	US Hwy. 441 & Walmart (Southbound)	
	US Hwy. 441 & Walmart (Northbound)	
	City Hall – 5 th and Baker	
Tavares	Lake County Administration Building	Main St. & Pulsifer
	Main St & Rockingham	US Hwy. 441 & Buzzard Beach
	Main St & Sinclair (Court House)	US Hwy. 441 & El Red
Umatilla	Lake County Health Department	
	North Lake Community Park	
	Umatilla Public Library	

LAKEXPRESS BUS STOP INSTALLATION PROGRAM UPDATE

• Elton Allen has completed 10 bus shelters and 20 bus stop pads which includes bus stop signs with solar lights, benches and trash cans.

VAN POOL UPDATE

• Enterprise still has two vans in Lake County. VRide is operating one van in Lake County.

LAKE~SUMTER MPO PROJECT UPDATES - May 2018

• US 301 Project Development and Environment (PD&E) Study (Sumter County)

US 301 is being studied from SR 44 in Wildwood south to C-470 (west) in Sumterville. The study will lead to specific operational improvements and design improvements to the interchange of US 301 and Florida's Turnpike and to the intersection of US 301 and SR 44. The study is also examining the concept of a new alignment east and south of Coleman. The planning effort is being coordinated with other Sumter County projects including the I-75/CR 514 proposed interchange and the C-470 study. Public Alternatives Meeting #2 was held in May. A public hearing on the recommended alternatives will be held in summer 2018. The preferred design alternative will be presented for public comments at the Hearing. At the end of the study in spring 2019, a recommended design alternative will be selected, and all engineering and environmental reports will be finalized. The project is funded for the design phase in FY 2019/20.

Project website: http://us301sumter.com/

• I-75/CR 514 PD&E Study (Sumter County near Coleman)

The Florida Department of Transportation (FDOT), District 5 has initiated a Project Development & Environment (PD&E) Study to evaluate a new interchange near the Interstate 75 (I-75) at County Road (C.R.) 514 (Warm Springs Avenue) overpass. The project area is located approximately 4.0 miles south of the I-75 and Florida Turnpike interchange and approximately 3.5 miles north of the I-75 at C.R. 470 interchange in Sumter County. The project limits extend north and south along I-75 at C.R. 514 and along C.R. 514 from 0.5 mile west of I-75 east 0.75 mile to the C.R. 525 Extension.

C.R. 514 is a two-lane, undivided, local roadway that crosses over I-75 at the project location. The purpose of this project is to improve the existing transportation network and support regional travel demand by providing additional access to I-75 at C.R. 514. The planned Florida Crossroads Industrial Activity Center (FCIAC) will serve as an intermodal freight logistics center and distribution hub, contributing to projected future travel demand in the region. In addition, residential development is expanding from the north and east toward the project area, increasing the amount of traffic in the region. The existing transportation network facilities in the project and surrounding area will be unable to support projected future demand.

Project webpage: http://www.cflroads.com/project/435476-1/I-75 at C R 514

C-470 PD&E Study

FDOT is nearing completion of a Project Development and Environment Study for C-470 in Sumter County east into Lake County across Florida's Turnpike. The study is examining future needs for the roadway through 2040. The study is also part of an initiative to have 470 in both counties designated as a state road from I-75 in Sumter County east to US 27 in Lake County. A public hearing was held in April on the recommended alternatives. The study is now in final documentation phase and concludes this month. The project is funded for the design phase in FY 2019/20.

Project webpage: http://www.cflroads.com/project/434912-1/C - 470 PD E Study

Wekiva Parkway Project

The Central Florida Expressway Authority is now constructing all remaining segments in Orange County and new SR 453 from Orange County into Lake County from SR 429 to SR 46. The FDOT has moved into the construction phase for segments of SR 46, SR 429, and CR 46A in Lake County.

Project Website: http://wekivaparkway.com/fdot-projects.php

Trails: Central Florida C2C Trail and Wekiva Trail

Because of the Central Florida MPO Alliance prioritization of Regional Trails, almost all phases of the C2C Trail have received advancements of funding from FDOT for each needed phase in both counties. The FDOT recently announced forthcoming programming of the subsequent phases of each segment of the C2C. Only the segment through downtown Groveland is absent from the FDOT Work Program. Meanwhile, the Wekiva Trail has two segments out of four segments committed for construction to be complete by 2019/20. The other two segments are now in the design phase. Project website: http://www.floridasuntrail.com/

• Minneola Interchange: Florida's Turnpike/North Hancock Road/Citrus Grove Road

Florida's Turnpike Enterprise opened the new interchange at Milepost 279 in June. North Hancock Road has been opened as a four-lane roadway from the forthcoming interchange south to SR 50. North of the interchange, a two-lane North Hancock Road extends north to CR 561A. Meanwhile, an east-west connection to US 27 will be accomplished by building Citrus Grove Road as a four-lane roadway, with the eastern segment to be constructed first. Construction of the eastern portion of Citrus Grove Road is committed.

Lake-Orange Parkway & Schofield Road Concepts (US 27 to SR 429)

The Central Florida Expressway Authority is preparing to start a Feasibility, Project Development and Environment (PD&E) Study for the Lake / Orange Connector. The study will take a fresh look at previously studied alignment alternatives seeking to promote regional connectivity via a limited access facility.

CFX will be providing more information on this study once it gets underway. Public involvement and intergovernmental coordination will be a crucial part of this study.

Two options are being examined to construct roads between US 27 south of Clermont east to existing interchanges with SR 429. The northern corridor, Wellness Way, would connect to the New Independence Parkway interchange. The corridor to the south would connect to the Schofield Road interchange.

Project website: https://www.cfxway.com/agency-information/plans-studies/project-studies/lake-orange-connector-study/

SR 50 PD&E Study

SR 50 is being studied from US 301 in Hernando County east to CR 33 in Mascotte. The Project Development and Environment Study is examining safety and capacity needs and will take into account the environmental issues relative to the Green Swamp and the Withlacoochee State Forest. The study commenced in January and the first public meeting was held in July. The study will conclude at the end of 2018.

Project website: http://www.cflroads.com/project/435859-

1/SR_50_PD_E_Study_from_US_301_in_Hernando_County_to_CR_33_in_Lake_County

Complete Streets Projects

The MPO's first Complete Streets project, SR 44 (Dixie Avenue) in Leesburg, is currently under construction phase while a study of US 27 in Leesburg is nearing completion and design funds are being requested. The MPO and Umatilla are coordinating with FDOT to add Complete Streets elements to a SR 19 resurfacing project. Moving forward this year are studies of East Avenue in Clermont and US 301 in downtown Wildwood.

Minutes Lake~Sumter Metropolitan Planning Organization Technical Advisory Committee (TAC) Meeting

Wednesday, April 11, 2018 Regular Meeting, 1:30 p.m.

225 West Guava Street, Suite 207 Lady Lake, Florida 32159 Phone (352) 315-0170 - Fax (352) 315-0993

OPENING

Chair Melanie Peavy, called the meeting to order at 1:30 p.m.; and confirmed the meeting was properly noticed and a quorum was present.

Members Present

Melanie Peavy, Chair City of Wildwood
C.T. Eagle Vice-Chair Town of Lady Lake
Melving Isaac Lake County
Blair Bean Sumter County

Jackey Jackson Sumter County Transit

Denise Lee City of Bushnell
Dale Bogle City of Fruitland Park
DC Maudlin City of Leesburg
Dolly Miller City of Mascotte
Vince Sandersfeld City of Mount Dora
Antonio Fabre City of Tavares
Helen LaValley Lake County Schools

Members Absent

Jill BrownLake County/TransitStephen CrossTown of AstatulaJohn KruseCity of ClermontTom CarrinoCity of EustisJoyce HeffingtonCity of MinneolaAaron MercerCity of Umatilla

Staff Present

Mike Woods Interim Executive Director/Multimodal Project Manager

Doris LeMay Executive Assistant Francis Franco GIS Manager

Brian Hutt TMS Project Manager

Others Present

Kayleen Hamilton FDOT

I. REPORTS – Included in Agenda Package

- **A.** Florida Department of Transportation
- **B.** Florida's Turnpike Enterprise
- **C.** Central Florida Expressway Authority (CFX)
- **D**. Sumter County
- **E**. Lake County
- **F.** Project Report
- **G.** Committee Member and Staff Reports Mike Woods provided various updates.

II. AGENDA UPDATE

None

III. COMMENTS FROM THE GENERAL PUBLIC ON ANY AGENDA ITEMS

Consent Agenda Item B Amendment to FYs 2017/18-2021/22 Transportation Improvement Program (TIP) – Add two more projects per FDOT

Motion was made by Vince Sandersfeld to accept the Two TIP Updates being added to the Consent Agenda, seconded by C.T. Eagle – **motion passed 11-0.**

IV. CONSENT AGENDA

- A. Approval of February 14, 2018 Meeting Minutes
- B. Recommendation to Amend FYs 2017/18 -2021/22 Transportation Improvement Program (TIP)
- C. Recommendation to Approve the Draft Unified Planning Work Program for FYs 2018/19 2019/20

Mike Woods provided a brief update of Items A through C, discussion continued. **Motion** was made by Dolly Miller to approve Items A through C of the Consent Agenda, seconded by C.T. Eagle – **motion passed 11-0.**

DC Maudlin arrived at this time (12 voting members)

V. ACTION ITEMS

A. Recommendation to Approve the Public Involvement Plan (PIP), and Close the 45 day public review period — Alex Trauger, Transportation Planner, HDR Engineering, Inc.

Alex Trauger, Transportation Planner, HDR Engineering Inc., presented the Public Involvement Plan.

Motion was made by DC Maudlin to recommend approval of the Public Involvement Plan and to close the 45 day public review period, seconded by Vince Sandersfeld — **motion** passed 12-0.

B. Recommendation to Approve the 2018/19 Transportation Management System Budget – Brian Hutt, TMS Project Manager, Francis Franco, GIS Manager.

Brian Hutt provided a brief overview of the 2018/19 Transportation Management System Budget.

Motion was made by C.T. Eagle to approve 2018/19 Transportation Management System Budget, seconded by DC Maudlin – **motion passed 12-0.**

C. Recommendation to Approve Draft FY 2018/19 – 2022/23 Transportation Improvement Program and Acknowledgement of Opening of Public Review Period Mike Woods provided a brief overview of the Draft FY 2018/19 – 2022/23 Transportation Program. Discussion continued.

Motion was made by Dolly Miller to approve the Draft FY 208/19 – 2022/23 Transportation Improvement Program and Acknowledgement of Opening of Public Review Period, seconded by Jackey Jackson – **motion passed 12-0.**

Recommendation to Approve Draft 2018 List of Priority Projects and Open the Public Review Period at the May 23, 2018 MPO Governing Board Meeting.
 Mike Woods provided a brief overview of the Draft 2018 List of Priority Projects. Suggestion was made by Blair Bean to move Number 1 to Construction Phase table and move Number

Motion was made by Denise Lee to Approve Draft 2018 List of Priority Projects with suggestions and Open the Public Review Period at the May 23, 2018 MPO Governing Board Meeting, seconded by DC Maudlin – **motion passed 12-0.**

VI. DISCUSSION ITEMS

A. Transportation Management System (TMS) Report Brian Hutt provided a brief overview of the TMS Report.

14 to Number 1 on Design table. Discussion continued.

B. FDOT Performance MeasuresMike Woods provided a brief update on FDOT Performance Measures.

VII. INFORMATION ONLY

- **A. New Interim Approval of RRFBs -** Mike Woods provided overview
- B. CFMPOA LRTP Executive Summary Mike Woods provided overview
- C. **TOP 25 Unsignalized Intersections Next Steps** Mike Woods provided overview
- **D.** Connected and Autonomous Vehicles Video Brian Hutt provided overview

VIII.	ADJOURNMENT -	Motion was made by Denise to adjourned at 2:29 p.m.	n meeting, seconded by C.T. Eagle
			Melanie Peavy, Chairman

LeMay, Doris

From:

Franco, Francis

Sent:

Friday, April 27, 2018 8:57 AM

To:

Woods, Michael; LeMay, Doris

Cc:

Hutt, Brian

Subject:

FW: TIP Amendment Request by Work Program [May Meeting]

FYI:

~Francis Franco, GISP | GIS Manager~ www.LakeSumterMPO.com direct call# 352-315-0170Ext.4

From: Hamilton, Kayleen [mailto:Kayleen.Hamilton@dot.state.fl.us]

Sent: Thursday, April 26, 2018 2:47 PM

To: Franco, Francis <ffranco@lakesumtermpo.com> **Subject:** TIP Amendment Request by Work Program

The Florida Department of Transportation requests the following change(s) to be made to the Lake/Sumter Metropolitan Planning Organization's (MPO) Adopted Fiscal Years 2017/2018 – 2021/2022 Transportation Improvement Program (TIP) in coordination with the corresponding change(s) to the Department's Adopted Work Program. Please make sure that you put the amendment date on your cover page of the TIP document and the page of the TIP that the project is listed on.

LAKE COUNTY

Project:

FM#442776-1 Rail Crossing 622004-V in City of Tavares at Mt. Homer Road/Ardice Street/Old Mt. Dora Road

Current TIP Status:

Project phase currently is in the Fiscal Years 2017/2018 – 2021/2022 TIP.

Proposed

Delete RHP construction funds from FY 2017/2018

Explanation:

The Department has entered into discussions with the City of Tavares regarding closing the crossing, which would negate the need for upgrading crossing features. This is anticipated to increase safety by eliminating a potential point of contact between automobiles and trains.

Thank you

Kayleen Hamilton MPO Liaison Florida Department of Transportation 719 South Woodland Boulevard Deland, Florida 32720 (386) 943-5550 - office (386) 414-4639 - cell



LAKE-SUMTER METROPOLITAN PLANNING ORGANIZATION 2018/19 - 2022/23 TRANSPORTATION IMPROVEMENT PROGRAM TABLE 1

IADLE	1
Transportation	Planning

																FUNDII	IG SOURCE	ES BY YEAR	(\$000's)							
	NAME OR	FM NUMBER	PROJECT	PROJECT	LRTP	WORK	PROJECT		2018	/19			2019	9/20			202	20/21			202	1/22			2022/2	.3
COUNTY	DESIGNATION	**DOT	SEGMENT	LENGTH	NUMBER	DESCRIPTION	PHASE	State	Federal	Local	Private	State	Federal	Local	Private	State	Federal	Local	Private	State	Federal	Local	Private	State	Federal	Local Private
Lake	LAKE-SECTION 5303	4314001	LAKE-SUMTER MPO PLANNING STUDIES	0.000 mi	pg.11	PTO STUDIES	PLN	8	57	8	0	8	59	8	0	9	65	5 !	9 (0	0	0	0	0	0	0 0
Sumter	WEST SR 50	4358591	FROM SUMTER /HERNANDO COUNTY LINE TO CR33 LAKE COUNTY	19.892 mi	pg 11	CORRIDOR/SUBAREA PLANNING	PE	0	0	0	0	2,505	0	0	0	0	(0 (0 0	0	0	0	0	0	0	0 0
Sumter	SR 50	4358593	FROM HERNDO/SUMTER COUNTY LINE TO WEST OF CR 757	2.046 mi	pg. 11	PRELIMINARY ENGINEERING	ENV	0	0	0	0	2,550	0	0	0	0	(0 (0 0	0	0	0	0	0	0	0 0
Sumter	SR 50	4358594	FROM EAST OF CR 757 TO THE SUMTER/LAKE COUNTY LINE	8.585 mi	pg. 11	PRELIMINARY ENGINEERING	ENV	0	0	0	0	5,400	0	0	0	0	(0 (0 0	0	0	0	0	0	0	0 0
Lake	SR 50	4358595	FROM SUMTER/LAKE COUNTY LINE TO CR 33	4.293 mi	pg. 50	PRELIMINARY ENGINEERING	ENV	0	0	0	0	524	0	0	0	0	(0 (0 (0	0	0	0	0	0	0 0
Sumter	ITS ARCHITECTURE STUDY	4363651	COUNTYWIDE	0.000 mi	pg.12,58	ITS COMMUNICATION SYSTEM	PE	100	0	100	0	0	0	0	0	0	(0 (0 0	0	0	0	0	0	0	0 0
Lake	LAKE SUMTER URBAN AREA FY 2018/2019-2019/2020 UPWP	4393292		0.000 mi	N/A	TRANSPORTATION PLANNING	PLN	0	560	0	0	0	569	0	0	0	(0 (0 0	0	0	0	0	0	0	0 0
Lake	LAKE SUMTER URBAN AREA FY 2020/2021-2021/2022 UPWP	4393293		0.000 mi	N/A	TRANSPORTATION PLANNING	PLN	0	0	0	0	0	0	0	0	0	569	9 (0 (0	569	0	0	0	0	0 0
Lake	LAKE-SUMTER MPO PLANNING STUDIES	4408011		0.000 mi	N/A	PTO STUDIES	PLN	0	0	0	0	0	0	0	0	0	(0 (0 (10	71	10	0	27	214	27 0

LAKE-SUMTER METROPOLITAN PLANNING ORGANIZATION 2018/19 - 2022/23 TRANSPORTATION IMPROVEMENT PROGRAM TABLE 2

						Roadway Capacity																		
															FUNDIN		S BY YEAR	(\$000's)	<u> </u>			<u> </u>		
	NAME OR	FM NUMBER	PROJECT	PROJECT	LRTP	WORK	PROJECT		2018				2019			2020				2021/2			2022/23	
COUNTY	DESIGNATION	**DOT	SEGMENT	LENGTH	NUMBER	DESCRIPTION	PHASE	State	Federal	Local	Private	State	Federal	Local Private	State	Federal	Local	Private	State F	ederal	Local Private	State Fe	deral Lo	ocal Private
Lake	SR 46 / US 441	2382752	FROM W OF US 441 TO E OF VISTA VIEW LANE	1.185 mi	pg.11	ADD LANES & RECONSTRUCT	CST	1,232	0	0	0	75	0	0	0 0	0	0	(0	0	0	0 0	0	0 0
							ROW	1,142	0	0	0	0	0	0	0 0	0	0	(0	0	0	0	0	0 0
Lake	SR 46	2382753	FROM EAST OF VISTA VIEW LANE TO EAST OF ROUND LAKE ROAD	1.042 mi	pg.7,11	ADD LANES & RECONSTRUCT	CST	158	0	0	0	36	0	0	0 0	0	0	(0	0	0	0 0	0	0 0
Lake	SR 429/46 (WEKIVA PKWY)	2382757	FROM W OF OLD MCDONALD RD TO E OF WEKIVA RIVER RD	4.924 mi	pg.11	NEW ROAD CONSTRUCTION	DSB	56	1,745	0	0	187	0	0	0 0	0	0	(0	0	0	0 0	0	0 0
							ROW	50	3,000	0	0	1,558	493	0	0 0	0	0	(0 0	0	0	0 0	0	0 0
Lake	CR 46A REALIGNMENT	2382758	FROM SR 46 TO NORTH OF ARUNDEL WAY	00.00 mi	pg.11	NEW ROAD CONSTRUCTION	CST	0	0	0	0	0	181	0	0 0	0	0	(0 0	0	0	0 0	0	0 0
Lake	SR 500 (US 441)	2383955	FROM LAKE ELLA RD TO AVENIDA CENTRAL	4.157 mi	pg.11	ADD LANES & RECONSTRUCT	CST	0	0	0	0	10,895	27,507	0	0 0	0	0	0	0	0	0	0 0	0	0 0
Lake	SR 25 (US 27)	2384221	FROM BOGGY MARSH RD TO LAKE LOUISA RD	6.686 mi	pg.11	ADD LANES & RECONSTRUCT	INC	990	0	0	0	0	0	0	0 0	0	0	0	0	0	0	0 0	0	0 0
Lake	SR 500 (US 441)	4293561	FROM SR 44 TO NORTH OF SR 46	2.387 mi	pg.11	ADD LANES & REHABILITATE PVMNT	ROW	0	0	0	0	1,135	0	0	0 585	0	0	0	300	0	0	0 279	0	0 0
Sumter	SR 35 (US 301)	4301321	FROM C-470 N TO SR 44	7.702 mi	pg.11	ADD LANES & REHABILITATE PVMNT	PE	0	0	0	0	0	0	0	0 5,966	0	0	0	0	0	0	0 0	0	0 0
Sumter	C-478	4344031	FROM US 301 TO SR 471	3.309 mi	pg.11	WIDEN/RESURFACE EXIST LANES	CST	1,710	0	646	0	0	0	0	0 0	0	0	(0	0	0	0 0	0	0 0
Sumter	C-470	4349121	FROM CR 527 TO SR 91 (TURNPIKE)	9.019 mi	pg.11	ADD LANES & REHABILITATE PVMNT	PE	0	0	0	0	0	0	0	0 0	5,145	0	(0	0	0	0 0	0	0 0
Lake	FLORIDA'S TURNPIKE	4357851	FROM ORANGE/LAKE C/L TO MINNEOLA (274-279.14) 4TO8LNS W/EX	5.137 mi	pg.11	ADD LANES & RECONSTRUCT	CST	0	0	0	0	0	0	0	0 129,908	0	0	(900	0	0	0	0	0 0
			· · ·				ENV	1,260	0	0	0	0	0	0	0 0	0	0	(0	0	0	0 0	0	0 0
							PE	1,800	0	0	0	0	0	0	0 0	0	0	(0	0	0	0 0	0	0 0
							ROW	1,530	0	0	0	0	0	0	0 0	0	0	(0	0	0	0 0	0	0 0
							RRU	0	0	0	0	20	0	0	0 0	0	0	(0	0	0	0 0	0	0 0
Lake	FLORIDA'S TURNPIKE	4357861	FROM MINNEOLA INTCHG TO LEESBURG NORTH INTCHG (MP279-289.3)(4-6)	10.327 mi	pg.11	ADD LANES & RECONSTRUCT	CST	0	0	0	0	0	0	0	0 0	0	0	(0	0	0	285,436	0	0 0
							ENV	1,060	0	0	0	0	0	0	0 0	0	0	(0	0	0	0 0	0	0 0
							PE	22,237	0	0	0	0	0	0	0 0	0	0	(0	0	0	0 0	0	0 0
							ROW	0	0	0	0	0	0	0	0 3,465	0	0	(0	0	0	0 0	0	0 0
							RRU	0	0	0	0	0	0	0	0 0	0	0	(2,450	0	0	0 0	0	0 0
Lake	FLORIDA'S TURNPIKE	4357871	FROM LEESBURG NORTH INTCHG TO LAKE/SUMTER C/L(MP289.3-297.9)(4-8)	8.549 mi	pg.11	ADD LANES & RECONSTRUCT	ENV	0	0	0	0	0	0	0	0 1,060	0	0	(0	0	0	0 0	0	0 0
			<u> </u>			•	PE	0	0	0	0	18,133	0	0	0 0	0	0	(0	0	0	0 0	0	0 0
							ROW	0	0	0	0	0	0	0	0 0	0	0	(3,119	0	0	0 0	0	0 0
Sumter	FLORIDA'S TURNPIKE	4357881	FROM LAKE/ SUMTER C/L TO CR 468 INTCHG (MP297.9-301.4)(4T06)	3.436 mi	pg.11	ADD LANES & RECONSTRUCT	ENV	0	0	0	0	0	0	0	0 75	0	0	(0 0	0	0	0 0	0	0 0
		•	, , ,			•	PE	0	0	0	0	6,222	0	0	0 0	0	0	(0 0	0	0	0 0	0	0 0
							ROW	0	0	0	0	0	0	0	0 0	0	0		1.334	0	0	0 0	0	0 0
Sumter	FLORIDA'S TURNPIKE	4357891	FROM CR468 INTCHG TO I-75 INTCHG (MP 301.4 - 308.9)(4 TO 6)	7.234 mi	pg.11	ADD LANES & RECONSTRUCT	ENV	0	0	0	0	0	0	0	0 0	0	0		1,525	0	0	0 0	0	0 0
		-	·				PE	0	0	0	0	0	0	0	0 11,239	0	0	(0	0	0	0 0	0	0 0
							ROW	0	0	0	0	0	0	0	0 0	0	0		0	0	0	0 2,335	0	0 0
Lake	SR-33	4361271	AT CR 561	0.401 mi	pg.11	ADD LEFT TURN LANE(S)	CST	1,064	0	0	0	0	0	0	0 0	0	0	0	0	0	0	0 0	0	0 0

LAKE-SUMTER METROPOLITAN PLANNING ORGANIZATION 2018/19 - 2022/23 TRANSPORTATION IMPROVEMENT PROGRAM TABLE 3

	2010/13 - 2022/23
T	RANSPORTATION IMPROVEMENT PROGRAM
	TABLE 3
	Operations and Management

															FUNDI	IG SOURCE	S BY YEAR	(\$000's)						
	NAME OR	FM NUMBER	PROJECT	PROJECT	LRTP	WORK	PROJECT		2018/19	9		20	19/20			202	20/21			2021/22			2022/23	
COUNTY	DESIGNATION	**DOT	SEGMENT	LENGTH	NUMBER	DESCRIPTION	PHASE	State	Federal	Local Priv	vate	State Federal	Local	Private	State	Federal	Local	Private	State Fede	ral Loca	al Private	State	Federal Loca	al Private
Lake	TRAFFIC ENGINEERING CONTRACTS	4130193	LAKE COUNTY	0.000 mi	pg.11	TRAFFIC SIGNALS	OPS	308	0	0	0	308	0 0	0	0	0	0	0	0	0	0 (0	0	0 0
Sumter	TRAFFIC ENGINEERING CONTRACTS	4130198	SUMTER COUNTY	0.000 mi	pg.11	TRAFFIC SIGNALS	OPS	63	0	0	0	63	0 0	0	0	0	0	0	0	0	0 (0	0	0 0
Lake	RESERVE BOX-VILLAGES	4273051	(LAKE/SUMTER) OPERATION & SAFETY IMPROVEMENTS	0.000 mi	pg.11	FUNDING ACTION	CST	0	0	417	0	0	0 0	0	0	0	0	0	0	0	0 (0	0	0 0
Lake	CR 455	4361501	AT OLD HIGHWAY 50 EAST	0.001 mi	pg.11	TRAFFIC SIGNALS	CST	0	308	0	0	0	0 0	0	0	0	0	0	0	0	0 (0	0	0 0
Sumter	SR 44	4373291	WEST OF US 301	0.445 mi	pg.11	TRAFFIC OPS IMPROVEMENT	CST	71	0	0	0	910	0 0	0	0	0	0	0	0	0	0 (0	0	0 0
Lake	HANCOCK ROAD	4374861	AT NORTH RIDGE BOULEVARD	0.070 mi	pg.11	TRAFFIC SIGNALS	CST	0	349	0	0	0 (0 0	0	0	0	0	0	0	0	0 (0	0	0 0
Sumter	I-75 (SR 93)	4385623	AT SUMTER COUNTY SOUTHBOUND REST AREA	0.439 mi	pg.11	REST AREA	CST	0	0	0	0	0	0 0	0	18,473	0	0	0	0	0	0 (0	0	0 0
Lake	CITRUS TOWER BOULEVARD	4394151	AT MOHAWK ROAD	0.026 mi	pg.11	TRAFFIC SIGNALS	CST	0	0	0	0	0 24	7 0	0	0	0	0	0	0	0	0 (0	0	0 0

LAKE-SUMTER METROPOLITAN PLANNING ORGANIZATION 2018/19 - 2022/23 TRANSPORTATION IMPROVEMENT PROGRAM TABLE 4A

Safety - Resurfacing

																FUNDING	SOURCES E	BY YEAR (\$	\$000's)							
	NAME OR	FM NUMBER	PROJECT	PROJECT	LRTP	WORK	PROJECT		2018/	19			2019/20	0			2020/2	11			2021/	22		/ /	2022/23	
COUNTY	DESIGNATION	**DOT	SEGMENT	LENGTH	NUMBER	DESCRIPTION	PHASE	State	Federal	Local	Private	State I	ederal	Local P	ivate	State	Federal	Local	Private	State	Federal	Local	Private	State F	Federal L	Local Private
Sumter	WEST STREET	4354931	FROM SR 48 TO CR 476	0.753 mi	pg.10,11	RESURFACING	CST	0	0	0	0	99	0	99	0	0	0	0	0	0	0	0	0	0	0	0 0
Lake	FLORIDA'S TURNPIKE	4371672	MAINLINE FROM MP 284.4 TO 285.5	1.000 mi	pg.10,11	NEW ROAD CONSTRUCTION	CST	1,961	0	0	0	0	0	0	0	0	0	0	0	0	0	0	0	0	0	0 0
Lake	SR 25/US 27	4373271	FROM OBRIEN ROAD TO ARLINGTON RIDGE (S OF CR 48)	8.182 mi	pg.10,11	RESURFACING	CST	8,554	2,585	0	0	0	0	0	0	0	0	0	0	0	0	0	0	0	0	0 0
Lake	SR 44	4373481	FROM 1900' WEST OF CR 437 TO VOLUSIA COUNTY LINE	16.11 mi	pg.10,11	RESURFACING	CST	0	11,113	0	0	0	0	0	0	0	0	0	0	0	0	0	0	0	0	0 0
Lake	SR 19/S CENTRAL AVE	4379381	FROM N OF CR 450A TO S OF CR 450/W OCALA STREET	1.090 mi	pg.10,11	RESURFACING	CST	0	0	0	0	2,215	0	0	0	0	0	0	0	0	0	0	0	0	0	0 0
Lake	SR 19 (BAY STREET)	4391381	FROM W NORTON AVE TO LAKE SAUNDERS DR	1.699 mi	pg. 10, 11	RESURFACING	CST	0	0	0	0	4,367	0	0	0	0	0	0	0	0	0	0	0	0	0	0 0
Lake	SR 25	4391391	FROM ARLINGTON RIDGE BLVD TO CR 33	1.633 mi	pg. 10, 11	RESURFACING	CST	0	0	0	0	3,422	342	0	0	0	0	0	0	0	0	0	0	0	0	0 0
Sumter	C-478	4392231	FROM SR 471 TO CENTER HILL CITY LIMITS	5.568 mi	pg. 10, 11	RESURFACING	CST	0	0	0	0	0	0	0	0	1,700	0	0	0	0	0	0	0	0	0	0 0
Lake	FLORIDA'S TURNPIKE	4402941	FROM MP 279.0 TO MP 287.7	8.700 mi	pg. 10, 11	RESURFACING	CST	0	0	0	0	21,703	0	0	0	0	0	0	0	0	0	0	0	0	0	0 0
	-						PE	2,146	0	0	0	0	0	0	0	0	0	0	0	0	0	0	0	0	0	0 0
Lake	FLORIDA'S TURNPIKE	4402951	LAKE COUNTY MP 288.7-297.9 SOUTHBOUND ONLY	9.376 mi	pg. 10, 11	RESURFACING	CST	0	0	0	0	0	0	0	0	14,884	0	0	0	0	0	0	0	0	0	0 0
							PE	0	0	0	0	1.437	0	0	0	0	0	0	0	0	0	0	0	0	0	0 0

LAKE-SUMTER METROPOLITAN PLANNING ORGANIZATION 2018/19 - 2022/23 TRANSPORTATION IMPROVEMENT PROGRAM TABLE 4B Safety - Lighting



																FUNDIN	G SOURCES	BY YEAR (\$	000's)								
	NAME OR	FM NUMBER	PROJECT	PROJECT	LRTP	WORK	PROJECT		2018	/19			2019/20				2020	/21			2021	122			20	2/23	
COUNTY	DESIGNATION	**DOT	SEGMENT	LENGTH	NUMBER	DESCRIPTION	PHASE	State	Federal	Local	Private	State	Federal	Local P	rivate	State	Federal	Local	Private	State	Federal	Local	Private	State	Federal	Local	Private
Lake	LIGHTING AGREEMENTS	4136151		0.000 mi	pg.11,22,23,24	LIGHTING	MNT	337	0	0	0	347	0	0	0	357	0	0	0	368	0	0	0	379	1	0	0
Sumter	LIGHTING AGREEMENTS	4136152		0.000 mi	pg.11,22,23,24	LIGHTING	MNT	37	0	0	0	38	0	0	0	39	0	0	0	41	0	0	0	42		0	0
Lake	LAKESHORE DRIVE	4397011	FROM HULL DRIVE TO HARDER ROAD/LAKE SUSAN COURT	0.800 mi	pg. 11,22,23,24	SAFETY PROJECT	CST	0	0	0	0	0	503	0	0	0	0	0	0	0	0	0	0	0	/	0	0
Lake	LAKE LOUISA ROAD	4397021	FROM NW OF GLEASON WAY TO SOUTH OF HAMMOCK RIDGE ROAD	3.290 mi	pg. 11, 22, 23, 24	SAFETY PROJECT	CST	0	0	0	0	0	344	0	0	0	0	0	0	0	0	0	0	0	1 1	0	0
Sumter	CR 478	4399121	FROM US 301 TO CR 734	9.260 mi	pg. 11, 22, 23, 24	SAFETY PROJECT	CST	(0	0	0	0	993	0	0	0	0	0	0	0	0	0	0	0	/	0	0

LAKE-SUMTER METROPOLITAN PLANNING ORGANIZATION
2018/19 - 2022/23
TRANSPORTATION IMPROVEMENT PROGRAM
TABLE 4C
Safety - Guardraii

																FUNDING SOUR	CES BY YE	R (\$000's)								
	NAME OR	FM NUMBER	PROJECT	PROJECT	LRTP	WORK	PROJECT		201	8/19			2019/	/20			020/21			20	21/22			2022	2/23	
COUNTY	DESIGNATION	**DOT	SEGMENT	LENGTH	NUMBER	DESCRIPTION	PHASE	State	Federal	Local	Private	State F	ederal	Local	Private	State Federa	I Loca	Private	State	e Federal	Local	Private	State	Federal	Local	rivate
Lake	FLORIDA'S TURNPIKE	4402942	FROM MP 279.0 TO MP 287.7	8.700 mi	pg.10	GUARDRAIL	CST	0	0	0	0	1,435	0	0	0	0	0	0	0	0	0 0	0	0	0	0	0
Lake	FLORIDA'S TURNPIKE	4402952	MAINLINE LAKE CNTY MP288.7-297.7 S/B ONLY	9.376 mi	pg. 10	GUARDRAIL	CST	0	0	0	0	0	0	0	0	513	0	0	0	0	0 0	0	0	0	0	0
•							PDE	400	0	0	0	0	0	0	0	0	0	0	0	0	0 0	0	0	0	0	0

LAKE~SUMTER METROPOLITAN PLANNING ORGANIZATION 2018/19 - 2022/23

2018/19 - 2022/23
TRANSPORTATION IMPROVEMENT PROGRAM
TABLE 4D

Safety - Signing and Pavement Markings

															FUN	DING SOURC	ES BY YEAR	(\$000's)								
	NAME OR	FM NUMBER	PROJECT	PROJECT	LRTP	WORK	PROJECT		2018	/19			2019/20			2	20/21			202	1/22			2022	/23	
COUNTY	DESIGNATION	**DOT	SEGMENT	LENGTH	NUMBER	DESCRIPTION	PHASE	State	Federal	Local Pri	vate	State Fed	eral Loc	al Private	State	Federal	Local	Private	State	Federal	Local	Private	State	Federal	Local Pri	vate
Sumter	FLORIDA'S TURNPIKE	4061103	THERMOPLASTIC FOR I-75/TPK INTCHG MODIF. (NORTHERN TERMINUS) (MP309)	0.270 mi	pg. 10	SIGNING/PAVEMENT MARKINGS	CST	367	0	0	0	0	0	0	0	0	0 0	0	0	0	0	0	0	0	0	0
Lake	CR 473	4374851	FROM TREADWAY SCHOOL ROAD TO CR 44	2.034 mi	pg.10	PAVE SHOULDERS	CST	0	558	0	0	0	0	0	0	0	0 0	0	0	0	0	0	0	0	0	0
Sumter	C-462	4376041	FROM 1,200 FEET EAST OF NORTH EAST 15th DRIVE TO 500 FEET NORTH OF COUNTY ROAD 228	0.359 mi	pg. 10	PAVE SHOULDERS	CST	0	570	0	0	0	0	0	0	0	0 0	0	0	0	0	0	0	0	0	0

LAKE-SUMTER METROPOLITAN PLANNING ORGANIZATION 2018/19 - 2022/23 TRANSPORTATION IMPROVEMENT PROGRAM TABLE 5A

Maintenance Bridges

																FUNDING:	SOURCES I	BY YEAR (\$0	00's)								
	NAME OR	FM NUMBER	PROJECT	PROJECT	LRTP	WORK	PROJECT																				
COUNTY	DESIGNATION	**DOT	SEGMENT	LENGTH	NUMBER	DESCRIPTION	PHASE	State	Federal	Local	Private	State Fe	deral	Local Pri	/ate	State F	ederal	Local	Private	State	Federal	Local	Private	State	Federal	Local	Private
Lake	SR 19	2383192	OVER LITTLE LAKE HARRIS BRIDGE # 110026	0.592 mi	pg.10,11	BRIDGE REPLACEMENT	DSB	0	42	0	0	0	0	0	0	0	0	0	0	0	0	0	0	0'	0') 0	0
Lake	SR 44 BRIDGE# 110063	4295561		0.099 mi	pg.10,11	BRIDGE REPLACEMENT	ROW	30	490	0	0	20	1,010	0	0	0	358	0	0	0	318	0	0	0	0	J 0	0
	·	•				-	CST	0	0	0	0	670	29,275	0	0	0	0	0	0	0	0	0	0	0'	0	J 0	0
Lake	SR 33 BRIDGE# 110002	4338601	OVER GREEN SWAMP	0.027 mi	pg.10,11	BRIDGE REPLACEMENT	CST	1,258	1,496	0	0	0	0	0	0	0	0	0	0	0	0	0	0	0	0	J 0	0

LAKE~SUMTER METROPOLITAN PLANNING ORGANIZATION 2018/19 - 2022/23 TRANSPORTATION IMPROVEMENT PROGRAM TABLE 5C

Maintenance Landscapin

																FUNDI	NG SOURCES	S BY YEAR (\$000's)								/
	NAME OR	FM NUMBER	PROJECT	PROJECT	LRTP	WORK	PROJECT		20	18/19			201	9/20			2020	0/21			2021/2	22			2022	2/23	
COUNTY	DESIGNATION	**DOT	SEGMENT	LENGTH	NUMBER	DESCRIPTION	PHASE	State	Federal	Local	Private	State	Federal	Local	Private	State	Federal	Local	Private	State	Federal	Local	Private	State	Federal	Local	Private
Lake	SR 46	4371141	FROM EAST OF VISTA VIEW LANE TO EAST OF ROUND LAKE ROAD	2.144 mi	pg.10,11	LANDSCAPING	CST	0		0	0	303	0	0	0	0	0	0	0	0	0	0	0	0	0	0	0
Lake	SR 46	4371142	FROM WEST OF US 441 TO EAST OF VISTA VIEW LANE	2.285 mi	pg.10,11	LANDSCAPING	CST	0		0	0	971	0	0	0	0	0	0	0	0	0	0	0	0	0	0	0
Lake	CR 46A	4371145	FROM SR 46 TO N OF ARUNDEL WAY	4.705 mi	pg.10,11	LANDSCAPING	CST	0		0	0	32	588	0	0	0	0	0	0	0	0	0	0	0	0	0	0
Lake	SR 46/SR 429	4371146	FROM SR 46 TO WEKIVA RIVER RD	4.924 mi	pg.10,11	LANDSCAPING	CST	0		0	0	0	0	0	0	0	0	0	0	228	2,298	0	0	0	0	0	0

LAKE-SUMTER METROPOLITAN PLANNING ORGANIZATION 2018/19 - 2022/23 TRANSPORTATION IMPROVEMENT PROGRAM

TABLE 5D

						maintenance - Routine maintenance																					
																FUNDI	NG SOURCE	ES BY YEAR	(\$000's)								
	NAME OR	FM NUMBER	PROJECT	PROJECT	LRTP	WORK	PROJECT		2018/19	9			2019	9/20			20:	20/21			202	21/22			2022/2	23	/
COUNTY	DESIGNATION	**DOT	SEGMENT	LENGTH	NUMBER	DESCRIPTION	PHASE	State	Federal	Local	Private	State	Federal	Local	Private	State	Federal	Local	Private	State	Federal	Local	Private	State	Federal	Local	Private
Lake	VEGETATION AND	2447543	AESTHETICS AREA WIDE		pg.10,11	ROUTINE MAINTENANCE	MNT	1,411	0	0	0	1,411	0	0	0	1,411	(0 (0 0	1,411	0	0	0	1,411	0	0	0
Lake	LADY LAKE	4171991	MEMORANDUM OF AGREEMENT		pg.10,11	ROUTINE MAINTENANCE	MNT	22	0	0	0	22	0	0	0	22	(0 (0 0	22	0	0	0	22	0	0	0
Lake	LAKE PRIMARY	4181061	IN-HOUSE		pg.10,11	ROUTINE MAINTENANCE	MNT	1,705	0	0	0	1,705	0	0	0	1,764	(0 (0 0	1,764	0	0	0	1,764	0	0	0
Sumter	SUMTER PRIMARY	4181111	IN-HOUSE	0.000 mi	pg.10,11	ROUTINE MAINTENANCE	MNT	355	0	0	0	355	0	0	0	362	(0 (0 0	362	0	0	0	362	0	0	0
Lake	CITY OF LEESBURG MOA	4231131			pg.10,11	ROUTINE MAINTENANCE	MNT	12	0	0	0	12	0	0	0	12	(0 (0 0	12	0	0	0	12	0	0	0
Lake	MOA W/ MASCOTTE	4237901			pg.10,11	ROUTINE MAINTENANCE	MNT	8	0	0	0	8	0	0	0	8	(0 (0 0	8	0	0	0	8	0	0	0
Sumter	MOA W/WILDWOOD	4271941		0.000 mi	pg.10,11	ROUTINE MAINTENANCE	MNT	14	0	0	0	14	0	0	0	14	(0 (0 0	14	0	0	0	14	0	0	0
Lake	ASPHALT REPAIR	4291571			pg.10,11	ROUTINE MAINTENANCE	MNT	345	0	0	0	0	0	0	0	0	(0 (0 0	0	0	0	0	0	0	0	0
Lake	DRAINAGE REPAIR	4291762			pg.10,11	ROUTINE MAINTENANCE	MNT	614	0	0	0	0	0	0	0	0	(0 (0 0	0	0	0	0	0	0	0	0
Lake	UNPAVED SHOULDER	4291801	REPAIR		pg.10,11	ROUTINE MAINTENANCE	MNT	878	0	0	0	0	0	0	0	0	(0 (0 0	0	0	0	0	0	0	0	0

LAKE-SUMTER METROPOLITAN PLANNING ORGANIZATION 2018/19 - 2022/23

TRANSPORTATION IMPROVEMENT PROGRAM
TABLE 5E

I ABLE 3E Maintenance • Miscellane

															FUNDI	NG SOURCES E	3Y YEAR (\$00	00's)						
		NAME OR	FM NUMBER	PROJECT	PROJECT	LRTP	WORK	PROJECT		2018/19			2019/2	0		2020/2	1			2021/22			2022/23	5
CO	UNTY	DESIGNATION	**DOT	SEGMENT	LENGTH	NUMBER	DESCRIPTION	PHASE	State	Federal I	ocal Private	e State	Federal	Local Private	State	Federal	Local		tate Fed	eral Local	Private	State F	Federal I	Local Priv
Su	umter	I-75 (SR 93) SUMTER CO REST AREA	4385622	FROM N OF SR 50 TO S OF CR 476B	0.439 mi	PG. 10, 11	REST AREA	ENV	125	0	0	0	0 0	0	0 0	0	0	0	0	0	0 0	0	0	0

LAKE~SUMTER METROPOLITAN PLANNING ORGANIZATION 2018/19 - 2022/23 TRANSPORTATION IMPROVEMENT PROGRAM TABLE 6

NAME OR FIN NUMBER
COUNTY DESIGNATION DESI



Lake	SOUTH LAKE TRAIL - PHASE 4	4358931	FROM VAN FLEET TRAIL TO VILLA CITY ROAD (CR 565)		pg.35,36	BIKE PATH/TRAIL	ROW	429	0	0	0	249	0	0	0	130	16	0	0	64	0	0	<u> </u>	0	0	0
							CST	0	0	0	0	0	0	0	0	0	0	0	0	15,708	0	0'	r	٥ ر	0	0
	SR40 TRAIL (BLACK BEAR SCENIC TRAIL)	4363601	FROM LEVY HAMMOCK RD TO SR15 (US17)	26.884 mi	pg.10,11	BIKE PATH/TRAIL	PLN	0	0	0	0	0	100	0	0	0	0	0	0	0	0	0		0	0	0
							PD&E	0	0	0	0	39	1,000	0	0	0	0	0	0	0	0	0	ſ	J 0	0	0
Lake	HIGHLAND ST	4369351	FROM S. OF CRANE AVENUE TO N. OF EAST 4TH AVE	0.994 mi	pg.11	SIDEWALK	CST	0	1,149	0	0	0	0	0	0	0	0	0	0	0	0	0	<u> </u>	0	0	0
Lake	EAST ORANGE AVENUE	4390481	FROM FRUITWOOD AVENUE TO SUNRISE LANE	0.000 mi	pg. 11	SIDEWALK	PE	0	0	0	0	0	0	0	0	0	176	0	0	0	0	0'	ſ	0	0	0
Lake	CR 473	4394931	FROM FOUNTAIN LAKE BLVD TO HAINES CREEK ROAD/TREADWAY ELEM	1.380 mi	pg. 11	SIDEWALK	CST	0	0	0	0	0	865	0	0	0	0	0	0	0	0	0	ſ	0	0	0
Lake	HANCOCK RD (LOST LAKE ELEM SCHL)	4396631	FROM SUNBURST LANE TO GREATER PINES BLV	0.839 mi	pg.11	SIDEWALK	PE	0	0	0	0	0	0	0	0	0	159	0	0	0	0	0	<u> </u>	0	0	0
Lake	LOG HOUSE RD (PINE RIDGE ELEM SCH)	4396831	FROM CR 561 TO LAKESHORE DRIVE	0.850 mi	pg.11	SIDEWALK	PE	0	0	0	0	0	0	0	0	0	97	0	0	0	0	0'	ſ	0	0	0
Lake	RADIO ROAD (TREADWAY ELEM SCH)	4396841	FROM SILVER BLUFF DR TO TREADWAY SCH RD	0.967 mi	pg.11	SIDEWALK	PE	0	0	0	0	0	0	0	0	0	188	0	0	0	0	0'	, ,	0	0	0
Lake	CR561/MONROE ST (ASTATULA ELEM SCH)	4396851	FROM TENNESSEE AVE TO CR48/FL AVE	0.376 mi	pg.11	SIDEWALK	PE	0	0	0	0	0	0	0	0	0	50	0	0	0	0	0'	1	J 0	0	0
Lake	CR44 BYPASS-(EUSTIS MIDDLE SCH)	4396861	FROM E ORANGE AVE TO CYPRESS GROVE DR	1.119 mi	pg.11	SIDEWALK	PE	0	0	0	0	0	0	0	0	0	74	0	0	0	0	0	1	0	0	0
Lake	LAKESHORE DR (PINE EDGE ELEM)	4396871	FROM CHERITH LANE TO OLEANDER DRIVE	1.231 mi	pg.11	SIDEWALK	PE	0	0	0	0	0	0	0	0	0	141	0	0	0	0	0'	1	J 0	0	0

LAKE-SUMTER METROPOLITAN PLANNING ORGANIZATION 2018/19 - 2022/23 TRANSPORTATION IMPROVEMENT PROGRAM TABLE 7 Transit and Transportation Disadvantaged

																FUNDIN	IG SOURCES	BY YEAR (\$	000's)								
	NAME OR	FM NUMBER	PROJECT	PROJECT	LRTP	WORK	PROJECT		201	8/19			2019/	20			2020)/21			2021/:	22			2022/:	23	
COUNTY	DESIGNATION	**DOT	SEGMENT	LENGTH	NUMBER	DESCRIPTION	PHASE	State	Federal	Local	Private	State	Federal	Local	Private	State	Federal	Local	Private	State	Federal	Local	Private	State	Federal	Local Pr	vate
Lake	LAKE-COUNTY CAPITAL	4143312	FIXED ROUTE GRANT SECTION 5307 PURCHASE BUSES	0.000 mi	pg.11,34	CAPITAL FOR FIXED ROUTE	CAF	9 (3,402	851	0	0	3,504	876	0	0	3,609	903	0	0	3,718	930	0	0	3,829	958	0
Lake	LAKE COUNTY	4333051	BLOCK GRANT OPERATING ASSISTANCE FOR FIXED ROUTE SERVICE SEC 5307	0.000 mi	pg.16,32,33,37,58	OPERATING FOR FIXED ROUTE	OPS	S 726	715	726	0	755	715	755	0	793	0	793	0	833	0	833	0	0	0	0	0
Lake	LAKE-FTA SEC 5311 RURAL TRANSPORTATION	4333081		0.000 mi	pg.11,34	OPERATING/ADMIN. ASSISTANCE	OPS	S (521	521	0	0	547	547	0	0	574	574	0	0	603	603	0	0	0	0	0
Sumter	SUMTER-SEC 5311 RURAL TRANSPORTATION	4333101		0.000 mi	pg.11,34	OPERATING/ADMIN. ASSISTANCE	OPS	S 0	320	320	0	0	336	336	0	0	353	353	0	0	371	371	0	0	0	0	0

LAKE-SUMTER METROPOLITAN PLANNING ORGANIZATION 2018/19 - 2022/23 TRANSPORTATION IMPROVEMENT PROGRAM TABLE 9 Airports

						Airports	FUNDING COURCES BY WEAR (ASSAUL)																	
															FUNDI	IG SOURCES B'	Y YEAR (\$000's)							
	NAME OR	FM NUMBER	PROJECT	PROJECT	LRTP	WORK	PROJECT		2018	/19		20	19/20			2020/21			2	21/22			2022/2	23
COUNTY	DESIGNATION	**DOT	SEGMENT	LENGTH	NUMBER	DESCRIPTION	PHASE	State	Federal	Local Priv	ate S	State Federal	Local	Private	State	Federal	Local Priva	te Stat	e Federal	Local	Private	State	Federal	Local Private
Lake	LAKE-UMATILLA	4316201	DESIGN PARALLEL TAXIWAY S OUTH	0.000 mi	pg.10,11	AVIATION CAPACITY PROJECT	CAP		0	0	0	0	0 0	0	0	0	0	0	0	0 (0	480	0	120 0
Lake	LAKE-UMATILLA	4316221	LAKE-UMATILLA EA FOR RW I-19 EXTENSION	0.000 mi	pg.10,11	AVIATION CAPACITY PROJECT	CAP	12	135	3	0	0	0 0	0	0	0	0	0	0	0 0	0	0	0	0 0
Lake	LAKE-UMATILLA	4316241	CONSTRUCT PARALLEL TAXIWA Y SOUTH	0.000 mi	pg.10,11	AVIATION CAPACITY PROJECT	CAP	(0	0	0	0	0 0	0	0	0	0	0	40 45	0 10	0	0	0	0 0
Lake	LAKE-UMATILLA	4316251	CONSTRUCT TERMINAL AREA A PRON	0.000 mi	pg.10,11	AVIATION CAPACITY PROJECT	CAP		0	0	0	0	0 0	0	0	0	0	0	400	0 100	0	0	0	0 0
Lake	LAKE-UMATILLA	4353161	MUNI AIRPORT IMPROVEMENT PROJECT	0.000 mi	pg.18,19	AVIATION SAFETY PROJECT	CAP	(0	0	0	12 13	5 3	0	120	1,350	30	0	0	0 0	0	0	0	0 0
Lake	LAKE-LEESBURG INTL	4384471	INSTALL AIRFIELD GUIDANCE SIGNS	0.000 mi	pg.10,11	AVIATION PRESERVATION PROJECT	CAP	(0	0	0	0	0 0	0	88	1,575	88	0	0	0 (0	0	0	0 0
Lake	LAKE-LEESBURG INTL	4384481	WILCO DRIVE IMPROVEMENTS	0.000 mi	pg.10,11	AVIATION REVENUE/OPERATIONAL	CAP	(0	0	0	200	0 50	0	0	0	0	0	0	0 0	0	0	0	0 0
Lake	LAKE-LEESBURG INTL	4384491	CONSTRUCT HANGAR	0.000 mi	pg.10,11	AVIATION REVENUE/OPERATIONAL	CAP		0	0	0	0	0 0	0	500	0	500	0	0	0 (0	0	0	0 0
Lake	LAKE-LEESBURG INTL	4384511	CONSTRUCT AIRPORT MAINTENANCE FACILITY	0.000 mi	pg.10,11	AVIATION REVENUE/OPERATIONAL	CAP	800	0	200	0	0	0 0	0	0	0	0	0	0	0 (0	0	0	0 0
Lake	LAKE-UMATILLA	4384961	CONSTRUCT HANGARS	0.000 mi	pg.10,11	AVIATION REVENUE/OPERATIONAL	CAP	148	0	37	0	0	0 0	0	0	0	0	0	0	0 0	0	0	0	0 0
Lake	LAKE-UMATILLA	4384971	ACQUIRE CENTRAL TERMINAL AREA LAND	0.000 mi	pg.10,11	AVIATION SAFETY PROJECT	CAP	13	144	4	0	0	0 0	0	0	0	0	0	0	0 (0	0	0	0 0
Lake	LAKE-LEESBURG INTL	4407751	PAVEMENT REHABILITATION	0.000 mi	pg.10,11	AVIATION PRESERVATION PROJECT	CAP	360	0	90	0	360 4,05	0 90	0	0	0	0	0	0	0 (0	0	0	0 0
Lake	LAKE-LEESBURG INTL	4407761	AIRFIELD IMPROVEMENTS	0.000 mi	pg.10,11	AVIATION PRESERVATION PROJECT	CAP	(0	0	0	0	0 0	0	0	0	0	0	240 2,70	0 60	0	0	0	0 0
Lake	LAKE-LEESBURG INTL	4407771	APRON EXPANSION	0.000 mi	pg.10,11	AVIATION PRESERVATION PROJECT	CAP		0	0	0	0	0 0	0	0	0	0	0	0	0 0	0	320	0	80 0

VARIANCE	REPORT	2018	/19 -	2022	/23
----------	--------	------	-------	------	-----

ADD/		DOLDWAY	FDOM	TO.	H (DD OVE) (DVE
DROP	FM NUMBER	ROADWAY	FROM	то	IMPROVEMENT
Add	4363651	ITS ARCHITECTURE STUDY	COUNTYWIDE		ITS COMMUNICATION SYSTEM
Add	4273051	RESERVE BOX-VILLAGES	(LAKE/SUMTER) OPERATION &	SAFETY IMPROVEMENTS	FUNDING ACTION
Add	4291571	ASPHALT REPAIR			ROUTINE MAINTENANCE
rop	4393291	LAKE URBAN AREA FY 2016/17-2017/18			TRANSPORTATION PLANNING
rop	2404182	SR 48	FROM E OF I-75 RAMPS	TO C-475 (MAIN ST)	ADD LANES & REHABILITATE PVMNT
rop	2426263	SR 93 (I-75)	FROM C-470	TO SR 91 (FLORIDA TURNPIKE)	ADD LANES & REHABILITATE PVMNT
rop	4301881	US 301	AT SR 44	,	ADD TURN LANE(S)
ор	4383271	NATURAL DISASTER LAKE COUNTYWIDE EMERGENCY SIGN REPAIR			EMERGENCY OPERATIONS
ор	4383273	NATURAL DISASTER LAKE OFF STATE ON FED EMERGENCY SIGN REPAIR			EMERGENCY OPERATIONS
ор	4383274	NATURAL DISASTER LAKE OFF STATE OFF FED EMERGENCY SIGN REPAIR			EMERGENCY OPERATIONS
ор	4383371	NATURAL DISASTER SUMTER COUNTYWIDE			EMERGENCY OPERATIONS
ор	4383381	NATURAL DISASTER SUMTER COUNTYWIDE EMERGENCY SIGN REPAIR			EMERGENCY OPERATIONS
ор	4383383	NATURAL DISASTER SUMTER OFF STATE ON FED EMERGENCY SIGN REPAIR			EMERGENCY OPERATIONS
rop	4383384	NATURAL DISASTER SUMTER OFF STATE OFF FED EMERGENCY SIGN REPAIR			EMERGENCY OPERATIONS
rop	4383385	NATURAL DISASTER SUMTER INTERSTATE EMERGENCY SIGN REPAIR			EMERGENCY OPERATIONS
rop	4404591	LEESBURG OPERATIONS COMPLEX			FIXED CAPITAL OUTLAY
rop	4404611	LEESBURG OPERATIONS COMPLEX			FIXED CAPITAL OUTLAY
)rop	4336701	CR 673	FROM US 301	TO 1-75	RESURFACING
)rop	4344071	SR 25 (US 27)	FROM CR 561	TO N OF O'BRIEN RD	RESURFACING
)rop	4354951	BATTLEFIELD PKWY	FROM CR 476	TO SR 48	RESURFACING
)rop	4356621	SR 471	FROM S OF UNNAMED CANAL	TO S OF LITTLE WITHLACOOCHEE RIVER	RESURFACING
)rop	4379881	FLORIDA'S TURNPIKE	FROM 287.761FROM 287.761 TO 288.748 (NB&SB)	FROM 288.748 TO 297.87 (NB)	RESURFACING
)rop	4370561	SR25 (US 27)	FROM US 192	TO GREATER GROVES/GOLDEN EAGLE	LIGHTING
)rop	4398861	LIGHTING BUNDLE A	LAKE COUNTY PEDESTRIAN LIGHTING BUNDLE A		LIGHTING
)rop	4379883	FLORIDA'S TURNPIKE	FROM MP 287.761	TO MP 297.87	GUARDRAIL
)rop	4361491	CR 475	NORTH FROM SR 44	TO MARION COUNTY LINE	PAVE SHOULDERS
)rop	4361511	CR 470	FROM CR 424	TO WILDERNESS DRIVE	PAVE SHOULDERS
)rop	4361851	CR 575	FROM W CR 476	TO W CR 48	PAVE SHOULDERS
Orop	4363561	SR 19	FROM 0.230 MILES N BULLDOG WAY	TO CR 445 AND CR 445A	SIGNING/PAVEMENT MARKINGS
Orop	4427761	RAIL CROSSING 622004-V in City of Tavares	AT Mt. Homer Road/Ardice Street/Old Mt. Dora Road		RAIL CROSSING IMPROVEMENTS
Orop	4427771	RAIL CROSSING 622007-R in City of Eustis	AT Mt. Homer Road/Ardice Street/Old Mt. Dora Road	in City of Eustis	RAILROAD CROSSING
)rop	4392711	SR 471	OVER WITHLACOOCHEE RIVER - BRIDGE # 180023		BRIDGE-REPAIR/REHABILITATION
rop	4371491	SR 500 (US 441)	FROM N OF DR MARTIN LUTHER KING BLVD	TO EAGLES NEST DR	LANDSCAPING
)rop	4378591	I-75	AT CR 470 INTERCHANGE		LANDSCAPING
rop	4143311	FIXED ROUTE GRANT SECTION 5307	LAKE-COUNTY CAPITAL FIXED ROUTE GRANT SECTION 5307	TO PURCHASE BUSES	CAPITAL FOR FIXED ROUTE
)rop	4388671	LAKE-SEC 5339	CAPITAL IMPROVEMENTS PROJECT	FOR FIXED ROUTE	CAPITAL FOR FIXED ROUTE
)rop	4406061	GOLDEN ISLE DR	CROSSING #621818-L		RAIL SAFETY PROJECT
)rop	4335301	LAKE-UMATILLA	MUNI T-HANGAR		AVIATION REVENUE/OPERATIONAL
)rop	4387751	LAKE-LEESBURG INTL	LAND ACQUISITION		AVIATION REVENUE/OPERATIONAL



Draft 2018 List of Priority Projects

Coverage of Fiscal Years 2023/24 through 2039/40

April 2018

Overview of Process

Established Local Priorities

- MPO Staff compiled draft 2018 List of Priority Projects
- TAC/Board Review April
- Board Adoption May

Overview of Process

- Red: Project removed from list
- Green: New project added to list
- Blue: Project moved tables (phases)

Construction Priorities

C-478

SR 44

Sumter County ITS (Phase 1)

CR 470 - Segment 2

CR 466A Phase 3B

C-470 Sidewalk

US 27 ATMS

C-468

CR 455

Citrus Grove Rd (Phase 2)

Lake County ATMS. Now Project

C-575 Bridge over Spring Run

Ridgewood Ave Roundabout

Wekiya Trail Trailhead @ SR 46 (Horizontal)

Wekiva Trail Trailhead @ SR 46 (Vertical)

South Buena Vista Blvd

CR 514 Interchange

Hartwood Marsh Rd Paved Shoulder

3

4

5

6

7

8

9

10

11

12

13

O	onstruction	1 Horidos				
Rank	Project Name	From	То	Sponsor/ Location	Project Description	Change
1	SR 500/US 441	Perkings St	SR 44 (E Dixie Ave)	FDOT	Widen to 6 Lanes	Moved from #3 to #1
2	SR 500/US 441	SR 44	SR 46	FDOT	Widen to 6 Lanes	Moved from #4 to #2

Center Hill City Limit

SR 44/E Orange E Ave

Timbertop Rd Ln

N Hancock Rd

Outlet Bridge

Orange County Line

South of S Odell Cir.

Lost Lake Rd

CR 455

SE HWY 42

CR 505

Bay Rd

SC

SC

FDOT

FDOT

LC

LC

SC

FDOT

LC

LC

SC

SC

SC

FDOT

LC

LC

LC

LC

Resurfacing

ITS

Widen to 4 Lanes

Widen to 4 Lanes

Widen to 4 Lanes

Widen to 4 Lanes

Sidewalk

Corridor ATMS

Central Mgmt Platform System

New Paved Shoulder

Repair/Rehabilitate Bridge

Resurfacina

Widen 4 Lanes

New Interchange

Widen to 4 Lanes

Roundabout

Construct Trailhead

Construct Trailhead

Advanced from #13 to #4

Moved from PE to CST

Moved from #1 to #5

Moved from #2 to #6

Moved from #5 to #7

Removed

Removed

Removed

Removed

Removed

Removed

Removed

Moved from ROW to CST

New project

Moved from ROW to CST

New project

New project

SR 471

US 27

CR 436

SR 44

Hancock Rd

N Odell Cir

US 301

@ I-75

Bridge ID #184052

Waterbrooke

Ridgewood Ave

SR 500 (US 441)

TP East Ramps

Poinsettia Ave

Diabt of Mov Duiovition

Van Fleet Trail

US 27

Bay Rd

CR 33

Eudora Rd

Fruitwood Ave

Tennessee Ave

East Orange Ave

Silver Bluff

Sunburst Ln

CR 561

US 27

Cherith Ln

US 98 (Hernando County)

Adair Ave

South Sumter Connector Trail

Citrus Grove Rd (Phase 1 & 2)

CR 437 Realignment

CR 470 - Segment 3

SR 48/470 - Seament 4

Eudora Rd Roundabout

Radio Rd (Treadway Elementary)

Hancock Rd (Lost Lake Elementary)

CR 561 (Monroe St) Astatula Elementary

CR 44 Bypass/Deland Rd (Eustis Middle School)

Log House Rd (Pine Ridge Elementary School)

Lakeshore Dr (Pine Ridge Elementary School)

W. SR 50

East Orange Ave

Hartwood Marsh Rd

7

9

10

11

12

13

14 15

16

17

18

Right-of-way Priorities						
Rank	Project Name	From	То	Sponsor/ Location	Project Description	Change
1	SR 50 Realignment/ South Lake Trail, Phase 3	Crittenden Rd	Villa City	FDOT	Realignment	Moved from #3 to #1
2	SR 35 (US 301)	C-470 (W)	SR 44	FDOT	Widen to 4 Lanes	Moved from #7 to #2
3	C-470 - Segment 1	CR 527	SR 91 (FL TPK)	FDOT	Widen to 4 Lanes	Moved from #9 to #3
4	Wekiva Trail Segment 2	CR 437	Red Tail Blvd	LC	Mixed Use Trail	Moved from #1 to #4
5	Wekiva Trail Segment 1	Tremain St	CR 437	LC/MD	Mixed Use Trail	Moved from #2 to #5

Withlacoochee Trail

East of Palatlakaha Bridge

CR 33 (Lake County)

Treadway School Rd

CR 48/Florida Ave

Cypress Grove Rd

Greater Pines Blvd

Lakeshore Dr

Oleander Dr

Hancock Rd.

N Hancock Rd

SR 44

CR 33

Old/CR 19A

Sunrise Ln

FDOT

LC

LC

FDOT

FDOT

LC

FDOT

LC

LC

LC

LC

LC

LC

LC

LC

Mixed Use Trail

Widen to 4 Lanes

Widen to 4 Lanes

Widen to 4 Lanes

Widen to 4 Lanes

Roundabout/Intersection Improvement

Widen to 4 Lanes

New Sidewalk

Widen to 4 Lanes

Moved from #5 to #6

Removed

Moved from PE to ROW

Advanced from #11 to #8

Advanced from #12 to #9

Moved from PD&E to ROW

Moved from PE to ROW

Removed

Design Priorities

Rank	FM Number	r Project Name	From	То	Sponsor/	Project Description	Funded Phase(s)	Request for New	Cost Estimate	Change
reariie	TTTTTTTTT	r roject riame	710		Location	r roject Beschpton	r drided r ridee(b)	Funding		Change
1		Sumter County ITS (Phase 2)			SC	ITS	STUDY 2016/17	PE FY 2020/21 CST 2021/22	PE: \$400K CST: \$2.8M	New project
2	441710-1	Round Lake Rd Extension/CR 439	Lake/Orange County Line	SR 44	LC	New Alignment/Add Lanes	PD&E 2018/19	PE	\$2.3M	Moved from #4 to #2
		C-501	C0468	C-470	SC	Widen to 4 Lanes	PER 2014/15	PE	\$1.4 M	Removed
3	-	Rolling Acres Rd	US 27/US441	CR 466	LC	Widen to 4 Lanes	PD&E 2018/19	PE FY2020/21	\$2M	Moved from #2 to #3
4		US 27	SR 44	US 441	LEES	Complete Streets	STUDY 2015/16	PE FY2018/19	TBD	Advanced from #7 to #4
5		Hartwood Marsh Rd	Heritage Hills Blvd	Orange County Line	LC	Paved Shoulders	N/A	PE 2018/19	\$300 K	New project
6		CR 435	SR 46	Orange County Line	LC	Complete Streets	STUDY 2018/19	PE	\$1.2 M	New project
7	4363601	Black Bear Scenic Trail	Marion/Lake County Line	Volusia/Lake County Line	FDOT	Suntrail Project	PD&E 2019/20	PE 2023/24	TBD	Advanced from #10 to #7
8		Peninsula (Captain Haynes) Roadway Extension	Lane Park Rd	Woodlea Rd	TAV	New Roadway	STUDY 2016/17	PE	\$345 K	New project
9	439756-1	Umatilla SR 19	CR 450-A	Old Mill Stream RV Park	UMA	Complete Streets	STUDY 2016/17	PE 2018/19	TBD	Advanced from #12 to #9
10		SR 91 (FL TPK)	Minneola Interchange	CR 470	FTE	Widen to 8 Lanes	PD&E	PE	TBD	Advanced from #13 to #10
11	4349101	SR 91 (FL TPK)	CR 470	SR 25 (US 27) (N)	FTE	Widen to 8 Lanes	PD&E	PE	TBD	Advanced from #14 to #11
12	CA	SR 91 (FL TPK)	SR 35 (US 301)	CR 470	FTE	Widen to 8 Lanes	PD&E	PE	TBD	Advanced from #15 to #12
13		Picciola Rd	US 441	Sail Fish Ave	LC	New Sidewalk	STUDY 2017/18	PE	\$115 K	Moved from #8 to #13
14		Old US 441	N Disston Avenue/E Alfred Street	N McDonald Street/Old 441	TAV/MD	Complete Streets	PER 2008	PE	\$2.1M	Moved from #11 to #14
15		Sorrento Ave	Orange Ave	Hojin St	LC	Complete Streets	STUDY	PE FY 2018/19	\$1M	Moved from #6 to #15
16		Hooks St	Hancock Rd	Hartle Rd	LC	Widen to 4 Lanes	N/A	PE	\$1.1 M	Moved from Candidate to PE
17		Hammock Ridge Roundabout	Hammock Ridge	Lakeshore Dr	LC	Roundabout Design	STUDY	PE	\$325 K	New project
18		CR 561A	CR 561	N Hancock Rd	LC	Paved Shoulders	N/A	PE	\$500 K	New project
19		Round Lake Rd Roundabout	Round Lake Rd	At Wolfbranch Rd	LC	Roundabout	N/A	PE	\$500 K	New project
20	4357231	Wellness Way	US 27	SR 429	LC	New Road, Alternative Corridor Evaluation	N/A	PE	TBD	Moved from Candidate to PE
21		Lakeshore Dr	Hammock Ridge	Hooks St	LC	New Sidewalk	N/A	PE	\$250 K	Moved from Study to PE
22		Intelligent Transportation System (ITS)			LC	Initial Deployment	N/A	PE	\$60 K	Moved from #16 to #22
23		Intelligent Transportation System (ITS)			LC	ITS Fiber Infrastructure	N/A	PE	\$876 K	Moved from #16 to #23
24			Grand Hwy	Minnehaha Ave	CLR	Complete Streets	STUDY 2018/19	PE	TBD	Moved from Study to PE
25		US 301	Cleveland Ave (C-466A)	Huey St (C-44A)	WW	Complete Streets	STUDY 2018/19	PE	TBD	Moved from Study to PE
26		Sumter County ITS (Phase 3)			SC	ITS	STUDY 2016/17	PE 2022/23 CST 2023/24	TBD	New project

PD&E Priorities

Rank	Project Name	From	То	Sponsor/ Location	Project Description	Change
1	US 27 & SR 44			FDOT	Intersection Improvement	
2	US 27	CR 561 (S)	Florida's Turnpike North Ramps	FDOT	Widen to 6 Lanes	
3	Hartle Rd/ CR 455	Magnolia Island Blvd	Hartwood Marsh Rd	LC	Widen to 4 Lanes	Moved from PE to PD&E
4	North Lake Trail	CR 450	SR 40	UMA	New Trail	
5	SR 44	SR 44 & Orange Ave	CR 46A	FDOT	Widen to 4 Lanes	
6	SR 19	SR 50	CR 455	FDOT	Widen to 4 Lanes	
7	Fosgate Rd Extension and Bridge	Citrus Grove Rd	Blackstill Lake Rd	FTE	New 2 Lane Road & Bridge	
-	Buena Vista Blvd Rd Extension & Bridge	SR 44	CR 470	SC	New 4 Lane Road & Bridge	Removed
8	Hartwood Marsh Rd	US 27	Savanna Ridge Ln (Proposed CR 455 Extension)	LC	New 4 Lane Road	New project
9	CR 561A	CR 561	CR 455	LC	Realignment of CR 561A W/CR 561 & Roundabout	Moved from #3 to #9

Planning Priorities

Rank	Project Name	From	То	Sponsor/ Location	Project Description	Change
1	Webster SR 471	CR 478A	NW 10th Ave/CR 730	WEB	Complete Streets	Advanced from #3 to #1
2	Wolf Branch Innovation Blvd	CR 437	Round Lake Rd	MD	New 4 Lane Road	Advanced from #4 to #2
3	Orange St & Broad St (SR 50)	Alabama Ave	Illinois St	GRV	Complete Streets	Advanced from #5 to #3
4	Eustis SR 19 Complete Streets			EUS	Complete Streets	Advanced from #6 to #4
5	West Main St Improvements	CR 468	US 27	LEES	Curb & Gutter, ADA Upgrade, On Street Parking	Advanced from #7 to #5
6	East Main St Improvements	Canal St	SR 44	LEES	Curb & Gutter, ADA Upgrade, On Street Parking	Advanced from #8 to #6
7	I-75 Exit 309 Sumter Scenic Byway Project	-	-	SUMTER SCENIC BYWAY/SC	Enhancement of Interstate Exit to National Cemetery	Advanced from #9 to #7
8	Lake Denham Trail	Trail Head at W Main St Leesburg	SR 50	LEES	New Trail	Advanced from #10 to #8
9	SR 50 Complete Streets	CR 561 (12th St)	East Avenue	CLR	Complete Streets	Advanced from #11 to #9
10	Tav-Dora Trail Study	Wooton Park, Tavares	Tremain St Trestle, Mount Dora	TAV, MD, LC	New Trail	Advanced from #12 to #10
11	Cagan's Crossing Pedestrian Overpass			LC	New US 27 Overpass for Pedestrians	Moved from Candidate to Planning

Lake~Sumter MPO - Top 15 Priority Projects

Lake Suilitei	IVIPO - IU	p 13 Filoli	ty Pi	OJECIS
Project Name	From	То	Sponsor/ Location	Project Description
SR 500/US 441	Perkings St	SR 44 (E Dixie Ave)	FDOT	Widen to 6 Lanes

SR 46

Villa City

SR 44

CR 466

Center Hill City Limit

SR 91 (FL TPK)

Florida's Turnpike North Ramps

Hartwood Marsh Rd

Round Lake Rd

Illinois St

NW 10TH Ave/ CR 730

FDOT

SC

FDOT

FDOT

FDOT

SC

LC

LC

FDOT

FDOT

LC

WEB

MD

GRV

Widen to 6 Lanes

Resurfacing

Realignment

Widen to 4 Lanes

Widen to 4 Lanes

ITS

New Alignment/ Add

Lanes

Widen to 4 Lanes

Intersection Improvement

Widen to 6 Lanes

Widen to 4 Lanes

Complete Streets

New 4 Lane Road

Complete Streets

SR 44

SR 471

Crittenden Rd

US 27/US441

CR 561 (S)

CR 478A

CR 437

Alabama Ave

Magnolia Island Blvd

Lake/ Orange County Line SR 44

C-470 (W)

CR 527

Rank

2

3

5

6

7

8

9

11

12

13

14

15

SR 500 (US 441)

SR 35 (US 301)

C-470 - Segment 1

Rolling Acres Rd

US 27 & SR 44

Hartle Rd/ CR 455

Wolf Branch Innovation Blvd

Orange St & Broad St (SR 50)

Webster SR 471

US 27

Sumter County ITS (Phase 2)

Round Lake Rd Extension/CR 439

SR 50 Realignment/ South Lake Trail, Phase 3

C-478

Request for

New Funding CST

CST

DSB

ROW

ROW

ROW

PF

PF

PΕ

PD&F

PD&E

PD&E

STUDY

STUDY

STUDY

CONSTRUCTION PROJECTS TABLE 1

Rank	FM Number	Project Name	From	То	Sponsor/ Location	Project Description	Funded Phase(s)	Request for New Funding	Cost Estimate	Change
1	2383943	SR 500/US 441	Perkings St	SR 44 (E Dixie Ave)	FDOT	Widen to 6 Lanes	ROW 2012/13	CST	\$7.9M	Moved from #3 to #1
2	4293561	SR 500/US 441	SR 44	SR 46	FDOT	Widen to 6 Lanes	PE 2013/14 ROW 2020/21	CST FY2018/19	ROW \$2.5M CST \$20.4M	Moved from #4 to #2
3	439223	C-478	SR 471	Center Hill City Limit	SC	Resurfacing	N/A	DSB	\$1.7 M	Advanced from #13 to #4
4		Sumter County ITS (Phase 1)			SC	ITS	STUDY 2016/17	PE FY 18/19	CST: \$690K	Moved from PE to CST
5	4098701	SR 44	SR 500 (US 441)	SR 44/E Orange E Ave	FDOT	Widen to 4 Lanes	ROW 2013/14	CST FY2018/19	\$22.9 M	Moved from #1 to #5
6		CR 470 - Segment 2 CR 466A Phase 3B	TP East Ramps Poinsettia Ave	Bay Rd Timbertop Rd Ln	FDOT LC	Widen to 4 Lanes Widen to 4 Lanes	ROW 2012/13 ROW 2018/19	CST FY2023 CST	\$9.3 M \$7 M	Moved from #2 to #6 Moved from #5 to #7
,	430233 3	Citrus Grove Rd (Phase 2)	US 27	N Hancock Rd	LC	Widen to 4 Lanes	PE 2017/18	CST	\$15M	Removed
		C-470 Sidewalk	CR 436	Outlet Bridge	SC	Sidewalk	NA	DSM	\$200 K	Removed
8	-	US 27 ATMS	SR 44	SE HWY 42	FDOT	Corridor ATMS	N/A	DSB	\$1.60 M	
		Lake County ATMS.Now Project			LC	Central Mgmt Platform System	N/A	Equip	\$99 K	Removed
		Hartwood Marsh Rd Paved Shoulder	Hancock Rd	Orange County Line	LC	New Paved Shoulder	PE 2009/10	CST	\$2M	Removed
		C-575 Bridge over Spring Run	Bridge ID #184052		SC	Repair/Rehabilitate Bridge	STUDY 2014/15	CST	\$210 K	Removed
		South Buena Vista Blvd		South of S Odell Cir	SC	Resurfacing	N/A	BSB	\$2M	Removed
		C-468	US-301	CR 505	SC	Widen 4 Lanes	N/A	CST	\$8.28 M	Removed
9	4354761	CR 514 Interchange	@ I-75		FDOT	New Interchange	PD&E 2015/16	DSB FY2020/21	TBD	Moved from ROW to CST
10		CR 455	Waterbrooke	Lost Lake Rd	LC	Widen to 4 Lanes	PE 2020/21	CST	\$1.7 M	New project
11		Ridgewood Ave Roundabout	Ridgewood Ave	CR 455	LC	Roundabout	PE/ROW 2019/20	CST	\$1 M	Moved from ROW to CST
12	430975-5	Wekiva Trail Trailhead @ SR 46 (Horizontal)	SR 46		LC	Construct Trailhead	PE 2016/17	CST 2018/20	\$742K	New project
13	430975-5	Wekiva Trail Trailhead @ SR 46 (Vertical)	SR 46		LC	Construct Trailhead	PE 2016/17	CST 2018/20	\$1.8M	New project

RIGHT OF WAY PROJECTS TABLE 2

Rank	FM Number	Project Name	From	То	Sponsor/ Location	Project Description	Funded Phase(s)	Request for New Funding	Cost Estimate	Change
1	4270561	SR 50 Realignment/ South Lake Trail, Phase 3	Crittenden Rd	Villa City	FDOT	Realignment	PD&E/PE 2014/15	ROW FY2018/19	\$24.4 M	Moved from #3 to #1
2	4301321	SR 35 (US 301)	C-470 (W)	SR 44	FDOT	Widen to 4 Lanes	PD&E 2013/14 PE 2020/21	ROW FY2022/23	TBD	Moved from #7 to #2
3	4349121	C-470 - Segment 1	CR 527	SR 91 (FL TPK)	FDOT	Widen to 4 Lanes	PD&E 2014/15 PE 2020/21	ROW FY2022/23	\$30 M	Moved from #9 to #3
4	4309753	Wekiva Trail Segment 2	CR 437	Red Tail Blvd	LC	Mixed Use Trail	PE 2015/16	ROW FY2020/21	\$7 M	Moved from #1 to #4
5	4309752	Wekiva Trail Segment 1	Tremain St	CR 437	LC/MD	Mixed Use Trail	PE 2015/16	ROW FY2021/22	\$10 M	Moved from #2 to #5
6	4354711	South Sumter Connector Trail	Van Fleet Trail	Withlacoochee Trail	FDOT	Mixed Use Trail	PD&E 2016/17 PE 2018/19	ROW FY2021/22	\$9 M	Moved from #5 to #6
		Citrus Grove Rd (Phase 1 & 2)	US 27	N Hancock Rd	LC	Widen to 4 Lanes	PE 2014/15	ROW	\$15M	Removed
7	-	CR 437 Realignment	Adair Ave	SR 44	LC	Widen to 4 Lanes	N/A	ROW	\$3 M	Moved from PE to ROW
8		CR 470 - Segment 3	Bay Rd	CR 33	FDOT	Widen to 4 Lanes		ROW FY2022/23	\$155 K	Advanced from #11 to #8
9		SR 48/470 - Segment 4	CR 33	East of Palatlakaha Bridge	FDOT	Widen to 4 Lanes	PER/PE 2009/10	ROW FY2022/23	\$824 K	Advanced from #12 to #9
10	4374641	Eudora Rd Roundabout	Eudora Rd	Old/CR 19A	LC	Roundabout/Intersection Improvement	PE 2018/19	ROW	\$300K	
11	435859-2, 435859-3, 435859-4, 435859-5, 435859-6	W. SR 50	US 98 (Hernando County)	CR 33 (Lake County)	FDOT	Widen to 4 Lanes	STUDY 2015/16 PE 2018/19	ROW FY 2020/21	TBD	Moved from PD&E to ROW
12	439048-1	East Orange Ave	Fruitwood Ave	Sunrise Ln	LC	New Sidewalk	PE 2021/22	ROW	\$120 K	Moved from PE to ROW
13	439684-1	Radio Rd (Treadway Elementary)	Silver Bluff	Treadway School Rd	LC	New Sidewalk	PE 2021/22	ROW	\$100 K	Moved from PE to ROW
14	439685-1	CR 561 (Monroe St) Astatula Elementary	Tennessee Ave	CR 48/Florida Ave	LC	New Sidewalk	PE 2021/22	ROW	\$100 K	Moved from PE to ROW
15	439686-1	CR 44 Bypass/Deland Rd (Eustis Middle School)	East Orange Ave	Cypress Grove Rd	LC	New Sidewalk	PE 2021/22	ROW	\$400 K	Moved from PE to ROW
16	439663-1	Hancock Rd (Lost Lake Elementary)	Sunburst Ln	Greater Pines Blvd	LC	New Sidewalk	PE 2021/22	ROW	\$450 K	Moved from PE to ROW
17	439683-1	Log House Rd (Pine Ridge Elementary School)	CR 561	Lakeshore Dr	LC	New Sidewalk	PE 2021/22	ROW	\$150 K	Moved from PE to ROW
18	439687-1	Lakeshore Dr (Pine Ridge Elementary School)	Cherith Ln	Oleander Dr	LC	New Sidewalk	PE 2021/22	ROW	\$100 K	Moved from PE to ROW
		Hartwood Marsh Rd	US 27	Hancock Rd.	LC	Widen to 4 Lanes	PE 2016/17	ROW	\$2 M	Removed

PE (DESIGN) PROJECTS TABLE 3

Rank	FM Number	Project Name	From	То	Sponsor/ Location	Project Description	Funded Phase(s)	Request for New Funding	Cost Estimate	Change
1		Sumter County ITS (Phase 2)			SC	ITS	STUDY 2016/17	PE FY 2020/21 CST 2021/22	PE: \$400K CST: \$2.8M	New project
2	441710-1	Round Lake Rd Extension/CR 439	Lake/Orange County Line	SR 44	LC	New Alignment/Add Lanes	PD&E 2018/19	PE	\$2.3M	Moved from #4 to #2
		C-501	C0468	C-470	SC	Widen to 4 Lanes	PER 2014/15	PE	\$1.4 M	Removed
3	-	Rolling Acres Rd	US 27/US441	CR 466	LC	Widen to 4 Lanes	PD&E 2018/19	PE FY2020/21	\$2M	Moved from #2 to #3
4		US 27	SR 44	US 441	LEES	Complete Streets	STUDY 2015/16	PE FY2018/19	TBD	Advanced from #7 to #4
5		Hartwood Marsh Rd	Heritage Hills Blvd	Orange County Line	LC	Paved Shoulders	N/A	PE 2018/19	\$300 K	New project
6		CR 435	SR 46	Orange County Line	LC	Complete Streets	STUDY 2018/19	PE	\$1.2 M	New project
7	4363601	Black Bear Scenic Trail	Marion/Lake County Line	Volusia/Lake County Line	FDOT	Suntrail Project	PD&E 2019/20	PE 2023/24	TBD	Advanced from #10 to #7
8		Peninsula (Captain Haynes) Roadway Extension	Lane Park Rd	Woodlea Rd	TAV	New Roadway	STUDY 2016/17	PE	\$345 K	New project
9	439756-1	Umatilla SR 19	CR 450-A	Old Mill Stream RV Park	UMA	Complete Streets	STUDY 2016/17	PE 2018/19	TBD	Advanced from #12 to #9
10		SR 91 (FL TPK)	Minneola Interchange	CR 470	FTE	Widen to 8 Lanes	PD&E	PE	TBD	Advanced from #13 to #10
11	4349101	SR 91 (FL TPK)	CR 470	SR 25 (US 27) (N)	FTE	Widen to 8 Lanes	PD&E	PE	TBD	Advanced from #14 to #11
12	CA	SR 91 (FL TPK)	SR 35 (US 301)	CR 470	FTE	Widen to 8 Lanes	PD&E	PE	TBD	Advanced from #15 to #12
13		Picciola Rd	US 441	Sail Fish Ave	LC	New Sidewalk	STUDY 2017/18	PE	\$115 K	Moved from #8 to #13
14		Old US 441	N Disston Avenue/E Alfred Street	N McDonald Street/Old 441	TAV/MD	Complete Streets	PER 2008	PE	\$2.1M	Moved from #11 to #14
15	I	Sorrento Ave	Orange Ave	Hojin St	LC	Complete Streets	STUDY	PE FY 2018/19	\$1M	Moved from #6 to #15
16		Hooks St	Hancock Rd	Hartle Rd	LC	Widen to 4 Lanes	N/A	PE	\$1.1 M	Moved from Candidate to PE
17		Hammock Ridge Roundabout	Hammock Ridge	Lakeshore Dr	LC	Roundabout Design	STUDY	PE	\$325 K	New project
18		CR 561A	CR 561	N Hancock Rd	LC	Paved Shoulders	N/A	PE	\$500 K	New project
19		Round Lake Rd Roundabout	Round Lake Rd	At Wolfbranch Rd	LC	Roundabout	N/A	PE	\$500 K	New project
20	4357231	Wellness Way	US 27	SR 429	LC	New Road, Alternative Corridor Evaluation	N/A	PE	TBD	Moved from Candidate to PE
21		Lakeshore Dr	Hammock Ridge	Hooks St	LC	New Sidewalk	N/A	PE	\$250 K	Moved from Study to PE
22		Intelligent Transportation System (ITS)			LC	Initial Deployment	N/A	PE	\$60 K	Moved from #16 to #22
23		Intelligent Transportation System (ITS)			LC	ITS Fiber Infrastructure	N/A	PE	\$876 K	Moved from #16 to #23
24		East Avenue	Grand Hwy	Minnehaha Ave	CLR	Complete Streets	STUDY 2018/19	PE	TBD	Moved from Study to PE
25		US 301	Cleveland Ave (C-466A)	Huey St (C-44A)	WW	Complete Streets	STUDY 2018/19	PE	TBD	Moved from Study to PE
26		Sumter County ITS (Phase 3)			SC	ITS	STUDY 2016/17	PE 2022/23 CST 2023/24	TBD	New project

PD&E PROJECTS TABLE 4

Rank	FM Number Project Name	From	То	Sponsor/ Location	Project Description	Funded Phase(s)	Request for New Funding	Cost Estimate	Change
1	435740-1 US 27 & SR 44			FDOT	Intersection Improvement	STUDY 2013/14 PER 2014/15	PD&E 2018/19		
2	US 27	CR 561 (S)	Florida's Turnpike North Ramps	FDOT	Widen to 6 Lanes	N/A	PD&E 2018/19	TBD BY FDOT	
3	Hartle Rd/ CR 455	Magnolia Island Blvd	Hartwood Marsh Rd	LC	Widen to 4 Lanes	N/A	PD&E	\$500 K	Moved from PE to PD&E
4	441626-1 North Lake Trail	CR 450	SR 40	UMA	New Trail	STUDY	PD&E 2020/21	\$2.2M	
5	SR 44	SR 44 & Orange Ave	CR 46A	FDOT	Widen to 4 Lanes	N/A	PD&E 2018/19	TBD BY FDOT	
6	SR 19	SR 50	CR 455	FDOT	Widen to 4 Lanes	N/A	PD&E 2020/21	TBD BY FDOT	
7	Fosgate Rd Extension and Bridge	Citrus Grove Rd	Blackstill Lake Rd	FTE	New 2 Lane Road & Bridge	N/A			
	Buena Vista Blvd Rd Extension & Bridge	SR 44	CR 470	sc	New 4 Lane Road & Bridge	N/A	PD&E 2018/19	TBD by SC	Removed
8	Hartwood Marsh Rd	US 27	Savanna Ridge Ln (Proposed CR 455 Extension)	LC	New 4 Lane Road	N/A	PD&E	\$925 K	New project
9	CR 561A	CR 561	CR 455	LC	Realignment of CR 561A W/CR 561 & Roundabout	STUDY	PD&E	\$750 K	Moved from #3 to #9

PLANNING STUDY PROJECTS TABLE 5

RANK	FM PROJECT NAME	FROM	ТО	SPONSOR/ LOCATION	PROJECT DESCRIPTION	FUNDED PHASE(S)	REQUEST FOR NEW FUNDING	COST ESTIMATE	Change
1	Webster SR 471	CR 478A	NW 10TH Ave/CR 730	WEB	Complete Streets	N/A	STUDY 2018/19	\$104k	Advanced from #3 to #1
2	Wolf Branch Innovation Blvd	CR 437	Round Lake Rd	MD	New 4 Lane Road	N/A	STUDY 2018/19	\$200k	Advanced from #4 to #2
3	Orange St & Broad St (SR 50)	Alabama Ave	Illinois St	GRV	Complete Streets	N/A	STUDY 2018/19	\$75k	Advanced from #5 to #3
4	Eustis SR 19 Complete Streets			EUS	Complete Streets	N/A	STUDY 2018/9	\$228K	Advanced from #6 to #4
5	West Main St Improvements	CR 468	US 27	LEES	Curb & Gutter, ADA Upgrade, On Street Parking	N/A	STUDY 2018/19	\$100 K	Advanced from #7 to #5
6	East Main St Improvements	Canal St	SR 44	LEES	Curb & Gutter, ADA Upgrade, On Street Parking	N/A	STUDY 2019/20	\$113 K	Advanced from #8 to #6
7	I-75 Exit 309 Sumter Scenic Byway Project			SUMTER SCENIC BYWAY/SC	Enhancement of Interstate Exit to National Cemetery	N/A	STUDY 2018/19	\$78 K	Advanced from #9 to #7
8	Lake Denham Trail	Trail Head at W Main St Leesburg	SR 50	LEES	New Trail	N/A	STUDY 2019/20	\$156K	Advanced from #10 to #8
9	SR 50 Complete Streets	CR 561 (12th St)	East Avenue	CLR	Complete Streets	N/A	STUDY FY 2018/19	\$254K	Advanced from #11 to #9
10	Tav-Dora Trail Study	Wooton Park, Tavares	Tremain St Trestle, Mount Dore	TAV, MD, LC	New Trail	N/A	STUDY		Advanced from #12 to #10
11	Cagan's Crossing Pedestrian Overpass			LC	New US 27 Overpass for Pedestrians	N/A	STUDY	TBD	Moved from Candidate to Planning

CANDIDATE PROJECTS

R	Rank F	FM Number	Project Name	From	То	Sponsor/ Location	Project Description	Funded Phase(s)	Request for New Funding	Cost Estimate	Change
			Fosgate Rd Extension	Grassy Lake Rd	US 27	MIN	New Road				
			Montverde Greenway Trail Extension	Existing Greenway Trail Terminus	Stretcher Property	MON	3,042 FT Extension to Existing Trail	N/A	STUDY 2018/19	\$50 K	

PD&E = PROJECT DEVELOPMENT AND ENVIRONMENTAL STUDY
PE = PRELIMINARY ENGINEERING (DESIGN)

CST = CONSTRUCTION ROW = RIGHT-OF-WAY * ELIGIBITY TO BE DETERMINED OR APPLICATION PARTIALLY COMPLETED OR NEED FOR APPLICATION TO BE DETERMINED.

REQUESTING AGENCY & LOCATION CODE:

AST = ASTATULA
BUSH = BUSHNELL
CLR = CLERMONT
EUS = EUSTIS
FP = FRUITLAND PARK
GRV = GROVELAND
HOW = HOWEY-IN-THE-HILLS
LC = LAKE COUNTY
LL = LADY LAKE
LEES = LEESBURG

LSMPO = LAKE-SUMTER MPO
MAS = MASCOTTE
MAS = MA



2018 List of Priority Projects

Coverage of Fiscal Years 2023/24 through 2039/40


Lake~Sumter Metropolitan Planning Organization

Draft for Advisory Committee & Board Review April 2018

CONTENTS

About the MPO	
Introduction	2
Prioritization Process	2
Public Involvement	3
LOPP Amendments	3
Title VI Policy Statement & Responsibilities	3
Limited English Proficiency Policy	4
2018 Priority Projects	5
TABLES	
Table 1 Top 15 Priority Projects	6
Table 2 Construction Projects	2
Table 3 Right of Way Projects	3
Table 4 Design Projects	5
Table 5 PD&E Projects	7
Table 6 Planning Study Projects	8
Table 7 Candidate Projects	9

For more information about the Lake~Sumter Metropolitan Planning Organization or to learn about ways to get involved, please contact:



Lake~Sumter MPO Office

225 W. Guava Street, Suite 211

Lady Lake, FL 32159 Phone: (352) 315-0170

Fax: (352) 315-0993

Web: www.LakeSumterMPO.com

< PAGE RESERVED FOR

ADOPTION RESOLUTION

FOLLOWING BOARD APPROVAL>

ACRONYM	NAME / TITLE
4P	Priority Projects Programming Process
ADA	Americans with Disabilities Act
CAC	Citizens Advisory Committee
CLR	Clermont
CR	County Road
CST	Construction
DOT	Department of Transportation
EUS	Eustis
FDOT	Florida Department of Transportation
FTE	Florida Turnpike Enterprise
GRV	Groveland
ITS	Intelligent Transportation System
LC	Lake County
LEP	Limited English Proficiency
LEES	Leesburg
LOPP	List of Priority Projects
LRTP	Long Range Transportation Plan
LSMPO	Lake~Sumter MPO
MAS	Mascotte
MD	Mount Dora
MIN	Minneola
MON	Montverde
MPO	Metropolitan Planning Organization
PD&E	Project Development & Environmental Study
PE	Preliminary Engineering
PIA	Project Information Application
PIP	Public Involvement Plan
ROW	Right of Way
SC	Sumter County
SR	State Road
TAC	Technical Advisory Committee

NAME / TITLE
Tavares
Transportation Disadvantaged Service Plan
Transportation Improvement Program
Transportation Systems Management and Operations
Umatilla
Unified Planning Work Program
United States (route)
United States Department of Transportation
Webster
Wildwood

ABOUT THE MPO

Representatives of Lake County and Sumter County governments, the 14 municipalities of Lake County, the five (5) municipalities of Sumter County, the Florida Department of Transportation (FDOT), Florida Central Railroad, Lake County Schools, Sumter District Schools and the U.S. Department of Transportation (USDOT) are involved in the transportation planning process facilitated by the Lake~Sumter Metropolitan Planning Organization (LSMPO). LSMPO's purpose is to provide effective leadership in the initiation and development of transportation plans, programs and strategies.

As the governmental body most directly responsible for the guidance of the transportation planning process, LSMPO strives to ensure recommendations comply with the goals and standards of the Federal Government, the State, Lake County, Sumter County,

Pier and

Pier a

and the 19 incorporated jurisdictions. LSMPO functions include, but are not limited to, the preparation of the tasks required by state rule or by federal policy.

LSMPO's major annual responsibilities are to perform the tasks of preparing the Unified Planning Work Program (UPWP), the Long Range Transportation Plan (LRTP), the Public Involvement Plan (PIP), the Transportation Improvement Program (TIP), the annual List of Priority Projects (LOPP), the Transportation Disadvantaged Service Plan (TDSP), and the annual LSMPO Audit Report.

As with all transportation planning legislated by federal and state laws, LSMPO is responsible for ensuring adequate representation of and compatibility among state, county, and municipal projects in the transportation planning process. This includes consideration of all modes of transportation with respect to various members of the public. For example, LSMPO incorporates into its planning efforts the needs of the elderly and persons with disabilities as outlined in the Americans with Disabilities Act (ADA).

As part of the MPO planning process, public involvement is a major priority. Projects funded through public dollars are planned in a manner that encourages public participation and incorporates public comments into planning efforts. As a result, a responsibility is placed on MPOs to develop a plan where the opportunity for public involvement is assured. As part of that plan, a required element is the outlining of the means by which to measure the success of the public involvement activities. By strategizing public involvement techniques and then monitoring and measuring the effectiveness, better planning products emerge that genuinely capture the needs of the public.

Anyone wishing to contact the MPO with comments, questions, or complaints, please contact:



Michael Woods

Interim Executive Director (352)

315-0170

mwoods@LakeSumterMPO.com

INTRODUCTION

Each year, LSMPO prepares a TIP, which contains the highway, bicycle/pedestrian, and other transportation-related projects in the LSMPO region that are programmed for funding over the next five years. This process begins with the development of a List of Priority Projects (LOPP). Each MPO is required to develop a LOPP, in coordination with the FDOT District Planning staff, and to submit the list to the District by September 1st of each year. The LOPP represents those projects that have not yet been programmed but are considered high priorities by the MPO.

After this document is approved by the LSMPO Board, it will be submitted to FDOT. FDOT will use the LOPP to select projects for funding in their FY 2019/20 - 2023/24 Tentative Five-Year Work Program. Once a project in the LOPP has been fully funded through construction in the TIP, it is taken off the list. The projects remaining on the LOPP can then be advanced to a higher priority, and new projects can be added to the list. In addition, the ranking of a project on the LOPP can be advanced more quickly if additional funds from local governments or other sources are applied to that project.

PRIORITIZATION PROCESS

LSMPO has a formal process for prioritizing projects in the LOPP. This process begins every year in the fall. Local governments are asked to submit new projects for consideration and to update existing projects on the LOPP. All projects on the LOPP must have a Priority Projects Programming Process (4P) application. This Project Information Application (PIA) is completed by the local sponsoring jurisdiction and must be submitted to FDOT for the project to be eligible for programming in FDOT's Five Year Work Program and the TIP once funding becomes available. The MPO has created an online application to aid local partners in the information-gathering process for new projects being submitted for inclusion in the LOPP. Applicants can access the application via the LSMPO website: http://www.lakesumtermpo.com/documents/lopp.aspx. The local sponsor agency should review and update the PIA every year and for each new phase of project development.

After the PIAs are submitted, every project undergoes a screening my MPO staff. LSMPO has developed a set of criteria to aid in project prioritizations. The following are considered during the screening:

- Completion of the PIA including detailed cost estimates;
- Consistency with the goals and objectives of the MPO's LRTP;
- Inclusion in the MPO's Cost Feasible Plan;
- Consistency with the goals, objectives, and policies of the county's and/or local municipality's comprehensive plan; and
- Support for economic vitality, community development, business functionality, and/or creation or retention of employment opportunities.

After MPO staff complete the initial review of new and existing priority projects, they create the draft LOPP for committee review. The draft LOPP is reviewed by the Technical Advisory Committee (TAC) and the Citizen's Advisory Committee (CAC). Prior to adoption, the Board receives a report from each committee with input and/or recommendations. The Board has final approval of the LOPP and adopts the LOPP before submitting to FDOT. The MPO Is required to submit the list to FDOT District 5 by September 1st of each year. The adopted LOPP is used by the MPO to develop its TIP.

LSMPO, in coordination with FDOT, is identifying performance measure targets for safety and travel time reliability. After the targets have been set and adopted by the MPO Board, MPO staff will identify ways to incorporate the performance measures into the prioritization criteria.

PUBLIC INVOLVEMENT

Throughout the process, there are opportunities for public comment. Prior to Board adoption, the public is provided with the opportunity to review and comment on the draft LOPP during a 21-day public review period. The public can also provide feedback during the public comment periods of each advisory committee meeting. During this review process and following Board adoption, the LOPP is electronically published on www.LakeSumterMPO.com and is available in print, by request.

Citizens unable to attend the committee or Governing Board meetings may submit written public comments to LSMPO during the official public comment period: 1) via postal service, 2) via the Voice your Ideas form on the website www.lakesumtermpo.com/voice.aspx or, 3) by emailing mwoods@LakeSumterMPO.com.

This process is outlined in Exhibit 1. Additional information on public outreach strategies and response policies can we found in the **2018 Public Involvement Plan**.

Exhibit 1 | List of Prioritized Projects (LOPP) Public Involvement Checklist

Outreach Step	Timeframe
Draft LOPP published electronically on the LSMPO website: www.LakeSumterMPO.com	21 days prior to Board approval, opening public comment period
Draft LOPP presented at LSMPO advisory committee meetings, with public comment during meeting	During the meeting cycle prior to Board approval
Board vote on approval, after public comment period at the meeting and consideration of committee input	First Board meeting after committee review
Citizens unable to attend committee or Board meetings are encouraged to submit written comments via postal service, lakesumtermpo.com contact form, or email	Throughout official public comment period
Approved Prioritized Project List published on the LSMPO website: www.LakeSumterMPO.com	As soon as final documents can be uploaded to the website

LOPP AMENDMENTS

Amendments to the plan are reviewed by LSMPO's advisory committees for input. The public is given the opportunity to comment on LOPP amendments through the public comment periods provided during each committee meeting and Board meeting, prior to Board action. During the review process and following Board adoption, the proposed amendment is electronically published.

TITLE VI POLICY STATEMENT & RESPONSIBILITIES

The Lake~Sumter MPO assures that no person shall based on race, color, national origin, sex, age, disability, family or religious status, as provided by Title VI of the Civil Rights Act of 1964, the Civil Rights Restoration Act of 1987 and the Florida Civil Rights Act of 1992 be excluded from participation

in, be denied the benefits of, or be otherwise subjected to discrimination or retaliation under any program or activity. The Lake~Sumter MPO further assures that every effort will be made to ensure nondiscrimination in all its programs and activities, whether those programs and activities are federally funded or not. In the event the LSMPO distributes federal aid funds to another governmental entity, the MPO will include Title VI language in all written agreements and will monitor for compliance.

The Executive Director is responsible for ensuring implementation of the organization's **2018 Title VI Nondiscrimination Plan** and provides direction to the **Title VI Specialist**. The Title VI Specialist, on behalf of the Executive Director, is responsible for the overall management and day to day administration of the Title VI program.

Lake~Sumter Metropolitan Planning Organization



Michael Woods

Interim Executive Director & Title VI Specialist (352) 315-0170

Additional information on Title VI objectives and strategies for engaging Title VI Protected Groups and Individuals can be found in the **2018 Title VI Nondiscrimination Plan**.

LIMITED ENGLISH PROFICIENCY POLICY

It is the policy of Lake~Sumter MPO to ensure that persons with limited English proficiency are neither discriminated against nor denied meaningful access to and participation in the organization's programs and services. It is the intent of the organization that in providing language services to persons with limited English proficiency, the process achieves a balance that ensures meaningful access to programs and services while not incurring undue burdens on resources of the organization.

The Lake~Sumter MPO will respond to requests for language assistance in the manner described in this plan, which includes:

- A mechanism to provide ongoing assessment of needs, programs, and activities of target audiences, along with the organization's capacity to meet these needs using the Limited English Proficiency Plan;
- Translation of vital written materials in languages other than English where there is a significant number or percentage of persons with limited English proficiency;
- Oral language assistance to Limited English Proficiency (LEP) persons for programs, where such assistance is requested and/or anticipated;
- Identified procedures and a designated representative from Lake~Sumter MPO responsible for implementing activities related to the Limited English Proficiency Plan;
- Notification of the availability of free language services to those persons in the target audience, through oral and written notice in the relevant primary language assistance activities; and
- Staff training on policies and procedures of the organization's language assistance activities.

All advertisements for public meetings sponsored by the Lake~Sumter MPO will contain the following language: "Persons who require special accommodations under the Americans with disabilities Act or persons who require translation services, which are provided at no cost, should contact the Lake~Sumter MPO at (352)315-0170 or by email mwoods@lakesumtermpo.com, at least three (3) business days prior to the event." Additional information on engaging individuals with Limited English Proficiency can be found in **2018 Limited English Proficiency Plan**.

2018 PRIORITY PROJECTS

The 2018 priority projects are summarized in Table 1 through Table 7. An interactive map showing the limits of each project is available on the LSMPO website: http://www.lakesumtermpo.com/documents/lopp.aspx.

Table 1 | Top 15 Priority Projects

Rank	FM Number	Project Name	From	То	Sponsor/ Location	Project Description	Funded Phase(s)	Request for New Funding	Cost Estimate
1	2383943	SR 500/US 441	Perkings St	SR 44 (E Dixie Ave)	FDOT	Widen to 6 Lanes	ROW 2012/13	CST	\$7.9M
2	4293561	SR 500 (US 441)	SR 44	SR 46	FDOT	Widen to 6 Lanes	ROW 2020/21	CST 2022/23	\$20.4M
3	439223	C-478	SR 471	Center Hill City Limit	SC	Resurfacing	NA	DSB	\$1.7 M
4	4270561	SR 50 Realignment/ South Lake Trail, Phase 3	Crittenden Rd	,		Realignment	PD&E/PE 2014/15	ROW 2018/19	\$24.4 M
5	4301321	SR 35 (US 301)	C-470 (W)	SR 44	FDOT	Widen to 4 Lanes	PE 2020/21	ROW 2022/23	TBD
6	4349121	C-470 - Segment 1	CR 527	SR 91 (FL TPK)	FDOT	Widen to 4 Lanes	PE 2020/21	ROW 2021/22	\$30 M
7		Sumter County ITS (Phase	2)		SC	ITS	STUDY 2016/17	PE 2020/21 CST 2021/22	PE: \$400 K CST: \$2.8 M
8	441710-1	Round Lake Rd Extension/CR 439	Lake/ Orange County Line	SR 44	LC	New Alignment/ Add Lanes	PD&E 2018/19	PE	\$2.3M
9		Rolling Acres Rd	US 27/US441	CR 466	LC	Widen to 4 Lanes	PD&E 2018/19	PE 2020/21	\$2M
10	435740-1	US 27 & SR 44		-	FDOT	Intersection Improvement	STUDY 2013/14 PER 2014/15	PD&E 2018/19	TBD
11		US 27	CR 561 (S)	Florida's Turnpike North Ramps	FDOT	Widen to 6 Lanes	N/A	PD&E 2018/19	TBD
12		Hartle Rd/ CR 455	Magnolia Island Blvd	Hartwood Marsh Rd	LC	Widen to 4 Lanes	N/A	PD&E	\$500 K
13		Webster SR 471	CR 478A	NW 10TH Ave/ CR 730	WEB Complete Streets		N/A	STUDY 2018/19	\$104k
14		Wolf Branch Innovation Blvd	CR 437	Round Lake Rd	MD	New 4 Lane Road	N/A	STUDY 2018/19	\$200k
15		Orange St & Broad St (SR 50)	Alabama Ave	Illinois St	GRV	Complete Streets	N/A	STUDY 2018/19	\$75k

PD&E | Project Development & Environmental Study
PE | Preliminary Engineering (Design)
ROW | Right of Way
CST | Construction

CLR | Clermont
EUS | Eustis
FTE | Florida Turnpike Enterprise
GRV | Groveland
LC | Lake County
LEES | Leesburg
MAS | Mascotte
MD | Mount Dora

MIN | Minneola MON | Montverde SC | Sumter County TAV | Tavares UMA | Umatilla WEB | Webster WW | Wildwood

Table 2 | Construction Projects

Rank	FM Number	Project Name	From	То	Sponsor/ Location	Project Description	Funded Phase(s)	Request for New Funding	Cost Estimate
1	2383943	SR 500/US 441	Perkings St	SR 44 (E Dixie Ave)	FDOT	Widen to 6 Lanes	ROW 2012/13	CST	\$7.9M
2	4293561	SR 500 (US 441)	SR 44	SR 46	FDOT	Widen to 6 Lanes	PE 2013/14 ROW 2020/21	CST 2022/23	\$20.4M
3	439223	C-478	SR 471	Center Hill City Limit	SC	Resurfacing	NA	DSB	\$1.7 M
4		Sumter County ITS (Phase 1)	SC	SC ITS		PE 2018/19 CST 2019/20			
5	4098701	SR 44			SR 500 (US 441)	SR 44/E Orange E Ave	FDOT	Widen to 4 Lanes	ROW 2013/14
6	434912-2	CR 470 - Segment 2	TP East Ramps	Bay Rd	FDOT	Widen to 4 Lanes	ROW 2012/13	CST 2023	\$9.3 M
7	430253-5	CR 466A Phase 3B	Poinsettia Ave	Timbertop Rd Ln	LC	Widen to 4 Lanes	ROW 2018/19	CST	\$7 M
8		US 27 ATMS	SR 44	SE HWY 42	FDOT	Corridor ATMS	N/A	DSB	\$1.60 M
9	4354761	CR 514 Interchange	@ I-75		FDOT	New Interchange	PD&E 2015/16	DSB 2020/21	TBD
10		CR 455	Waterbrooke	Lost Lake Rd	LC	Widen to 4 Lanes	PE 2020/21	CST	\$1.7 M
11		Ridgewood Ave Roundabout	Ridgewood Ave CR 455		LC	Roundabout	PE/ROW 2019/20	CST	\$1 M
12	430975-5	Wekiva Trail Trailhead @	ad @ SR 46 (Horizontal)		LC	Construct Trailhead	PE 2016/17	CST 2018/20	\$742K
13	430975-5	Wekiva Trail Trailhead @	ad @ SR 46 (Vertical)		LC	Construct Trailhead	PE 2016/17	CST 2018/20	\$1.8M

CST | Construction

LC | Lake County

SC | Sumter County

Table 3 | Right of Way Projects

Rank	FM Number	Project Name	From	То	Sponsor/ Location	Project Description	Funded Phase(s)	Request for New Funding	Cost Estimate
1	4270561	SR 50 Realignment/ South Lake Trail, Phase 3	Crittenden Rd	Villa City	FDOT	Realignment	PD&E/PE 2014/15	ROW 2018/19	\$24.4 M
2	4301321	SR 35 (US 301)	C-470 (W)	SR 44	FDOT	Widen to 4 Lanes	PD&E 2013/14 PE 2020/21	ROW 2022/23	TBD
3	4349121	C-470 - Segment 1	CR 527	SR 91 (FL TPK)	FDOT	Widen to 4 Lanes	PD&E 2014/15 PE 2020/21	ROW 2021/22	\$30 M
4	4309753	Wekiva Trail Segment 2	CR 437	Red Tail Blvd	LC	Mixed Use Trail	PE 2015/16	ROW 2019/20	\$7 M
5	4309752	Wekiva Trail Segment 1	Tremain St	CR 437	LC/MD	Mixed Use Trail	PE 2015/16	ROW 2019/20	\$10 M
6	4354711	South Sumter Connector Trail	Van Fleet Trail	Withlacoochee Trail	FDOT	Mixed Use Trail	PD&E 2016/17 PE 2018/19	ROW 2021/22	\$9 M
7		CR 437 Realignment	Adair Ave	SR 44	LC	Widen to 4 Lanes	N/A	ROW	\$3 M
8		CR 470 - Segment 3	Bay Rd	CR 33	FDOT	Widen to 4 Lanes	PER/PE 2009/10	ROW 2022/23	\$155 K
9		CR 48/470 - Segment 4	CR 33	East of Palatlakaha Bridge	FDOT	Widen to 4 Lanes	PER/PE 2009/10	ROW 2022/23	\$824 K
10	4374641	Eudora Rd Roundabout	Eudora Rd	Old/CR 19A	LC	Roundabout/ Intersection Improvement	PE 2018/19	ROW	\$300 K
11	435859-2, 435859-3, 435859-4, 435859-5, 435859-6	W. SR 50	US 98 (Hernando County)	CR 33 (Lake County)	FDOT	Widen to 4 Lanes	STUDY 2015/16 PE 2018/19	ROW 2020/21	TBD
12	439048-1	East Orange Ave	Fruitwood Ave	Sunrise Ln	LC	New Sidewalk	PE 2021/22	ROW	\$120 K
13	439684-1	Radio Rd (Treadway Elementary)	Silver Bluff	Treadway School Rd	LC New Sidewalk		PE 2021/22	ROW	\$100 K
14	439685-1	CR 561 (Monroe St) Astatula Elementary	Tennessee Ave	CR 48/Florida Ave	LC	New Sidewalk	PE 2021/22	ROW	\$100 K
15	439686-1	CR 44 Bypass/Deland Rd (Eustis Middle School)	East Orange Ave	Cypress Grove Rd	LC	New Sidewalk	PE 2021/22	ROW	\$400 K

Rank	FM Number	Project Name	From	То	Sponsor/ Location	Project Description	Funded Phase(s)	Request for New Funding	Cost Estimate
16	439663-1	Hancock Rd (Lost Lake Elementary)	Sunburst Ln	Greater Pines Blvd	LC	New Sidewalk	PE 2021/22	ROW	\$450 K
17	439683-1	Log House Rd (Pine Ridge Elementary School)	CR 561	Lakeshore Dr	LC	New Sidewalk	PE 2021/22	ROW	\$150 K
18	439687-1	Lakeshore Dr (Pine Ridge Elementary School)	Cherith Ln	Oleander Dr	LC	New Sidewalk	PE 2021/22	ROW	\$100 K

ROW | Right of Way LC | Lake County MD | Mount Dora

Table 4 | Design Projects

Rank	FM Number	Project Name	From	То	Sponsor/ Location	Project Description	Funded Phase(s)	Request for New Funding	Cost Estimate				
1		Sumter County ITS (Pr	nase 2)		SC	ITS	STUDY 2016/17	PE 2020/21 CST 2021/22	PE: \$400 K CST: \$2.8 M				
2	441710-1	Round Lake Rd Extension/CR 439	Lake/ Orange County Line	SR 44	LC	New Alignment/ Add Lanes	PD&E 2018/19	PE	\$2.3 M				
3		Rolling Acres Rd	US 27/US441	CR 466	LC	Widen to 4 Lanes	PD&E 2018/19	PE 2020/21	\$2 M				
4		US 27	SR 44	US 441	LEES	Complete Streets	STUDY 2015/16	PE 2018/19	TBD				
5		Hartwood Marsh Rd	Heritage Hills Blvd	Orange County Line	LC	Paved Shoulders	N/A	PE 2018/19	\$300 K				
6		CR 435	SR 46	Orange County Line	LC	Complete Streets	STUDY 2018/19	PE	\$1.2 M				
7	4363601	Black Bear Scenic Trail	Marion/Lake County Line	Volusia/Lake County Line	FDOT	Suntrail Project	PD&E 2019/20	PE 2023/24	TBD				
8		Peninsula (Captain Haynes) Roadway Extension	Lane Park Rd	Woodlea Rd	TAV	New Roadway	STUDY 2016/17	PE	\$345 K				
9	439756-1	Umatilla SR 19	CR 450-A	Old Mill Stream RV Park	UMA	Complete Streets	STUDY 2016/17	PE 2018/19	TBD				
10		SR 91 (FL TPK)	Minneola Interchange	CR 470	FTE	Widen to 8 Lanes	PD&E	PE	TBD				
11	4349101	SR 91 (FL TPK)	CR 470	SR 25 (US 27) (N)	FTE	Widen to 8 Lanes	PD&E	PE	TBD				
12		SR 91 (FL TPK)	SR 35 (US 301)	CR 470	FTE	Widen to 8 Lanes	PD&E	PE	TBD				
13		Picciola Rd	US 441	Sail Fish Ave	LC	New Sidewalk	STUDY 2017/18	PE	\$115 K				
14		Old US 441	N Disston Ave/ E Alfred St	N McDonald St/ Old 441	TAV/MD	Complete Streets	PER 2008	PE	\$2.1 M				
15		Sorrento Ave	Orange Ave	Hojin St	LC	Complete Streets	STUDY	PE 2018/19	\$1 M				
16		Hooks St	Hancock Rd	Hartle Rd	LC	Widen to 4 Lanes	N/A	PE	\$1.1 M				
17		Hammock Ridge Roundabout	Hammock Ridge	Lakeshore Dr	LC	Roundabout Design	STUDY	PE	\$325 K				
18		CR 561A	CR 561	N Hancock Rd	LC Paved Shoulders		LC Paved Shoulders		LC Paved Shoulders		N/A	PE	\$500 K
19		Round Lake Rd Roundabout	Round Lake Rd	at Wolfbranch Rd	LC	Roundabout	N/A	PE	\$500 K				

Rank	FM Number	Project Name	From	То	Sponsor/ Location	Project Description	Funded Phase(s)	Request for New Funding	Cost Estimate
20	4357231	Wellness Way	US 27	SR 429	LC	New Road, Alternative Corridor N/A Evaluation		PE	TBD
21		Lakeshore Dr	Hammock Ridge	Hooks St	LC New Sidewalk		N/A	PE	\$250 K
22		Intelligent Transportation System (ITS)	LC	Initial Deployment	N/A	PE	\$60 K		
23		Intelligent Transportation	on System (ITS)		LC	ITS Fiber Infrastructure	N/A	PE	\$876 K
24		East Ave			Grand Hwy	Minnehaha Ave	CLR	Complete Streets	STUDY 2018/19
25		US 301	Cleveland Ave (C- 466A)	Huey St (C-44A)	WW	Complete Streets	STUDY 2018/19	PE	TBD
26		Sumter County ITS (Phase 3)	SC	ITS	STUDY 2016/17	PE 2022/23 CST 2023/24	TBD		

PE | Preliminary Engineering (Design)

CLR | Clermont

FTE | Florida Turnpike Enterprise

LC | Lake County

LEES | Leesburg

MD | Mount Dora

SC | Sumter County

TAV | Tavares

UMA | Umatilla

Table 5 | PD&E Projects

Rank	FM Number	Project Name	From	То	Sponsor/ Location	Project Description	Funded Phase(s)	Request for New Funding	Cost Estimate
1	435740-1	US 27 & SR 44			FDOT	Intersection Improvement	STUDY 2013/14 PER 2014/15	PD&E 2018/19	TBD
2		US 27	CR 561 (S)	Florida's Turnpike North Ramps		Widen to 6 Lanes	N/A	PD&E 2018/19	TBD
3		Hartle Rd/ CR 455	Magnolia Island Blvd	Hartwood Marsh Rd	LC	Widen to 4 Lanes	N/A	PD&E	\$500 K
4	441626-1	North Lake Trail	CR 450	SR 40	UMA	New Trail	STUDY	PD&E 2020/21	\$2.2M
5		SR 44	SR 44 & Orange Ave	CR 46A	FDOT	Widen to 4 Lanes	N/A	PD&E 2018/19	TBD
6		SR 19	SR 50	CR 455	FDOT	Widen to 4 Lanes	N/A	PD&E 2020/21	TBD
7		Fosgate Rd Extension and Bridge	Citrus Grove Rd	Blackstill Lake Rd	FTE	New Roadway and Bridge	N/A	PD&E	TBD
8		Hartwood Marsh Rd	US 27	Savanna Ridge Ln (Proposed CR 455 Extension)	LC	New 4 Lane Road	N/A	PD&E	\$925 K
9		CR 561A	CR 561	CR 455	LC	Realignment of CR 561A W/CR 561 & Roundabout	STUDY	PD&E	\$750 K

PD&E | Project Development & Environmental Study

FTE | Florida Turnpike Enterprise

GRV | Groveland

LC | Lake County

UMA | Umatilla

Table 6 | Planning Study Projects

Rank	FM Number	Project Name	From	То	Sponsor/ Location	Project Description	Funded Phase(s)	Request for New Funding	Cost Estimate
1		Webster SR 471	CR 478A	NW 10th Ave/ CR 730	WEB	Complete Streets	N/A	STUDY 2018/19	\$104k
2		Wolf Branch Innovation Blvd	CR 437	Round Lake Rd	MD	New 4 Lane Road	N/A	STUDY 2018/19	\$200k
3		Orange St & Broad St (SR 50)	Alabama Ave	Illinois St	GRV	Complete Streets	N/A	STUDY 2018/19	\$75k
4		Eustis SR 19 Complete Streets			EUS Complete Streets		N/A	STUDY 2018/19	\$228K
5		West Main St Improvements	CR 468	US 27	LEES	Curb & Gutter, ADA Upgrade, On Street Parking	N/A	STUDY 2018/19	\$100 K
6		East Main St Improvements	Canal St	SR 44	LEES	Curb & Gutter, ADA Upgrade, On Street Parking	N/A	STUDY 2019/20	\$113 K
7		I-75 Exit 309 Sumter Sc	cenic Byway Project		SUMTER SCENIC BYWAY/ SC	Enhance Interstate Exit to National Cemetery	N/A	STUDY 2018/19	\$78 K
8		Lake Denham Trail	Trail Head at W Main St Leesburg	SR 50	LEES	New Trail	N/A	STUDY 2019/20	\$156K
9		SR 50 Complete Streets	CR 561 (12th St)	East Avenue	CLR	Complete Streets	N/A	STUDY FY 2018/19	\$254K
10		Tav-Dora Trail Study	Wooton Park, Tavares	Tremain St Trestle, Mount Dora	TAV, MD, LC	New Trail	N/A	STUDY	TBD
11		Cagan's Crossing Pede	estrian Overpass		LC	US 27 Pedestrian Overpass	N/A	STUDY	TBD

CLR | Clermont

EUS | Eustis

GRV | Groveland

LC | Lake County

LEES | Leesburg

MD | Mount Dora

SC | Sumter County

Table 7 | Candidate Projects

Project Name	From	То	Sponsor/ Location	Project Description	Funded Phase(s)	Request for New Funding	Cost Estimate
Fosgate Rd Extension	Grassy Lake Rd	US 27	MIN	New Road			
Montverde Greenway Trail Extension	Existing Greenway Trail Terminus	Stretcher Property	MON	3,042 FT Extension to Existing Trail	N/A	STUDY 2018/19	\$50 K

LC | Lake County MIN | Minneola

MON | Montverde

FASTact – FDOT Performance Measures on the May Board Agenda for Review and Approval

Performance Measure and Target Setting Reporting Requirements

The Moving Ahead for Progress in the 21st Century (MAP-21) highway program transitioned to a performance and outcome-based program. States and MPOs are to invest resources in projects to achieve individual targets that collectively will make progress toward national goals. Its successor, the Fixing America's Surface Transportation (FAST) Act, continued these performance requirements.

The MAP-21/FAST Act requires the states and MPOs to submit performance measures in six areas: safety, pavements, bridge condition, system performance, freight movement, and congestion mitigation/air quality. The Forecasting and Trends Office at FDOT has the lead responsibility for the system performance, freight movement, and congestion mitigation measures—referred to as PM3.

Effective May 20, 2017, FHWA completed final rulemaking on the PM3 requirements of MAP-21 and the FAST Act. This rule establishes the following mobility system performance measures and reporting requirements for each state and MPO. The measures include:

- Percent of Person-Miles Traveled on the Interstate System That Are Reliable
- Percent of Person-Miles Traveled on the Non-Interstate NHS That Are Reliable

Together, they are the Travel Time Reliability system performance measures. These reliability measures compare the longer trip travel times to the time normally expected by the typical user of the roadway. The reliability measures focus on travel time variability and reflects the consistency of trip time durations.

To assess the performance of freight movement on the interstate system the following measure is required:

 Truck Travel Time Reliability Index – this measure reflects the consistency of travel time as experienced by shippers and suppliers.

The congestion mitigation/air quality measures are not required in Florida as no area of the state is designated a non-attainment or maintenance area for ozone, carbon monoxide, or particulate matter.

State Reporting Requirements

The first performance period begins on January 1, 2018 and ends on December 31, 2021. For each 4-year performance period, the following reports are required:

State DOT Baseline Performance Period Report – due on Oct 1, 2018

- To include state two-year targets for the interstate travel time reliability performance measure and the Truck Travel Time Reliability Index and state 4-year targets for all measures. A two-year state target for the Non-Interstate travel time reliability performance measure is not required at this time.
- To include baseline performance derived from the latest data collected through the beginning date of the performance period (January 1, 2018) for each target.

State DOT Mid Period Report – due on October 1, 2020

- Two-year performance derived from the latest data collected through the midpoint of the performance period (December 31, 2020) for each target
- Four-year targets can be adjusted at this time.

State DOT Full Period Report – due on October 1, 2022

• To include performance derived from the latest data collected through the end of the performance period (December 31, 2021) for each target.

Annual HPMS Report: By June 15, 2018, and annually thereafter, State DOTs are required to report the reliability measures for the previous calendar year's data in HPMS.

Establishment of Targets

FDOT is required to establish a four-year target for each measure. Two-year targets are required for the state for interstate travel time reliability performance measure and the Truck Travel Time Index. A two-year target for the Non-Interstate travel time reliability performance measure is not required at this time.

The state targets are to be set no later than May 20, 2018. MPOs have up to 180 days after the state targets have been reported to set four-year targets. These targets will be reported by FDOT.

MPO Reporting Requirements

For the purposes of PM3, MPOs shall report baseline performance and progress toward the achievement of their fouryear targets in a performance report in the metropolitan transportation plan in accordance with <u>part 450 – the</u> <u>Planning Rule</u>.

FDOT-MPO Coordination

FDOT and the MPOs have been coordinating on mobility performance measures soon after the adoption of MAP-21. It is the intent of FDOT to provide all required PM3 measures to each MPO.

For More Information https://www.fhwa.dot.gov/map21/.







Lake-Sumter MPO TAC Meeting

Lake-Sumter MPO Offices May 9, 2018

AGENDA

- Introductions
- Study Purpose & Scope
- Study Benefits & Schedule
- Coordination with Other Studies & Plans
- > Travel Pattern and Market Analysis
 - MPO / TPO urbanized area
 - County to County
 - Top 10 Major Activity Centers
- Identification of High Capacity Corridors Local Context
- Summary of Work Completed to Date
- > Initial Presentation of Conceptual Regional Transit Vision Framework
- Next Steps



STUDY PURPOSE

- Establish a Base Transit Condition / Identify Gaps
- Identify Existing and Future Funding Gaps
 - Identify Potential Funding Sources
- Analyze Existing Transit Supportive Plans and Policies
- **4** Estimate Regional Desire Lines
 - Estimate Transit Market Demand-Patronage Forecast Ranges (2040/2060)
 - Identify Strong Candidate Corridors for Higher Capacity Transit
- 5 Identify of the Conceptual Regional Transit Vision Framework
 - Identify Interim and Long Term High Priority Transit Investments
 - Develop Strategies for Advancing Conceptual Regional Transit Vision Framework

Study Scope

- > Task 1: Data Collection
- > Task 2: Transit Investment And Policy Assessment
- Task 3: Regional Travel Pattern And Market Analysis
- > Task 4: Regional Transit Vision Framework
- Task 5: Study Coordination/Meetings



RTS Benefits

- > Assist in implementing new MPO coordination and tourism regulations
- > Identify and coordinate cross-jurisdictional regional transit projects
- Establish base future transit projects (2030)
- Identify future (2040/2060) transit projects and gap between base and future
- Provide a reasonable method to identify "buildable" transit projects
- Provide a suggested strategy to prioritize and implement regional transit projects
- > Provide information and analysis that will assist immediate projects with FTA new/small starts process (land use/finance)



RTS Schedule

					20	16										20	17							2018	3
Project Task	1	2	3	4	5	6	7	8	9	10	11	12	13	14	15	16	17	18	19	20	21	22	23	24	25
	M	A	M	J	J	A	S	0	N	D	J	F	M	A	M	J	J	A	S	0	N	D	J	F	M
Regional Transit Study																									
Notice to Proceed										N															
Task 1: Data Collection)											
Task 2: Transit Investment and Policy Assessment																									
Task 3: Regional Travel Pattern and Market Analysis																•									
Task 4: Regional Transit Vision Framework																									

Legend		
Notice to Proceed	N	
Ouration of Task for RTS		



Project Advisory Group (PAG)

Name	Agency / Organization	Title
Virginia Whittington	MetroPlan Orlando	Director of Regional Partnerships
Harry Barley	MetroPlan Orlando	Executive Director
Bob Kamm	Space Coast TPO	Executive Director
Lois Bollenback	River to Sea TPO	Executive Director
Michael Daniels	Ocala Marion TPO	Executive Director
Mike Woods	Lake~Sumter MPO	Executive Director
Ronnie Blackshear	Polk TPO	Director
Jennifer Carver	FDOT - Central Office Representative	Statewide Growth Management Coordinator
Brenda Young	FDOT - District Five Representative	Passenger Operations Manager
Paul Simmons	FDOT - District One Representative	Intermodal System Development Manager

Meeting

PAG Meeting	Date	Alliance Meeting
Kick-Off	October 14, 2016	*
2	January 13, 2016	*
3	April 21, 2017	*
4	July 14, 2017	
5	October 3, 2017	
6	January 19, 2018	*

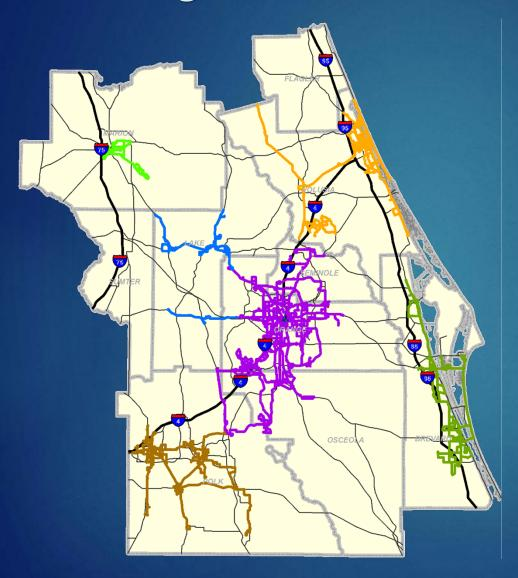


Coordination with Other Studies & Plans

- MPO/TPO LRTP Cost Feasible / Needs Networks
- Transit Agency Transit Development Plans
- East Central Florida Corridor Evaluation Study
- Districtwide Multimodal Assessment
- SIS Needs Plan
- ➤ How Shall We Grow: A Shared Vision for Central Florida
- FDOT Intercity Bus Services
- Comprehensive Plans
- North Ranch Master Plan

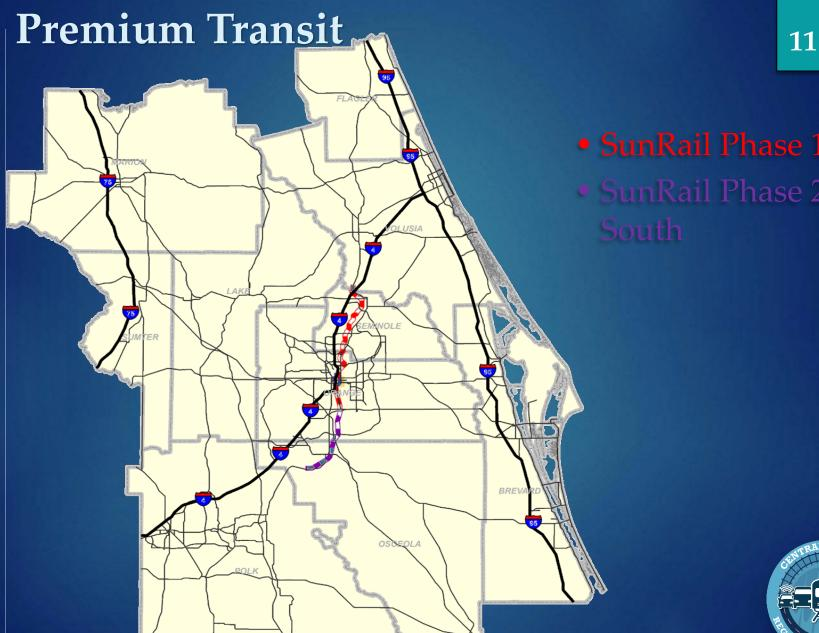


Existing Transit Routes



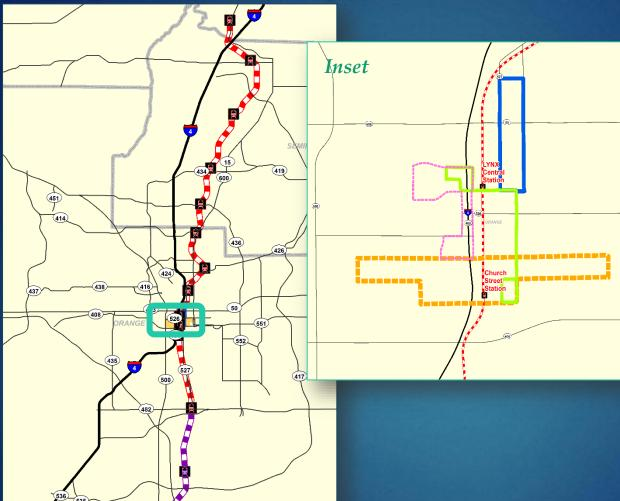
- SunTran Marion
- Votran Volusia
- LakeXpress Lake
- Sumter County Transit
- LYNX Seminole, Orange
 & Osceola
- Winter Haven Area Transit
- Citrus Connection
- Space Coast Area Transit







Premium Transit



- SunRail Phase 1
- SunRail Phase 2South
- LYMMO Lime
- LYMMO Orange Downtown
- LYMMO Orange North Quarter
- LYMMO Grapefruit



Cost Feasible Network



- Cost Feasible Network
- SunRail Phase 2 North

Ocala / Marion TPO

- SE LRT
- SE Commuter Rail
- SE BRT CR 464
- SE BRT US 27 / US 441

MetroPlan Orlando

- 2030 LYNX Vision Corridors high capacity only
- US 192
- US 441
- SR 436
- SR 50
- OIA Connector
- BrightLine (private)

River To Sea TPO

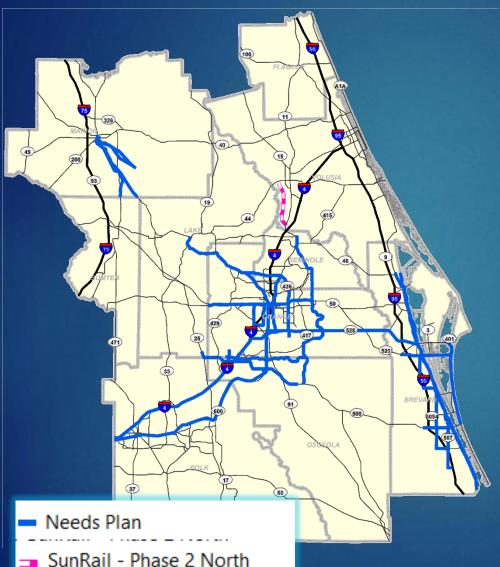
• SunRail Phase 2 North

Polk County TPO

SunRail Extension to Lakeland



Needs Network



MetroPlan Orlando

- NW Corridor Extension to Tavares
- HSR Orlando to Tampa

Polk County TPO

- SunRail Extension to Hillsborough County Line
- HSR Orlando to Tampa

Space Coast TPO

- US 1 / FEC Commuter Rail
- US 1 BRT
- SR 520 BRT
- Fiske/Stadium BRT
- Wickham/Minton BRT
- Babcock BRT
- SR A1A BRT
- US 192 BRT



Regional Gaps



- Ocala / Marion Lake / Orange County
- Ocala / Marion Volusia
 County
- East-West Volusia County
- Seminole County Brevard County
- Orange County Brevard County
- Osceola County Brevard County
- Polk County Lake County

Needs Plan

SunRail - Phase 2 North

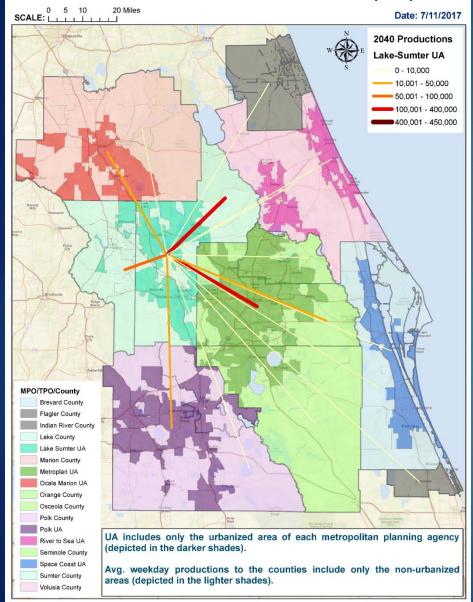
TRAVEL PATTERN AND MARKET ANALYSIS

- > 2040 / 2060 Travel Market Demand (Source: CFRPM v6.1)
- > 2040 and 2060 Regional Desire Lines 3 Levels of Travel Analysis
 - MPO/TPO Urbanized Area
 - County to County
 - Top 10 Major Activity Centers



15

2040 Average Weekday Productions from Lake-Sumter Urbanized Area (UA)*



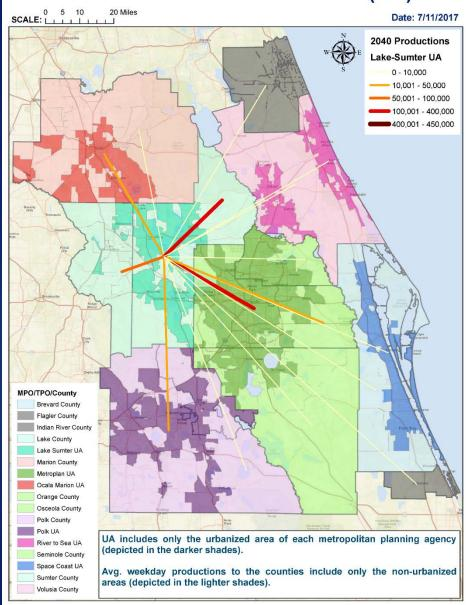
^{* 2040} Lake-Sumter UA to Lake-Sumter UA avg. weekday productions = 891,473. Source: CFRPM v6.1

MPO/TPO Urbanized Area

- MPO/TPO Urbanized Areas to:
 - Non-Urbanized Area (Counties)
 - Other Urbanized Areas
- Intra Lake-SumterUrbanized Area TripVolumes noted at bottom of maps
- 2040 & 2060 Trip Productions

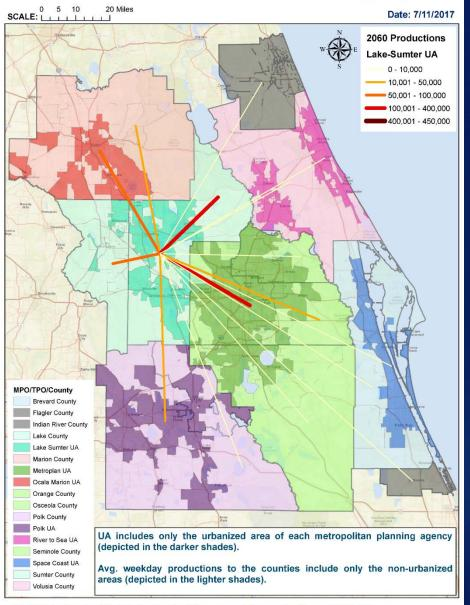


2040 Average Weekday Productions from Lake-Sumter Urbanized Area (UA)*



^{* 2040} Lake-Sumter UA to Lake-Sumter UA avg. weekday productions = 891,473. Source: CFRPM v6.1

2060 Average Weekday Productions from Lake-Sumter Urbanized Area (UA)*



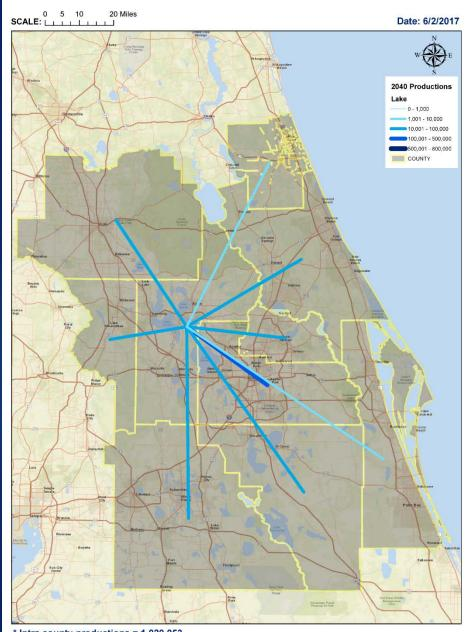
^{* 2060} Lake-Sumter UA to Lake-Sumter UA avg. weekday productions = 1,091,609. 2040 Lake-Sumter UA to Lake-Sumter UA avg. weekday productions = 891,473. Source: CFRPM v6.1

MPO/TPO Urbanized Area 2040 Trip Productions

TRIPS	From Urban Area / Non- Urban Area (County)	To Urban Area / Non- Urban Area (County)	
332,009	MetroPlan UA	Orange County	
261,636	Polk County	Polk UA	
249,012	Orange County	MetroPlan UA	
241,206	Osceola County	MetroPlan UA	
219,020	Polk UA	Polk County	
212,235	Space Coast UA	Brevard County	
187,301	Brevard County	Space Coast UA	
181,223	River To Sea UA	Volusia County	
164,532	Marion County	Ocala Marion UA	
156,162	Volusia County	River To Sea UA	
155,075	Ocala Marion UA	Marion County	
144,588	MetroPlan UA	Osceola County	
133,203	Lake County	Lake Sumter UA	
111,370	Lake Sumter UA	Lake County	
104,868	Lake Sumter UA	MetroPlan UA	
103,374	River To Sea UA	MetroPlan UA	



2040 Productions from Lake County*



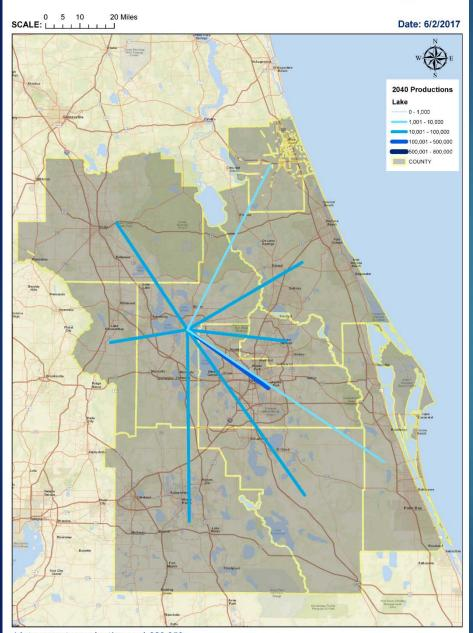
* Intra county productions = 1,020,053.

County to County

- ➤ Inter County Trips
- Intra County TripVolumes noted at bottom of map
- > 2040 & 2060 Trip Productions

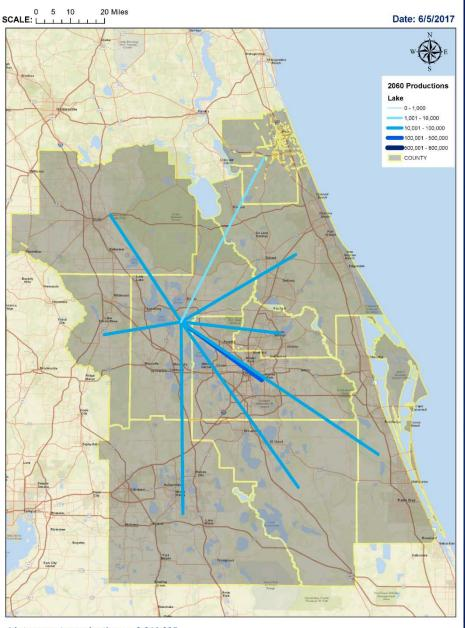


2040 Productions from Lake County*



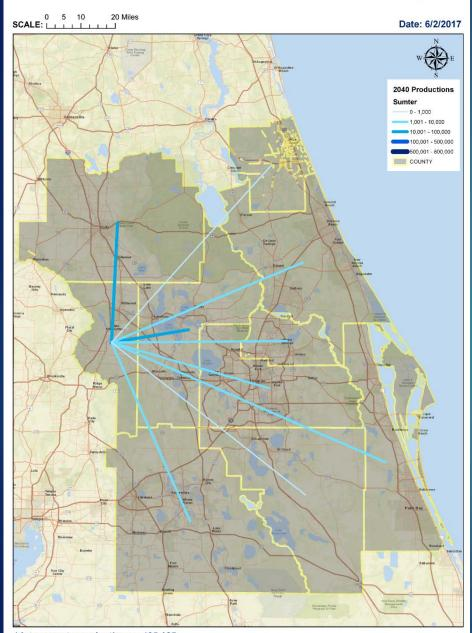
* Intra county productions = 1,020,053.

2060 Productions from Lake County*



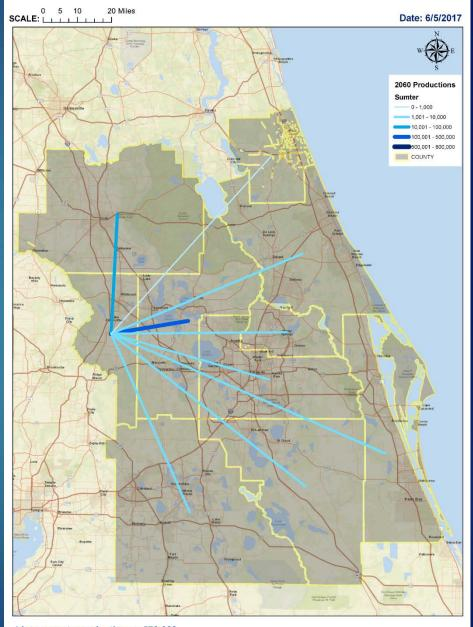
^{*} Intra county productions = 3,241,335

2040 Productions from Sumter County*



* Intra county productions = 405,125.

2060 Productions from Sumter County*



^{*} Intra county productions = 579,620

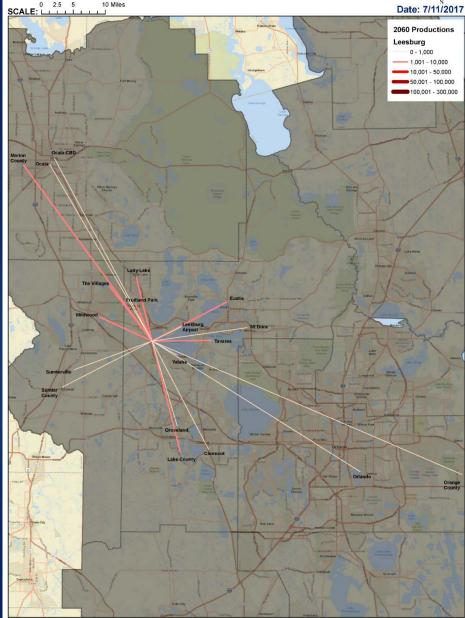
County to County 2040 & 2060 Trip Productions > 100K

2040 TRIPS	2060 TRIPS	From County	To County
696,188	799,462	Osceola	Orange
497,545	507,060	Seminole	Orange
359,917	453,139	Orange	Seminole
235,904	315,795	Orange	Osceola
147,885	183,877	Lake	Orange
116,729	147,727	Polk	Orange
111,713	146,392	Osceola	Polk
105,708	133,633	Orange	Lake
103,247	123,878	Flagler	Volusia
<100K	117,627	Sumter	Lake
<100K	101,410	Volusia	Seminole
<100K	100,863	Polk	Osceola



Top 20 2040 Productions from Leesburg*





*Rank 13 - Represents 96% of person trips from Leesburg. Intra district productions = 57,773.

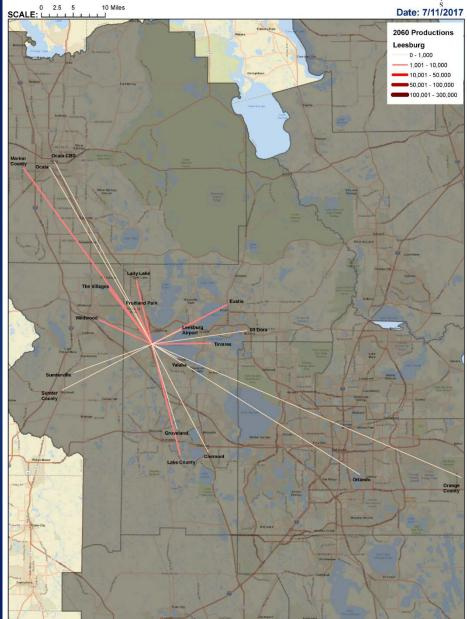
Major Activity Centers

- Top 10 Major Activity Centers
 - Top 20 TripProductions
- Percentage of person trips represented by all district trips (noted at bottom of map)
- > 2040 & 2060 Trip Productions



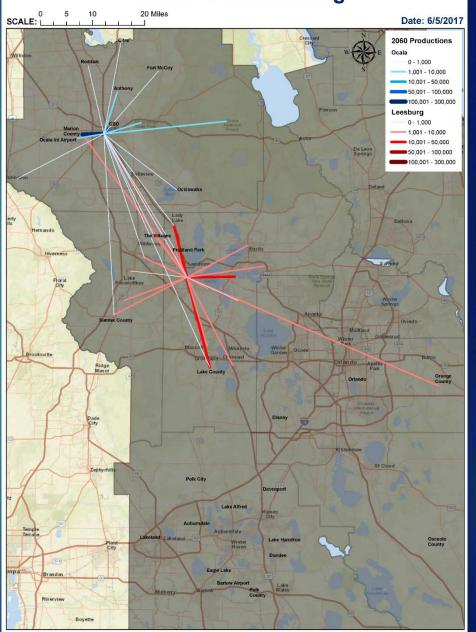
Top 20 2040 Productions from Leesburg*





*Rank 13 - Represents 96% of person trips from Leesburg. Intra district productions = 57,773.

Top 20 2060 Productions from Ocala⁸ and Leesburg¹⁰



Rank 8 - Represents 99% of person trips from Ocala. Intra district productions = 160,660.

Rank 10 - Represents 96% of person trips from Leesburg. Intra district productions = 196,764.

Top 10 Major Activity Centers

Year 2040

- 1. Orlando
- 2. Lakeland
- 3. Daytona Beach
- 4. Kissimmee
- 5. Palm Bay
- 6. Winter Haven
- 7. Disney
- 8. Palm Coast
- 9. Ocala
- 10. Melbourne

Year 2060

- 1. Orlando
- 2. Lakeland
- 3. Daytona Beach
- 4. Disney
- 5. Kissimmee
- 6. Palm Bay
- 7. Winter Haven
- 8. Ocala
- 9. Palm Coast
- 10. Leesburg

13. Leesburg

12. Melbourne



Top 10 Major Activity Centers

Year 2040: 125,449 Trips – Orange County to Orlando

Year 2060: 12 Activity Center to Activity Center > 100K

2040 TRIPS	2060 TRIPS	From Activity Center	To Activity Center
125,449	397,062	Orange County	Orlando
<100K	280,440	Orlando	Orange County
<100K	207,029	Marion County	Ocala
<100K	198,460	Polk County	Lakeland
<100K	181,099	Osceola County	Orange County
<100K	169,134	Orange County	Disney
<100K	143,611	Orlando	Orlando CBD
<100K	137,452	Osceola County	Disney
<100K	120,877	Lakeland	Polk County
<100K	114,649	Osceola County	Kissimmee
<100K	104,489	Ocala	Marion County
<100K	102,729	Orange County	Orlando CBD



Findings

- No significant Regional Travel Markets justifying Major 10 County Transit Capital Investment
 - No regional travel markets exceeding 100k daily trips threshold
- Regional Service Demand valid for supportive transit services
 - Enhance Regional and Local bus networks
 - Support Current and Future Private Providers
 - Enhance network with sub-regional and market driven capital infrastructure investments
- Significant Local Travel Markets within urbanized areas
 - Several localized urban area to county travel markets exceeding 100k daily trips threshold
- Existing SunRail corridor support future Orlando Urban Area and Regional north-south demands
 - Build upon this corridor investment for significant Intra-Urban area investments



Summary of Work Completed to Date

- 1. Base Conditions/Databases
- 2. Assessment of MPO/TPO Plans and Programs
- Assessment of Transit Agency Plans and Programs
- 4. Projected 2040/2060 Travel Desire Lines between:
 - MPO/TPOs
 - Counties
 - Major Activity Centers
- 5. Assessment of Local Land Use Plans and Land Development Policies
- 6. Assessment of Transit Funding and Presentation of Potential Sources



Conceptual Regional Transit Vision Framework

SUNRAIL

- > The extension of the SunRail commuter rail system into Polk County, with future stations at Haines City, Auburndale and Lakeland.
- > The extension of SunRail to DeLand in Volusia County.

BRIGHTLINE

- From a local standpoint, possible commuter rail along the FEC corridor, with the Brevard TPO plan proposed regional commuter rail stops at the rail stations in Titusville, Cocoa, Eau Gallie, Melbourne and Palm Bay; and potential new station locations at Melbourne International Airport and the Space Coast Regional Airport in Titusville.
- For the Regional Transit Vision Framework, a future Brightline intercity rail station near Cocoa (possibly at the Brevard identified Clearlake Road location), and another near midpoint along SR 528 to serve the Northeast Sector/Ranch development.

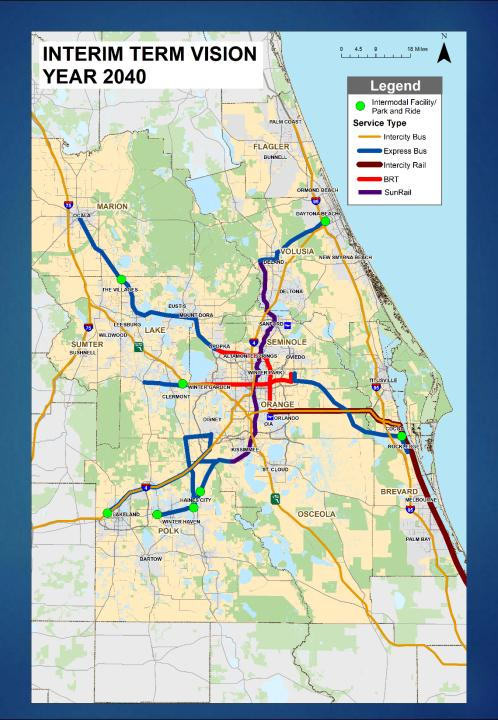
PRIVATE BUS

As noted in MPO/TPO plans in handout.

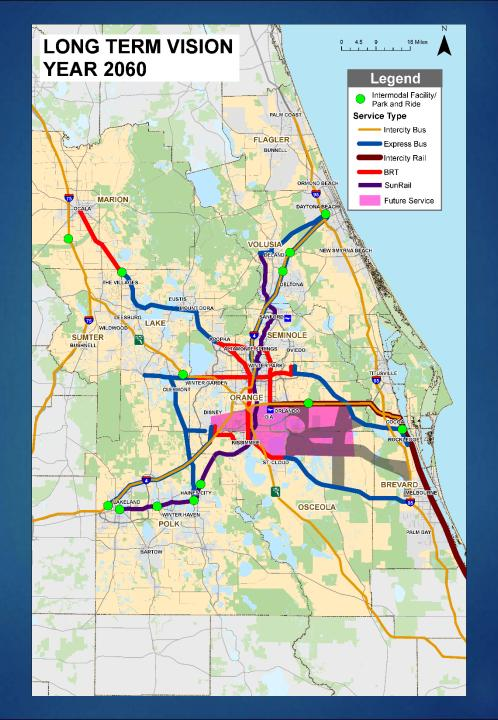
MPO/TPO ELEMENTS

> 2040/2060 Graphics on screen and handout.











Next Steps/Path Forward

- MPO / TPO Staff to Present to Technical Committees
- ➤ Present to MPO/TPO Boards
- Produce Final Draft for PAG Review
- Present Final Plan to PAG; then MPO Alliance



Thank You!

