

# Governing Board Agenda

Date | Time: August 26, 2020 | 2 PM

### 2 p.m. Call to Order by the Chair

- A. Invocation / Pledge of Allegiance
- B. Proper Noticing
- **C.** Roll Call Determination of Quorum
- D. Chair's Announcements

## I. UPDATE

Proposed revisions to today's Agenda

## II. OPPORTUNITY FOR PUBLIC COMMENT (on Agenda or general comments)

At this point in the meeting, the Board will hear questions, comments, and concerns from the citizens. If the issue raised is not on today's Agenda, action will not be taken by the Board at this meeting. Questions may be answered by staff or referred for appropriate staff action. If further action is necessary, the item may be placed on a future Governing Board agenda. Public comment shall be limited to three minutes per person.

## III. CONSENT AGENDA

## TAB 1 Approval is requested of the following items:

- A. Consideration to approve, June 24, 2020, MPO Governing Board Meeting Minutes ATTACHMENT: June 24, 2020, MPO Governing Board Meeting Minutes
- **B.** Consideration to Finalize Year End adjustments for the FY 2019/20 MPO Budget ending June 30, 2020. Amends the FY 2020/21 Budget for the carryforward of FY 2019/20 Funds and other miscellaneous adjustments. This action closes out last year's budget. Budget Revision Notes: *Revenues are being adjusted for unanticipated additional revenue sources or carryforward amounts from a prior year grant. Expenditures are adjusted for an offsetting amount to reflect where the revenue will be expended. Transportation Management Fee budgeted revenues and expenditures are being adjusted to reflect the phase-out of this category of service.*

## ATTACHMENT: Final Year-End adjustments for the FY 2019/20 MPO Budget ending June 30, 2020.

- **C.** Reappoint Ms. Bonnie Cowie to the Sumter County Transportation Disadvantaged Coordinating Board (TDCB) as the <u>Citizen Advocate, who is a User of the System</u>. Ms. Cowie has been on the Sumter TDCB since 2010.
- **D.** Consideration to accept the financial report as presented by Milestone Professional Services. Milestone's financial report is attached for review.

ATTACHMENT: Milestone Financial Report for April 1, 2020 – June 30, 2020.



Lake-Sumter MPO Governing Board Agenda

Date | Time: August 26, 2020 | 2 PM

- **E.** Recommend Amending the FY 2020/21 2021/22 Unified Planning Work Program (UPWP) to add text and funds for Janitorial Services at the new Lake~Sumter MPO office.
- **F.** Consideration of Resolution 2020-12 Declaring October 15, 2020, as "Blind American's Equality Day" in the Lake County and Sumter Counties.

Staff recommends the approval of the Consent Agenda as presented.

## **IV.** ACTION ITEMS

TAB 2 Approval of Resolution 2020-11. FY 2020/21-2024/25 Transportation Improvement Program (TIP) Annual Roll Forward Amendment to the adopted TIP. This is a routine, annual process to assist the MPO in identifying projects that were not committed in the previous fiscal year. During the three-month gap between the start of the State fiscal year (July 1) and the beginning of the Federal fiscal year (October 1), FHWA and FTA regard the old STIP and TIPs as being in effect. Therefore, if there was a project in any of the four Federally recognized years of the old TIP that did not get authorized by June 30, the project can still be authorized based on the old TIP, as long as the request is made between July 1 and September 30. There is no need to amend the old TIP. There is still a need, however, to ensure such projects are in the new TIP if the projects are to be authorized after September 30. This is accomplished through the Roll Forward TIP Amendment mentioned above and must occur before October 1.

## ATTACHMENTS: FDOT Roll Forward Report and FDOT request to Amend the Lake~Sumter MPO TIP.

Staff recommends approval of Resolution 2020-11 Amending the FY 2020/21 – 2024/25 TIP to add the roll forward projects listed in the Roll Forward Report.

Roll call vote required

## TAB 3 Approval of the Update to the Public Participation Plan (PPP) and Closing the Public Review Period for the Update to the PPP.

Approval Resolution, 2020 – 10, Updating the Public Participation Plan and supporting documents, Limited English Proficiency Plan, Title VI Non-Discrimination Plan, and the Disadvantaged Business Enterprise Plan. Consultant Project Manager Michelle Kendall, WSP, will present the Updated Plan to the Board for review and approval.

Attachments: Link: Updated Public Participation Plan, Link: Limited English Proficiency Plan, Link: Title VI Nondiscrimination Plan, Link: Disadvantaged Business Enterprise Plan.

Staff recommends Approval of Resolution 2020-10 approving the PPP and supporting documents and closing the public review period.

## V. DISCUSSION ITEMS

TAB 4



## Lake-Sumter MPO Governing Board Agenda

*Date | Time:* August 26, 2020 | 2 PM

A. Consideration of the 2045 Long-Range Transportation Plan Needs Assessment and Preliminary Cost Feasible Plan. <u>No action required</u>

Among the most important tasks undertaken by any MPO is the development and adoption of a Long-Range Transportation Plan (LRTP). One reason why the LRTP is essential is that a roadway widening or other major transportation projects must first be identified in the MPO's Long Range Transportation Plan before it can receive state and federal funding. To reflect changing conditions, new Long Range Transportation Plan Updates must be adopted every five years and typically cover a 25-year planning horizon. Under Florida law, the Lake-Sumter MPO must adopt its 2045 LRTP Update by December of 2020.

The 2045 LRTP is being prepared by Kimley-Horn and Associates, one of the MPO's general planning consultants. So far, Kimley-Horn has developed a Public Involvement Plan, Goals, Objectives, Policies, and Performance Measures, and a fiscal resources summary.

Using projected 2045 socioeconomic data, the consultant ran the regional travel demand model (known as the Central Florida Regional Planning Model) with the Existing plus Committed (E+C) road network. The Existing plus Committed road network is defined as all roadways that exist in the county today, plus those roadways that will be constructed in the next five years.

Recently, the MPO's LRTP consultant developed a preliminary needs assessment for 2045. As expected, the Central Florida Regional Planning Model shows that the projected growth between now and 2045 will result in congestion on the existing roadway system if no roadway improvements (other than those already committed) are made. The MPO and its consultant have also been refining the needs assessment, performing additional analysis, and developing a base needs a network, as well as a number of needs, plan alternatives which, when combined with the base needs a network, will constitute the final 2045 Long-Range Transportation Plan – Needs Assessment. The needs assessment is a critical element in the development of the LRTP Cost Feasible Plan. The Preliminary Cost Feasible Plan was guided by the most recent Strategic Intermodal System (SIS) revised Cost Feasible Plan, Lake-Sumter MPO List of Priority Projects (LOPP), and previously adopted 2040 LRTP.

- i. Project Consultant will present the following materials at the meeting:
- ii. Overview of the Long-Range Transportation Plan Process
- iii. Overview of the Highway Needs Assessment
- iv. Introduction of the Preliminary Cost Feasible Plan for the State Highway System (Strategic Intermodal System (SIS) and Other Roadways/Other Arterials Funding Only)

ATTACHMENTS: (1) DRAFT 2045 Long-Range Transportation Plan Needs Assessment and Preliminary Cost Feasible Plan. (2) FDOT Revenue Estimating Conference Transportation Revenues Executive Summary – August 7, 2020. (3) DRAFT FDOT D5 SIS Cost Feasible Plan

## **VI.** PRESENTATIONS:



## Lake-Sumter MPO Governing Board Agenda

Date | Time: August 26, 2020 | 2 PM

A. City of Wildwood, US 301 Complete Streets Study Final Recommendations. Presented by Consultant Project Manager Jamie Krzeminski, PE, PTOE, Senior Transportation Engineer, and Melania Peavy, Director of Development Services for the City of Wildwood. Link: US 301 Wildwood Complete Streets Study Webpage

PROJECT PURPOSE By building on the City's Unity, Enhancement and Redevelopment Action Plan (UERAP) and Lake~Sumter MPO's Safe Schools Access Transportation Study, this project will provide a recommended Complete Streets concept plan for Main Street (US 301) that provides for a safe, comfortable, and welcoming environment and fulfill the UERAP vision of "A thriving, interconnected Downtown District that draws people in and encourages them to stay."

### B. Florida Department of Transportation – I-75 Forward

Presenters: Steve Schnell (HDR) and Mary McGehee (FDOT) i-75 PD&E Studies Florida Turnpike to SR 200 and SR 200 to CR 234, Sumter, Marion, and Alachua Counties.

ATTACHMENT: I-75 PD&E Studies, Florida's Turnpike to SR 200, and SR 200 to CR 234. Sumter, Marion, and Alachua Counties

## VII. REPORTS

- A. Transportation Agency Reports
  - 1. FDOT Project Status Report Attached
  - 2. Florida Turnpike Enterprise (FTE) Attached
  - 3. Central Florida Expressway (CFX) No Report
  - 4. County Transit Report Lake County Transit Report Attached
  - 5. County Public Works Report No Reports

## **VIII.** INFORMATION ITEMS:

- A. Link: Lake~Sumter MPO 2020 List of Priority Projects Final Report
- B. Link: Lake~Sumter MPO 2020 List of Priority Projects Top 20 Flyer

## IX. ADJOURNMENT NEXT MEETING: OCTOBER 28, 2020 @ 2PM,

Pursuant to the provisions of Chapter 286, Florida Statutes, Section 286.0105, if any person decides to appeal any decision made by the above named Board with respect to any matter considered at the meeting, he or she may need to ensure that a verbatim record of the proceedings is made, which record includes the testimony and evidence upon which the appeal is to be based. All interested citizens are welcome to attend. Persons with disabilities needing assistance to participate in any of the proceedings should contact (352) 315-0170, 48 hours in advance of the meeting.



MEETING MINUTES Wednesday, June 24, 2020 Lake~Sumter MPO 225 W. Guava Street, Suite 217 Lady Lake, FL 32159

## Members Present:

Commissioner Tim Sullivan Commissioner Wendy Breeden Commissioner Leslie Campione (Chair) Commissioner Josh Blake (2<sup>nd</sup> Vice Chair) Commissioner Don Burgess (Chair Elect) **Councilmember Jim Purvis** City Commissioner Robert Morin City Commissioner Dan Robuck Mayor Cathy Hoechst City Commissioner John Mobilian (Lake At Large Rep) Mayor Evelyn Wilson Councilor Ed Conroy Mayor Mike Sykes Councilmember Katherine Adams City Commissioner Joe Elliott Board Member Sandy Gamble Board Member Christine Norris

## Members Absent:

Commissioner Sean Parks Commissioner Doug Gilpin Mayor Jim Richards (1st Vice Chair) Mayor Pat Kelley Councilmember Roy Stevenson Vice-Mayor Mitchell Mack Mayor Joe Wynkoop Mayor Bil Spaude Councilmember Clay Godwin Councilmember Clay Godwin Councilman Ana Vigoa Matt Schwerin \*Denotes non-voting members \*\*Denotes ex-officio, non-voting member

## <u>Staff:</u>

Mike Woods Doris LeMay Diana Johnson Representing: Lake County BCC Lake County BCC Lake County BCC Lake County BCC Sumter County BCC City of Clermont City of Eustis City of Leesburg City of Mount Dora City of Fruitland Park City of Groveland \* Town of Howey-in-the-Hills\* City of Mascotte\* City of Umatilla\* City of Wildwood\* Lake County Schools\*\* Sumter County Schools\*\*

Lake County BCC Sumter County BCC Town of Lady Lake City of Minneola City of Tavares Town of Astatula\* Town of Montverde\* City of Bushnell\* City of Coleman\* City of Webster\* Florida Central Railroad\*\*

Executive Director Executive Assistant Lake County Attorney

## Call to Order/Invocation/Pledge of Allegiance/Notice/Roll Call/Chairman's Announcements/Executive

## Director's Announcements

The meeting of the Lake-Sumter Metropolitan Planning Organization (MPO) was called to order at 2:03 p.m. by Chair Commissioner Leslie Campione. The Pledge of Allegiance was led by Wildwood Commissioner Joe Elliott, followed by a moment of silence. Staff announced the meeting was properly noticed. The roll was called, at which time it was note a quorum was present (11 voting members present).

- I. UPDATE None
- II. OPPORTUNITY FOR PUBLIC COMMENT None

## III. CONSENT AGENDA

- Tab 1 Consent approval is requested of the following items:
  - A. Consideration to approve February 26, 2020 MPO Governing Board Minutes
  - B. Consideration of Resolution 2020-7 Approving the FY 2020/21 MPO Budget.
  - C. Consideration to Approve Resolution 2020-8 Authorizing the Execution of Transportation Disadvantaged Trust Fund Grant Agreements.
  - D. Consideration to Retroactive Approval of the FDOT Metropolitan Planning Organization Agreement.
  - E. Consideration to Retroactive Approval of Milestone Professional Services Contract.
  - F. Consideration to accept financial report as presented by Milestone Professional Services.
  - G. Consideration to extension of Lake~Sumter MPO On-Call Engineering Services for Pavement Management.
  - H. Consideration to Retroactive Approval of Resolution 2020-5 Approving FY 2020/21 - 2021/22 Unified Planning Work Program (UPWP).
  - I. Consideration of Retroactive Approval of the 2019/20 FDOT/MPO Annual Joint Certification.

Motion was made by Commissioner Wendy Breeden seconded by Commissioner Don Burgess and carried by a vote of 11-0, the Lake~Sumter MPO Approved Items A through I of the Consent Agenda.

## IV. ACTION ITEMS

Tab 2Recommend Closing the Public Review Period and Approval of Resolution 2020-6Adopting the FY 2020/21-2024/25 Transportation Improvement Program (TIP).Mike Woods presented the Draft TIP. Discussion continued.

Motion was made by Council Member Jim Purvis, seconded by Commissioner Wendy Breeden and carried by a roll call vote of 11-0, the Lake~Sumter MPO approved Closing the Public Review Period and Approval of Resolution 2020-6 Adopting the FY 2020/21-2024/25 TIP. Tab 3Recommend Approval of Resolution 2020-9 Adopting the 2020 List of Priority<br/>Projects (LOPP) and Acknowledgement of Closing of the Public Review Period. Jim<br/>Wood AICP, Consultant Project Manager presented the 2020 LOPP. Dan Robuck<br/>questioned movement of Leesburg Project on List. Evelyn Wilson voiced support of<br/>moving Groveland project on list. Jim Purvis and Robert Morin supported<br/>Groveland's request. Discussion continued.

Motion was made Fruitland Park Commissioner, John Mobilian, seconded by Commissioner Josh Blake and carried by a vote of 11-0, the Lake~Sumter MPO Approved Resolution 2020-9 Adopting the 2020 LOPP and Acknowledgement of Closing of the Public Review Period.

Tab 4Recommend Opening the Public Review Period for the Revised Public Participation<br/>Plan (PPP).<br/>Mike Woods provided a brief overview of the PPP.

Motion was made by Commissioner Tim Sullivan, seconded by Council Member Robert Morin and carried by a vote of 11-0, the Lake~Sumter MPO approved Opening the Public Review Period for the Revised Public Participation Plan (PPP).

## V. DISCUSSION ITEMS

## <u>Tab 5</u>

A. Lake~Sumter MPO 2045 Long Range Transportation Plan - Mike Woods provided a brief update on the Lake~Sumter MPO Long Range Transportation Plan.

## VI. PRESENTATIONS

A. Florida Turnpike Enterprise (FTE) Turnpike Mainline Widening from Minneola to US 27 Interchange.

## VII. REPORTS

- A. Transportation Agency Reports Written Reports In Package
  - 1. Florida Department of Transportation (FDOT) Jamie Kersey
  - 2. Florida's Turnpike Enterprise (FTE) Siaosi Fine
  - 3. Central Florida Expressway Authority (CFX) Emily Brown
  - 4. Lake County Transit Report In Agenda Package
  - 5. County Public Works Report None

## VIII. INFORMATIONAL ITEMS - NONE

## IX. ADJOURNMENT NEXT MEETING:

There being no further business to be brought to the attention of the Lake~Sumter Metropolitan Planning Organization, the meeting was adjourned at 3:10 p.m.

## LAKE SUMTER MPO Proposed Budget 7/1/19- 6/30/2020

## REVENUES 9595115 LAKE SUMTER MPO - GRANT PROGRAMS

REVENUES									
<u>9595115 LAKE S</u>	UMTER N	IPO - GRANT PROGRAMS			2020				
			2020	2020	Revised	2020	2020		
			Adopted	BFB	Budget	Revised	YTD	Budget	%
Org.Acct	Project		Budget	Adjs	Adjs	Budget	Actuals	Variance	Received
9595115.331450		Highway Planning & Construction-PL	675,317	-	324,323	999,640	697,946.17	301,693.83	0.70
9595115.331450	96514	East Ave/Grand Hwy -Expires	35,000	-	4,185	39,185	39,180.30	4.70	1.00
9595115.331450	96515	US 301 (SR 35) - Expires	100,000	-	41,344	141,344	141,323.08	20.92	1.00
9595115.331471	96516	Fed Transit Metro - 5305 FY 17/18	60,000	-	(19,512)	40,488	39,949.16	538.84	0.99
9595115.331471	96517	Fed Transit Metro - 5305 FY 19/20	125,525	-	-	125,525	98,414.93	27,110.07	0.78
9595115.334400		CTD Planning Grants	48,252	-	-	48,252	43,998.80	4,253.20	0.91
9595115.337320		Contributions from Other - Mt Dora Wekiva Study	-	-	199,972	199,972	97,849.33	102,122.67	0.49
9595115.389999		Beginning Fund Balance		-	-	-	-	-	
		Total Revenues 9595115	1,044,094	-	550,312	1,594,406	1,158,661.77	435,744.23	0.73
EXPENDITURES									
	UMTER N	IPO - GRANT PROGRAMS							
0505445 040440								(2 704 04)	1.00
9595115.810110		Executive Salaries	110,000	-	-	110,000	112,701.84	(2,701.84)	1.02
9595115.810120		Regular Salaries	116,356	-	-	116,356	74,214.49	42,141.51	0.64
9595115.810150		Special Pay	5,400	-	-	5,400	5,400.00	-	1.00
9595115.810210		Social Security Matching	17,729	-	-	17,729	14,745.67	2,983.33	0.83
9595115.810220		Retirement Contributions	37,806	-	-	37,806	35,002.24	2,803.76	0.93
9595115.810222		Retirement Contributions - Employees	6,600	-	-	6,600	6,859.97	(259.97)	1.04
9595115.810230		Life and Health	27,285	-	-	27,285	21,224.00	6,061.00	0.78
9595115.810240		Workers Comp	724	-	-	724	429.85	294.15	0.59
			321,900	-	-	321,900	270,578.06	51,321.94	0.84
9595115.830310		Professional Services	381,310		504,783	886,093	525,630.94	360,462.06	0.59
9595115.830310	96514	Professional Services	35,000	-	4,185	39,185	39,180.30	4.70	1.00
9595115.830310	96515	Professional Services	100,000		41,344	141,344	141,322.87	21.13	1.00
9595115.830320		Accounting and Auditing Services	65,000			65,000	57,490.00	7,510.00	0.88
9595115.830340		Contractual Services	-			-	238.00	(238.00)	(1.00)
9595115.830400		Travel	2,000			2,000	1,075.28	924.72	0.54
9595115.830410		Communications	3,060			3,060	3,130.40	(70.40)	1.02
9595115.830420		Freight and Postage	100			100	187.44	(87.44)	1.87
9595115.830440		Rentals and Leases	30,120			30,120	36,226.25	(6,106.25)	1.20
9595115.830450		Insurance	4,208			4,208	4,208.00	-	1.00
9595115.830465		IT Repair & Maint	14,800	-	-	14,800	16,758.18	(1,958.18)	1.13
9595115.830471		Reprographic Charges	3,000			3,000	1,040.41	1,959.59	0.35
9595115.830490		Other Current Charges	2,500	-		2,500	1,182.65	1,317.35	0.47
9595115.830510		Office Supplies	7,146			7,146	5,585.90	1,560.10	0.78
9595115.830511		Info Tech Supplies	7,200	-	(3,808)	3,392	910.48	2,481.52	0.27
9595115.830540		Books, Pubs and Dues				-	-	-	-
9595115.830550		Training	2,750			2,750	650.00	2,100.00	0.24
		Total Operating	658,194	-	546,504	1,204,698	834,817.10	369,880.90	0.69
9595115.860640		Capital Outlay		-	3,808	3,808	3,807.50	0.50	
9595115.880810		Grants and Aids	5,000	-	-	5,000	5,000.00	-	1.00
9595115.890916		Administration Costs	29,000	_	_	29,000	29,000.00	-	1.00
9595115.890999		Reserve for Operations	30,000	_	_	30,000	-	30,000.00	-
3333113.030999					550 312		1 143 202 66		0.72
9995115.890999		Reserve for Operations Total Expenditures 9595115	30,000 1,044,094	•	550,312	30,000 1,594,406	1,143,202.66	30,000.00 451,203.34	

15,459.11 Balance

REVENUES <u>9595117 LAKE SUMTER</u>	MPO - TRANSPORTATION I	MANAGEMENT SYSTEM								
9595117.344950	Transp Concurrency Fees		154,639	-	(154,639)			-		
9595117.389999	Beginning Fund Balance		60,000	(3,105)		56,895	-	56,895.00		
9090965.361110	Interest		100	-	(100)	-	-	-		
		Total Revenues 9595117	214,739	(3,105)	(154,739)	56,895	-	56,895.00		
EXPENDITURES										
9595117 LAKE SUMTER	MPO - TRANSPORTATION I	MANAGEMENT SYSTEM								
9595117.810120	Regular Salaries		71.324	-	(71,069)	255	254.88	0.12	1.00	
9595117.810210	Social Security Matching		5,456	-	(5,436)		19.50	0.50	0.98	
9595117.810220	Retirement Contributions		6,041	-	(6,019)		21.59	0.41	0.98	
9595117.810230	Life and Health		9,095	-	(6,063)		3,032.00	-	1.00	
9595117.810240	Workers Compensation		228	-	(228)	-		-	#DIV/0!	
		Total Personal Services	92,144	-	(88,815)	3,329	3,327.97	1.03	1.00	
9595117.830310	Professional Services		116,095	(3,105)	(61,424)	51,566	21,308.18	30,257.82	0.41	
9595117.830400	Travel & Per Diem		2,000	-	(2,000)	-		· -	#DIV/0!	
9595117.830465	It Repair & Maintenance		1,000	-	1,000	2,000	2,000.00	-	1.00	
9595117.830490	Other Current Charges		-	-		-	-	-	#DIV/0!	
9595117.830510	Office Supplies		-	-		-	-	-	#DIV/0!	
9595117.830511	Info Tech Supplies		500	-	(500)	-	-	-	#DIV/0!	
9595117.830540	Books, Pubs and Dues		1,000	-	(1,000)	-	-	-	#DIV/0!	
9595117.830550	Training		2,000	-	(2,000)	-	-	-	#DIV/0!	
		Total Operating	122,595	(3,105)	(65,924)	53,566	23,308.18	30,257.82	0.44	
	T	otal Expenditures 9595117	214,739	(3,105)	(154,739)	56,895	26,636.15	30,258.85	0.47	30,258.04 Balance
		TOTAL REVENUES	1,258,833	(3,105)	395,573	1,651,301	1,158,662	492,639		
		TOTAL EXPENDITURES	1,258,833	(3,105)	395,573	1,651,301	1,169,838.81	481,462		
				(.,)						
						BFB	56,894.19			
						Revenues	1,158,661.77			
						Expenditures	1,169,838.81			
						EFB	45,717.15			



## **Financial Report**

## Lake-Sumter Metropolitan Planning Organization

## For the period ended June 30, 2020

## **Background**

The Lake-Sumter Metropolitan Planning Organization (MPO) has been designated by the Governor of the State of Florida as the body responsible for the urban transportation planning process for the Lake-Sumter Urban area. Organized in accordance with Title 23 CFR Section 450.308(c) and Florida Statute 339.175(9), the MPO prepares an annual Unified Planning Work Program (UPWP). This document identifies the planning priorities and activities to be carried out for the fiscal year and the revenue sources and anticipated expenditures related to each approved task of the work program. Annually the MPO Board adopts a budget that summarizes the revenues and expenditures identified in the UPWP.

The MPO has entered into an agreement with the Lake County Board of County Commissioners for certain support services. Under this agreement, Lake County (the County) serves as the custodian of the MPO's funds and advances the MPO operating cash through their pooled cash account until reimbursement of grant funds is received by the MPO. The County accounts for the transactions of the MPO in a separate fund within their general ledger and prepares various general ledger reports to assist the MPO with its cash management responsibilities. Financial data to prepare this report was obtained from the Finance Department of Lake County and accruals for anticipated revenue and expenditure items were identified with their assistance. The financial information contained herein was prepared as of June 30, 2020.

## Financial Summary

The Financial information contained in this report is as of June 30, 2020 (100% of year elapsed). A summary of revenues and expenditures for each of the major funding sources is shown below:

ENUES LAKE SUMTER MPO - PL112			2020 Revised Budget*	А	s of 6-30-20 YTD Actuals+		Budget Variance	% Received
Highway Planning & Constru	ction-PL	\$	999,640	\$	697,946	\$	301,694	69.82%
East Ave/Grand Hwy			39,185		39,180		5	99.99%
Fed Transit Metro - 5305 FY	17/18		40,488		39,949		539	98.67%
Fed Transit Metro - 5305 FY	19/20		125,525		98,415		27,110	78.40%
US 301 (SR 35)			141,344		141,323		21	99.99%
CTD Planning Grants			48,252		43,999		4,253	91.19%
Contributions - Mt. Dora Wel			199,972		97,849		102,123	48.93%
	<b>Total Revenues 115</b>		1,594,406		1,158,662		435,744	72.67%
LAKE SUMTER MPO - TRANSPO	ORTATION MGMT							
Transp Concurrency Fees and			-		-		-	0.00%
Beginning Fund Balance			56,895		56,895		0	100.00%
	<b>Total Revenues 117</b>	-	56,895		56,895		0	
	TOTAL REVENUES	\$	1,651,301	\$	1,215,556	\$	435,745	
ENDITURES LAKE SUMTER MPO - PL112								
Total Personal Services		\$	321,900	\$	270,578	\$	51,322	84.06%
Total Operating			1,204,698		834,817		369,881	69.30%
Grants and Aids			5,000		5,000		-	100.00%
Administration Costs			29,000		29,000		-	100.00%
Reserve for Operations			30,000		-		30,000	0.00%
	Total Expenditures 115		1,594,406		1,143,203		451,203	71.70%
ΑΚΕ SUMTED MDO ΤΠΑΝSD	ORTATION MGMT							
LAKE SUMIER MIO - IRANSI								
			3 329		3 378		1	99 97%
Total Personal Services			3,329 53 566		3,328 23,308		1 30 258	
	Total Expenditures 117		3,329 53,566 <b>56,895</b>		3,328 23,308 <b>26,636</b>		1 30,258 <b>30,259</b>	99.97% 43.51% 46.82%
Total Personal Services Total Operating	-	\$	53,566 <b>56,895</b>	\$	23,308 26,636	8	30,258 <i>30,259</i>	43.51%
Total Personal Services Total Operating	TOTAL EXPENDITURES	\$	53,566	\$	23,308	\$	30,258	43.51%
Total Personal Services Total Operating	TOTAL EXPENDITURES nts from 2019	F	53,566 <b>56,895</b>	\$	23,308 26,636 1,169,839	\$	30,258 <i>30,259</i>	43.51%
Total Personal Services Total Operating 2 flects carryforward amounts for gra	TOTAL EXPENDITURES nts from 2019	F B and	53,566 56,895 1,651,301	\$	23,308 26,636	\$	30,258 <i>30,259</i>	43.51%

Note that accruals for June and fourth quarter estimated invoices are included above. Consistent with prior years, amounts as of the date this report was prepared (8-17-20) are preliminary as year-end expenditure and revenue accruals are not yet finalized.

## Invoice Submittal Status

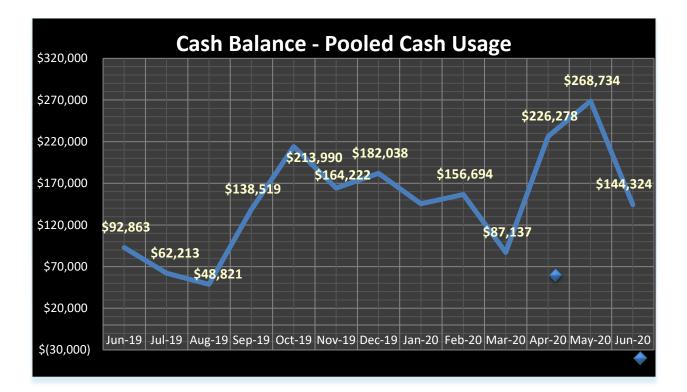
<u>PL-112 FHWA Planning Grant</u>- May invoices include a reimbursement request of \$14,291.68 related to the Fiscal 18/19 grant and \$33,611.77 for the Fiscal 19/20 grant. These invoices were paid July 27<sup>th</sup> and July 23<sup>rd</sup> respectively. June invoices related to the Fiscal 18/19 grant of \$82,689.76 (including \$31,936.21 in SL related expenditures) were submitted August 14<sup>th</sup>. Fiscal 19/20 grant expenditures of \$71,328.54 will be submitted for reimbursement within the next week.

<u>FTA Section 5305(d) Planning Grant</u> – This grant is billed quarterly. All invoices submitted for the first three quarters have been received as of June 30, 2020. Fourth quarter invoices are currently being prepared. The estimate for the fourth quarter invoice (which is accrued in the June 30, 2020 amounts above) is \$62,443.48; invoice submittal is anticipated before the end of August.

<u>CTD Planning Grants</u> – The first and second quarter Lake and Sumter County CTD Planning grants have been submitted and payment has been received. Invoices were not sent during the third quarter. Fourth quarter invoices were submitted for both Lake County (\$14,499.65) and Sumter County (\$12,038.95) during early August 2020.

## Cash Management

The MPO is allowed to utilize Lake County's pooled cash account (up to \$500,000) to cover expenditures until grant reimbursements are received. The graph below reflects the MPO's utilization of County pooled cash for the past twelve - month period.



The MPO cash balance fluctuates due to the timing of invoice submittal, the timing of the receipt of cash for the amounts invoiced as well as the continual incurrence of operating expenditures regardless of an influx of cash from invoice reimbursement. The cash balance as of June 30, 2020 was \$144,324. As noted above, the PL-112 FHWA Planning Grant May invoices were received in July.

Cash utilization as of August 17, 2020, the date this report was prepared, was \$287,700. Invoices requesting reimbursement of these expenditures have been submitted recently or will be submitted over the next week. These include: PL-112 FHWA Planning Grant June expenditures related to the Fiscal 18/19 grant of \$82,689.76 (including \$31,936.21 in SL related expenditures) as well as June Fiscal 19/20 grant expenditures of \$71,328.54, FTA Section 5305(d) Planning Grant fourth quarter expenditures of \$62,443.48, fourth quarter Transportation Disadvantaged invoices for both Lake County (\$14,499.65) and Sumter County (\$12,038.95) expenditures and \$41,208.29 related to the Wekiva Trail Alternative Corridor Study that is outstanding from July 30<sup>th</sup>.

## LAKE~SUMTER METROPOLITAN PLANNING ORGANIZATION RESOLUTION 2020 – 12

## RESOLUTION OF THE LAKE~SUMTER METORPOLITAN PLANNING ORGANIZATION DECLARING OCTOBER 15, 2020 AS "BLIND AMERICANS EQUALITY DAY" IN THE LAKE SUMTER MPO AREA

**Whereas**, by joint resolution approved on October 6, 1964 (Public Law 88-628, as amended), Congress designated October 15 of each year as "White Cane Safety Day" to recognize the contributions of Americans who are blind or have impaired vision; and

Whereas, it is important that all residents in the Lake County and Sumter County that are blind or visually impaired have the opportunity to live active, independent lives; and

**Whereas**, approximately 544, 700 residents in Florida are blind or visually impaired and 32,000 of those residents live in the Central Florida area; and

Whereas, for Floridians who are blind or visually impaired, the white cane is an important tool for self-reliance and full participation and inclusion in our society; and

Whereas, the use of white canes, dog guides, and public and private transportation programs has ensured Floridians who are blind or visually impaired can travel efficiently and safely, breaking down barriers to success and independence; and

Whereas, in 2011 "White Cane Safety Day" was named "Blind Americans Equality Day" by President Barack Obama; and

Whereas, this proclamation called upon public officials, business and community leaders, educators, librarians, and Americans across the country to observe this day with appropriate ceremonies, activities, and programs to celebrate and recognize the accomplishments and contributions of blind and visually impaired Americans; and

Whereas, we recommit to forging ahead with the work of perfecting our Union and ensuring we remain a Nation where all our people, including those living with disabilities, have every opportunity to achieve their dreams.

**NOW, THEREFORE, BE IT RESOLVED** by the Lake~Sumter MPO Board that October 15, 2020 is designated as

"Blind Americans Equality Day"

PASSED AND ADOPTED this \_\_\_\_\_ day of \_\_\_\_\_, 2020.

Lake~Sumter Metropolitan Planning Organization

Leslie Campione, Chair

Approved as to form and legality:

Melanie Marsh, MPO Attorney

## LAKE~SUMTER METROPOLITAN PLANNING ORGANIZATION

## **RESOLUTION 2020 – 11**

### RESOLUTION OF THE LAKE~SUMTER METROPOLITAN PLANNING ORGANIZATION AMENDING THE FY 2020/21 – 2024/25 TRANSPORTATION IMPROVEMENT PROGRAM TO INCLUDE PROJECTS IN THE FLORIDA DEPARTMENT OF TRANSPORTATION WORK PROGRAM FOR FISCAL YEAR 2020

**WHEREAS,** the Lake~Sumter Metropolitan Planning Organization (MPO) is the duly designated and constituted body responsible for carrying out the urban transportation planning and programming process for Lake-Sumter MPO Planning Area; and

WHEREAS, Section 339.175, Florida Statutes; 23 USC. Section 134; and Title 49 USC require that the urbanized area, as a condition to the receipt of federal capital or operating assistance, must have a continuing, cooperative, and comprehensive transportation planning process that results in plans and programs consistent with the comprehensively planned development of the urbanized area; and

**WHEREAS,** 23 USC. Section 134(j) and Section 339.175(8), Florida Statutes, require the Lake~Sumter MPO to formulate a Transportation Improvement Program (TIP), defined by 23 CFR Section 450.104 as a prioritized listing/program of transportation projects that are developed and formally adopted by an MPO as part of the metropolitan transportation planning process; and

**WHEREAS,** Section 339.175(8), Florida Statutes, requires that the TIP include projects and project phases to be funded with state or federal funds that are recommended for advancement during the next fiscal year and four subsequent fiscal years; and

**WHEREAS,** FYs 2020/21-2024/25 TIP was adopted by the MPO on June 24, 2020, based on programmed projects in the Florida Department of Transportation (FDOT) Five Year Work Program; and

**WHEREAS**, in order to achieve consistency and address roll-forward funds from the previous fiscal year and adjustments to the FDOT Work Program, the FDOT has requested in an e-mail message dated July 30, 2020, that the MPO amend the FYs 2020/21-2024/25 TIP to address necessary revisions and additions listed in Exhibit A, attached hereto and incorporated herein, with those amendments to become effective October 1, 2020; and

NOW, THEREFORE, BE IT RESOLVED by the Lake~Sumter MPO that the:

- 1. FY 2020/21-FY 2024/25 TIP is hereby endorsed and amended (Exhibit A); and
- 2. The FY 2020/21–FY 2024/25 TIP includes projects in the FDOT FY 2020/21–FY 2024/25 Work Program; and

- 3. Federally-aided projects listed in the FY 2020/21–FY 2024/25 TIP will be initiated within the MPO Area; and
- 4. The Chair of the Lake~Sumter MPO is hereby authorized and directed to submit the amended FY 2020/21–FY 2024/25 TIP to the:
  - a. Federal Highway Administration (FHWA) through the Florida Department of Transportation (FDOT);
  - b. Federal Transit Administration (FTA) through FDOT;
  - c. Federal Aviation Administration (FAA);
  - d. Bureau of Community Planning, Division of Community Development, Florida Department of Economic Opportunity (DEO); and
  - e. Members of the Florida Legislature representing the Lake~Sumter MPO.

PASSED AND ADOPTED this \_\_\_\_\_ day of \_\_\_\_\_, 2020.

Lake~Sumter Metropolitan Planning Organization

Leslie Campione, Chair

Approved as to Form and Legality:

Melanie Marsh, MPO Attorney



RON DESANTIS GOVERNOR 719 S. Woodland Boulevard DeLand, Florida 32720-6834 KEVIN J. THIBAULT, P.E. SECRETARY

July 30, 2020

Michael Woods Executive Director Lake-Sumter MPO 1300 Citizens Blvd., Ste. 175 Leesburg, FL 34748

RE: Lake-Sumter Metropolitan Planning Organization (MPO) Transportation Improvement Program (TIP), Annual Roll-Forward Amendment, Fiscal Years 2020/2021 to Fiscal Years 2024/2025.

The purpose of this letter is to request that Lake-Sumter Metropolitan Planning Organization (MPO) approve the Annual Roll-Forward Amendment to the adopted Transportation Improvement Program (TIP) for Fiscal Years 2020/2021 through 2024/2025 to reconcile differences between the TIP and the Florida Department of Transportation's (FDOT) Adopted Five-Year Work Program. The Fiscal Years 2020/2021 through 2024/2025 TIP will take effect on October 1, 2020. Until then, the Fiscal Year 2019/2020 through 2023/2024 TIP will be used by the Federal Highway Administration (FHWA) and the Federal Transit Administration (FTA) for authorization of funding. This is a routine, annual process to assist MPOs/TPOs in identifying projects that were not committed in the previous Fiscal Year (2019/2020) and have automatically rolled forward into Fiscal Year 2020/2021 of the FDOT Adopted Work Program. This amendment ensures that year one of the TIP, adopted by the MPO Board on June 24, 2020, matches year one of the Department's Adopted Work Program.

The affected projects submitted for the MPO's approval are listed in the attached Roll-Forward Report dated July 1, 2020.

If you should have any questions, please feel free to contact me at (386) 943-5338 or via E-mail at Jamie.kersey@dot.state.fl.us.

Sincerely,

Jamie Kusey

Jamie Kersey FDOT MPO Liaison

cc: Erika Thompson, CO-FDOT Scott Philip, CO-FDOT Robert Sachnin, FTA Jim Martin, FHWA Kellie Smith, D5-FDOT Anna Taylor, D5-FDOT Jo Santigo, D5-FDOT PAGE 1

#### FLORIDA DEPARTMENT OF TRANSPORTATION OFFICE OF WORK PROGRAM MPO ROLLFORWARD REPORT \_\_\_\_\_ HIGHWAYS -----

DADWAY ID:11130000			COUNT	PROJECT LENGT	H: 1.185MI		LA	NES EXIST/IMPROVED/	ECONSTRUCT ADDED: 2/ 0/ 4
FUND CODE	LESS THAN 2021	2021	2022	2023	20.	24	2025	GREATER THAN 2025	ALL YEARS
PHASE: PRELIMINAF	RY ENGINEERING / RESI	PONSIBLE AGENCY: MA	NAGED BY FDOT						
DDR	4,619,227	0		0	0	0	0	0	4,619,2
DIH DS	427,579	1,635		0 0	0	0	0	0	429,2 518,5
DS WKBL	518,520 28,537	0		0	0	0	0	0	28,5
WKOC	299,166	0		0	0	0	0	0	299,2
PHASE: RIGHT OF V	WAY / RESPONSIBLE AG	ENCY: MANAGED BY FD	OT						
DDR	753,171	0		0	0	0	0	0	753,
DIH	371,753	9,541		0	0	0	0	0	381,
DS	52,993	0		0	0	0	0	0	52,
PKED	2,995,766	0		0	0	0	0	0	2,995,
WKBL WKOC	6,644,397 2,816,880	0		0	0	0	0 0	0	6,644, 2,816,
		-		0	U	U	U	0	2,810,
PHASE: RAILROAD & DDR	& UTILITIES / RESPON 130,094	SIBLE AGENCY: MANAG 0	ED BY FDOT	0	0	0	0	0	130,
PHASE: CONSTRUCT!	ION / RESPONSIBLE AG	ENCY: MANAGED BY FD	OT						
CM	2,623,603	0		0	0	0	0	0	2,623,
DDR	1,139,989	72,380		0	0	0	0	0	1,212,
DIH	85,232	2,417		0	0	0	0	0	87,
DS	556,971	0		0	0	0	0	0	556,
GFSL	19,800	0		0	0	0	0	0	19,
PKED	18,973,481	0		0	0	0	0	0	18,973,
SA	5,356,993	610		0	0	0	0	0	5,357,
SL	5,000	0		0	0	0	0	0	5,
WKBL WKOC	451,954 7,489,996	0		0 0	0 0	0	0 0	0 0	, 451 7,489
PHASE: ENVIRONMEN	NTAL / RESPONSIBLE AG	GENCY: MANAGED BY F	DOT						
PKED DTAL 238275 2	436,932 <b>56,798,034</b>	0 86,583		0	0	0	0	0	436,
JIAL 2302/5 2	50,/90,034						0	0	
				·	·	•	0	0	
TEM NUMBER:238275 3 ISTRICT:05		PROJECT DESCRIPTIO		·	·	•	-	0 WORK:ADD LANES & F	*NON-SIS
				OF VISTA VIEW L	ANE TO E OF RO	•	TYPE OF	-	*NON-SIS ECONSTRUCT
ISTRICT:05 DADWAY ID:11130000	LESS			OF VISTA VIEW L Y:LAKE	ANE TO E OF RO	•	TYPE OF	WORK:ADD LANES & F NES EXIST/IMPROVED/ GREATER	*NON-SIS ECONSTRUCT ADDED: 2/ 0/ 4
ISTRICT:05				OF VISTA VIEW L Y:LAKE	ANE TO E OF RO	UND LAKE ROAD	TYPE OF	WORK:ADD LANES & F NES EXIST/IMPROVED/	
ISTRICT:05 DADWAY ID:11130000 FUND CODE 	LESS THAN 2021	PROJECT DESCRIPTION	COUNT 2022	DF VISTA VIEW L Y:LAKE PROJECT LENGT	ANE TO E OF RO	UND LAKE ROAD	TYPE OF LA	WORK:ADD LANES & F NES EXIST/IMPROVED/ GREATER THAN	*NON-SIS ECONSTRUCT ADDED: 2/ 0/ 4 ALL
ISTRICT:05 DADWAY ID:11130000 FUND CODE 	LESS THAN	PROJECT DESCRIPTION	COUNT 2022	0 F VISTA VIEW L Y:LAKE PROJECT LENGT 2023 0	ANE TO E OF RO H: 1.042MI 20 0	UND LAKE ROAD	TYPE OF LA	WORK:ADD LANES & F NES EXIST/IMPROVED/ GREATER THAN	*NON-SIS ECONSTRUCT ADDED: 2/ 0/ 4 ALL YEARS
ISTRICT:05 DADWAY ID:11130000 FUND CODE  PHASE: PRELIMINAF	LESS THAN 2021  RY ENGINEERING / RESI	2021 PONSIBLE AGENCY: MA	COUNT 2022	0 0 0 0 0 0 0 0 0 0 0 0 0 0	ANE TO E OF RO H: 1.042MI 	UND LAKE ROAD	TYPE OF LA 2025	WORK:ADD LANES & F NES EXIST/IMPROVED/ GREATER THAN 2025	*NON-SIS ECONSTRUCT ADDED: 2/ 0/ 4 ALL YEARS 273,
ISTRICT:05 DADWAY ID:11130000 FUND CODE PHASE: PRELIMINAF DDR DIH DS	LESS THAN 2021 	PROJECT DESCRIPTION 2021 PONSIBLE AGENCY: MA 0 0 0 0	COUNT 2022	0 F VISTA VIEW L Y:LAKE PROJECT LENGT 2023 0 0 0 0 0	ANE TO E OF RO H: 1.042MI 20 0 0 0 0 0 0 0 0	24 0 0	TYPE OF LA 2025 0 0 0	WORK:ADD LANES & F NES EXIST/IMPROVED/ GREATER THAN 2025 0 0 0 0	*NON-SIS ECONSTRUCT ADDED: 2/ 0/ 4 ALL YEARS 
ISTRICT:05 DADWAY ID:11130000 FUND CODE —— PHASE: PRELIMINAF DDR DIH DS EB	LESS THAN 2021 RY ENGINEERING / RESJ 273,729 186,187 122,520 8,988	PROJECT DESCRIPTION 2021 PONSIBLE AGENCY: MA 0 0 0 0 0 0	COUNT 2022	0 F VISTA VIEW L Y:LAKE PROJECT LENGT 2023 0 0 0 0 0 0 0 0	ANE TO E OF RO H: 1.042MI 20 0 0 0 0 0 0 0 0	24 0 0 0	TYPE OF LA 2025 0 0 0 0	WORK:ADD LANES & F NES EXIST/IMPROVED, GREATER THAN 2025 0 0 0 0 0	*NON-SIS ECONSTRUCT ADDED: 2/ 0/ 4 ALL YEARS 273, 186, 122, 8,
ISTRICT:05 DADWAY ID:11130000 FUND CODE PHASE: PRELIMINAR DDR DDR DIH DS EB SA	LESS THAN 2021 RY ENGINEERING / RESI 273,729 186,187 122,520 8,988 1,342,055	PROJECT DESCRIPTION 2021 PONSIBLE AGENCY: MA 0 0 0 0 2,344	COUNT 2022 NAGED BY FDOT	0 F VISTA VIEW L Y:LAKE PROJECT LENGT 2023 0 0 0 0 0	ANE TO E OF RO H: 1.042MI 20 0 0 0 0 0 0 0 0	24 0 0	TYPE OF LA 2025 0 0 0	WORK:ADD LANES & F NES EXIST/IMPROVED/ GREATER THAN 2025 0 0 0 0	*NON-SIS ECONSTRUCT ADDED: 2/ 0/ 4 ALL YEARS 
ISTRICT:05 DADWAY ID:11130000 FUND CODE —— PHASE: PRELIMINAR DDR DIH DS EB SA PHASE: RIGHT OF W	LESS THAN 2021 	PROJECT DESCRIPTION 2021 PONSIBLE AGENCY: MA 0 0 0 2,344 ENCY: MANAGED BY FE	COUNT 2022 NAGED BY FDOT	0 F VISTA VIEW L Y:LAKE PROJECT LENGT 2023 0 0 0 0 0 0 0 0 0 0 0 0 0	ANE TO E OF RO H: 1.042MI 20 0 0 0 0 0 0 0 0	24 0 0 0 0 0	TYPE OF LA 2025 0 0 0 0 0 0 0	WORK:ADD LANES & F NES EXIST/IMPROVED/ GREATER THAN 2025 0 0 0 0 0 0 0 0	*NON-SIS ECONSTRUCT ADDED: 2/ 0/ 4 ALL YEARS 273, 186, 122, 8, 1,344,
ISTRICT:05 DADWAY ID:11130000 FUND CODE PHASE: PRELIMINAF DDR DIH DS EB SA PHASE: RIGHT OF W DDR	LESS THAN 2021 RY ENGINEERING / RESI 273,729 186,187 122,520 8,988 1,342,055 WAY / RESPONSIBLE AGI 192,741	2021 2021 PONSIBLE AGENCY: MA 0 0 2,344 ENCY: MANAGED BY FE 0	COUNT 2022 NAGED BY FDOT	0 VISTA VIEW L Y:LAKE PROJECT LENGT 2023 0 0 0 0 0 0 0 0	ANE TO E OF RO H: 1.042MI 20 0 0 0 0 0 0 0 0	24 0 0 0 0 0 0	TYPE OF LA 2025 0 0 0 0 0 0 0 0	WORK:ADD LANES & F NES EXIST/IMPROVED/ GREATER THAN 2025 0 0 0 0 0 0 0 0	*NON-SIS ECONSTRUCT ADDED: 2/ 0/ 4 ALL YEARS 273, 186, 122, 8, 1,344, 192,
ISTRICT:05 DADWAY ID:11130000 FUND CODE PHASE: PRELIMINAF DIH DS EB SA PHASE: RIGHT OF W DDR DIH	LESS THAN 2021 	PROJECT DESCRIPTION 2021 PONSIBLE AGENCY: MA 0 0 0 2,344 ENCY: MANAGED BY FE 0 12,929	COUNT 2022 NAGED BY FDOT	0 F VISTA VIEW L Y:LAKE PROJECT LENGT 2023 0 0 0 0 0 0 0 0 0 0 0 0 0	ANE TO E OF RO H: 1.042MI 20 0 0 0 0 0 0 0 0	24 0 0 0 0 0 0 0 0 0 0 0 0 0 0 0 0 0 0 0	TYPE OF LA 2025 0 0 0 0 0 0 0 0 0 0 0 0 0 0 0	WORK:ADD LANES & F NES EXIST/IMPROVED/ GREATER THAN 2025 0 0 0 0 0 0 0 0 0 0 0	*NON-SIS ECONSTRUCT ADDED: 2/ 0/ 4 ALL YEARS 273, 186, 122, 8, 1,344, 192, 295,
ISTRICT:05 DADWAY ID:11130000 FUND CODE —— PHASE: PRELIMINAR DDR DIH DS EB SA PHASE: RIGHT OF W DDR DIH DS	LESS THAN 2021 	PROJECT DESCRIPTION 2021 PONSIBLE AGENCY: MA 0 0 0 2,344 ENCY: MANAGED BY FE 0 12,929 0	COUNT 2022 NAGED BY FDOT	0 F VISTA VIEW L Y:LAKE PROJECT LENGT 2023 0 0 0 0 0 0 0 0 0 0 0 0 0	ANE TO E OF RO H: 1.042MI 20 0 0 0 0 0 0 0 0	24 0 0 0 0 0 0 0 0 0 0 0 0 0 0 0 0 0 0 0	TYPE OF LA 2025 0 0 0 0 0 0 0 0 0 0 0 0 0 0 0 0	WORK:ADD LANES & F NES EXIST/IMPROVED/ GREATER THAN 2025 0 0 0 0 0 0 0 0 0 0 0 0 0 0 0 0 0	*NON-SIS ECONSTRUCT ADDED: 2/ 0/ 4 ALL YEARS 273, 186, 122, 8, 1,344, 192,
ISTRICT:05 DADWAY ID:11130000 FUND CODE PHASE: PRELIMINAF DIH DS EB SA PHASE: RIGHT OF W DDR DIH	LESS THAN 2021 	PROJECT DESCRIPTION 2021 PONSIBLE AGENCY: MA 0 0 0 2,344 ENCY: MANAGED BY FE 0 12,929	COUNT 2022 NAGED BY FDOT	0 F VISTA VIEW L Y:LAKE PROJECT LENGT 2023 0 0 0 0 0 0 0 0 0 0 0 0 0	ANE TO E OF RO H: 1.042MI 20 0 0 0 0 0 0 0 0	24 0 0 0 0 0 0 0 0 0 0 0 0 0 0 0 0 0 0 0	TYPE OF LA 2025 0 0 0 0 0 0 0 0 0 0 0 0 0 0 0	WORK:ADD LANES & F NES EXIST/IMPROVED/ GREATER THAN 2025 0 0 0 0 0 0 0 0 0 0 0	*NON-SIS ECONSTRUCT ADDED: 2/ 0/ 4 ALL YEARS 273 186 1,344 192 295 13, 2,237
STRICT:05 ADWAY ID:11130000 FUND CODE —— PHASE: PRELIMINAF DDR DIH DS EB SA PHASE: RIGHT OF W DDR DIH DS EB SA	LESS THAN 2021 	PROJECT DESCRIPTION 2021 PONSIBLE AGENCY: MA 0 0 0 2,344 ENCY: MANAGED BY FE 0 12,929 0 0 0	COUNT 2022 NAGED BY FDOT	0 VISTA VIEW L Y:LAKE PROJECT LENGT 2023 0 0 0 0 0 0 0 0 0 0 0 0 0	ANE TO E OF RO H: 1.042MI 20 0 0 0 0 0 0 0 0	24 0 0 0 0 0 0 0 0 0 0 0 0 0 0 0 0 0 0 0	TYPE OF LA 2025 0 0 0 0 0 0 0 0 0 0 0 0 0 0 0 0 0	WORK:ADD LANES & F NES EXIST/IMPROVED/ GREATER THAN 2025 0 0 0 0 0 0 0 0 0 0 0 0 0 0 0 0 0	*NON-SIS ECONSTRUCT ADDED: 2/ 0/ 4 ALL YEARS 2733 186 1222 8, 1,344 192 295 13, 2,237 358
STRICT:05 DADWAY ID:11130000 FUND CODE —— PHASE: PRELIMINAF DDR DIH DS EB SA PHASE: RIGHT OF W DDR DIH DS PKED WKBL WKOC PHASE: RAILROAD &	LESS THAN 2021  RY ENGINEERING / RESI 273,729 186,187 122,520 8,988 1,342,055 WAY / RESPONSIBLE AGI 192,741 282,371 13,686 2,237,167 358,995 2,435,957 & UTILITIES / RESPON.	PROJECT DESCRIPTION 2021 PONSIBLE AGENCY: MA 0 0 2,344 ENCY: MANAGED BY FE 0 12,929 0 0 0 0 0 0 0 0 0 0 0 0 0	COUNT 2022 NAGED BY FDOT OT	0 F VISTA VIEW L PROJECT LENGT 2023 0 0 0 0 0 0 0 0 0 0 0 0 0	ANE TO E OF RO H: 1.042MI 20 0 0 0 0 0 0 0 0	24 0 0 0 0 0 0 0 0 0 0 0 0 0	TYPE OF LA 2025 0 0 0 0 0 0 0 0 0 0 0 0 0 0 0 0 0	WORK:ADD LANES & F NES EXIST/IMPROVED/ GREATER THAN 2025 0 0 0 0 0 0 0 0 0 0 0 0 0 0 0 0 0	*NON-SIS ECONSTRUCT ADDED: 2/ 0/ 4 ALL YEARS 2733 186 1222 8, 1,344 192 295 13 2,237 358 2,435
STRICT:05 JADWAY ID:11130000 FUND CODE —— PHASE: PRELIMINAF DDR DIH DS EB SA PHASE: RIGHT OF W DDR DIH DS PKED WKBL WKOC	LESS THAN 2021 	2021 2021 PONSIBLE AGENCY: MA 0 0 0 2,344 ENCY: MANAGED BY FT 0 12,929 0 0 0 0 0 0 0 0 0 0 0 0 0	COUNT 2022 NAGED BY FDOT OT	0 F VISTA VIEW L PROJECT LENGT 2023 0 0 0 0 0 0 0 0 0 0 0 0 0	ANE TO E OF RO H: 1.042MI 20 0 0 0 0 0 0 0 0	24 0 0 0 0 0 0 0 0 0 0 0 0 0	TYPE OF LA 2025 0 0 0 0 0 0 0 0 0 0 0 0 0 0 0 0 0	WORK:ADD LANES & F NES EXIST/IMPROVED/ GREATER THAN 2025 0 0 0 0 0 0 0 0 0 0 0 0 0 0 0 0 0	*NON-SIS ECONSTRUCT ADDED: 2/ 0/ 4 ALL YEARS 2773, 1866, 122, 8, 1,344, 192, 295, 13,

PAGE 2			FLORIDA DEPARTMENT					RUN: 07/01/2020
LAKE-SUMTER MPO			OFFICE OF WO MPO ROLLFOR				1.11	IE RUN: 11.18.04 MBRMPOTP
			=======					
			HIGHWAYS	======				
PHASE: CONSTRUCTIO	N / RESPONSIBLE AGENC	Y: MANAGED BY FDOT						
DDR	501,598	34,654	0	0	0	0	0	536,252
DIH	64,496	9,431	0	0	0	0	0	73,927
DS WKBL	20,145 6,807,567	0 0	0 0	0	0	0 0	0	20,145 6,807,567
WKOC	474,723	0	0	õ	0	0	Ő	474,723
TOTAL 238275 3	16,298,654	59,358	0	0	0	0	0	16,358,012
ITEM NUMBER:238275 7	PRO	DJECT DESCRIPTION:SR429,	46(WEKIVA PKW) FROM	W OF OLD MCDONALD RD T	O E OF WEKIVA R	IVER RD		*SIS*
DISTRICT:05			COUNTY:LAKE			TYPE OF WORK:NEW		
ROADWAY ID:11320000			PROJECT LEN	GTH: 4.924MI		LANES EXIST	/IMPROVED/ADD	ED: U/ U/ 6
	LESS					GREATER		
FUND CODE	THAN 2021	2021 2022	2023	2024	2025	THAN 2025		LL EARS
DUACE. DDEI IMINADY	FNOTNEEDING / DECDON	ISIBLE AGENCY: MANAGED B	VEDOT					
DI	5,212,776	O	0	0	0	0	0	5,212,776
DIH	894,702	56,299	0	0	0	0	0	951,001
DS PKYI	697,078 18,452	0	0	0	0	0 0	0	697,078 18,452
TOBD	437	0	0	0	0	0	0	437
WKOC	1,706,768	0	0	0	0	Ō	0	1,706,768
DHASE: DICHT OF WA	Y / RESPONSIBLE AGENC	Y. MANAGED BY FDOT						
DDR	379,961		0	0	0	0	0	379,961
DIH	331,902	0	0	0	0	0	0	331,902
DS PKED	747,348 554,669	0 0	0	0	0	0 0	0	747,348 554,669
SA	852,849	10,518	ő	0	0	0	0	863,367
SL	4,710,972	0	0	0	0	0	0	4,710,972
WKOC	22,183,103	56,987	0	0	0	0	0	22,240,090
		BLE AGENCY: MANAGED BY F						
DDR DI	981,100 196,268	0 0	0	0	0	0 0	0	981,100 196,268
DI	138,547	0	0	0	0	0	0	138,547
PKED	1,450,000	0	õ	0	0	0	0	1,450,000
SIWR	8,411,571	0	0	0	0	0	0	8,411,571
WKOC	7,253,159	0	0	0	0	0	0	7,253,159
	AL / RESPONSIBLE AGEN							
PKED	5,121,938	0	0	0	0	0	0	5,121,938
PHASE: DESIGN BUIL		Y: MANAGED BY FDOT						
ACNP	500,000	0	0	0	0	0	0	500,000
ACSL DDR	2,004,458 1,637,885	0 202,222	0	0	0	0	0	2,004,458 1,840,107
DI	5,082,866	0	õ	0	0	0	0	5,082,866
DIH	531,986	2,283,069	0	0	0	0	0	2,815,055
DIS DS	20,827,219 606,403	0	0	0	0	0 0	0	20,827,219 606,403
GFSL	688,769	0	0	0	0	0	0	688,769
NHPP	19,139,434	0	0	0	0	0	0	19,139,434
PKED SA	44,268,278 960,587	0 101,651	0	0	0	0 0	0	44,268,278
SA SL	403,097	101,651	0	0	0	0	0	1,062,238 403,097
STED	80,015,910	0	0	0	0	0	0	80,015,910
WKBL	20,814,994	0	0	0	0	0	0	20,814,994
WKOC TOTAL 238275 7	54,438,168 <b>313,763,654</b>	346,842 3,057,588	0	0 0	0	0	0	54,785,010 <b>316,821,242</b>
101AL 2302/3 /	515,705,054	5,057,500	5	0	v	U U	v	510,021,242

PAGE 3

### LAKE-SUMTER MPO

ITEM NUMBER:238275 8 DISTRICT:05 ROADWAY ID:11580000	F	PROJECT DESCRIPTION:	COUNTY:LAK				WORK:NEW ROAD CONS NES EXIST/IMPROVED/	
FUND CODE	LESS THAN 2021	2021	2022	2023	2024	2025	GREATER THAN 2025	ALL YEARS
DHASE: DEFLIMINARY	FNGINFFRING / RESD	ONSIBLE AGENCY: MANA	GED BY EDOT					
EB	175,184	ONSIBLE AGENCI: MANA	0	0	0	0	0	175,184
PKED	196,810	Û	0	0	Ũ	Ũ	0	196,810
SA	202,117	1,885	0	Ű	Ű	Ő	0	204,002
SL	164,817	_,	0	0	0	0	0	164,817
WKOC	1,500,000	0	0	0	0	0	0	1,500,000
PHASE: RIGHT OF WA	V / PESDONSTRIE ACE	NCY: MANAGED BY FDOT						
PKED	2,614,781	NCI: MANAGED DI FDOI	0	0	0	0	0	2,614,781
SA	21,311	3,689	0	0	0	0	0	25,000
SL	114,677	25,234	0	ů 0	0	Ő	0	139,911
SN	1,023,799	20,201	0	0	0	0	0	1,023,799
WKOC	668,889	Ő	0	Ő	0	Ő	Ő	668,889
PHASE: CONSTRUCTIO	NI / DECDONCIDIE ACE	NCY: MANAGED BY FDOT						
ACSA	368,747	NCI: MANAGED DI IDOI	0	0	0	0	0	368,747
ACSL	1	Ű	0	0	0	0	0	508,747
ACSN	61,486	Ű	0	0	0	0	0	61,486
DDR	16,218	Ű	0	Ű	0	Ű	0	16,218
DER	6,919	Ű	0	Ũ	0	Ű	0	6,919
RED	2,200,160	Ű	0	Ũ	0	Ű	0	2,200,160
SA	3,963,329	214	Ö	Ũ	Ő	Ű	0	3,963,543
SL	2,505,985	174,242	0	ů 0	0	Ũ	0	2,680,227
SN	2,152,410	1,1,212	0	Ű	0	Ű	0	2,152,410
WKOC	445,214	Ő	0	Ő	Ő	Ő	Ő	445,214
PHASE: ENVIRONMENT	NI. / PESDONSTRIF AC	ENCY: MANAGED BY FDO	Ψ					
PHASE: ENVIRONMENT PKED	214,200	n	÷ 0	0	0	0	Ο	214,200
SL	40,963	0	0	0	0	0	0	40,963
TOTAL 238275 8	18,658,017	205,264	ŏ	ő	ő	ő	ő	18,863,281
TOTAL PROJECT:	405,518,359	3,408,793	Ő	0	0 0	0	0	408,927,152

ITEM NUMBER:238319 1 DISTRICT:05 ROADWAY ID:11080000		PROJECT DESCRIPTION:	COUNTY:LAK		11		WORK:ADD LANES & R NES EXIST/IMPROVED/	
FUND CODE	LESS THAN 2021	2021	2022	2023	2024	2025	GREATER THAN 2025	ALL YEARS
PHASE: P D & E / I	RESPONSIBLE AGENCY:	MANAGED BY FDOT						
DIH	147,297	15,530	0	0	0	0	0	162,827
SL	998,188	0	0	0	0	0	0	998,188
PHASE: PRELIMINAR	Y ENGINEERING / RES	PONSIBLE AGENCY: MAN	AGED BY FDOT					
DDR	865,484	0	0	0	0	0	0	865,484
DIH	203,516	0	0	0	0	0	0	203,516
DS	70,251	0	0	0	0	0	0	70,251
SA	7,046	3,064	0	0	0	0	0	10,110
SL	2,936,560	6,885	0	0	0	0	0	2,943,445
PHASE: ENVIRONMEN	TAL / RESPONSIBLE A	GENCY: MANAGED BY FD	ЭT					
ACSA	0	42,844	0	0	0	0	0	42,844
DDR	194,900	0	0	0	0	0	0	194,900
TALL	0	254,452	0	0	0	0	0	254,452
TOTAL 238319 1	5,423,242	322,775	0	0	0	0	0	5,746,017
TOTAL PROJECT:	5,423,242	322,775	0	0	0	0	0	5,746,017

ITEM NUMBER:23839 DISTRICT:05 ROADWAY ID:110100		PROJECT DESCRI		441) FROM PERKINS UNTY:LAKE PROJECT LENGTH			TYPE OF WORK:AI LANES EXI:		*NON-SIS* CONSTRUCT ADDED: 4/ 4/ 2
FUND CODE	LESS THAN 2021	2021	2022	2023	2024	2025	GREATI THAN 2025	IR	ALL YEARS
	INARY ENGINEERING /				_				
DDR DIH	1,980 125		0 ,227	0 0	0 0	0 0	0 0	0 0	1,980,187 127,780
PHASE: RIGHT	OF WAY / RESPONSIBI	E AGENCY: MANAGED	BY FDOT						
DDR	1,071		0	0	0	0	0	0	1,071,841
DIH	542		0	0	0	0	0	0	542,425
DS SA	9,032	, 369	0	0	0	0	0	0	14,369 9,032,944
SA	3,320		0	0	0	0	0	0	3,320,591
	NMENTAL / RESPONSIE								
DDR TOTAL 238394 3	54 16,142	,094 ,004 2	0 ,227	0 <b>0</b>	0 <b>0</b>	0 <b>0</b>	0 <b>0</b>	0 <b>0</b>	54,094 <b>16,144,231</b>
ITEM NUMBER:23839	94 5	PROJECT DESCRI	PTION:SR 500 (US	441) FROM N OF GRI	FFIN RD TO MARTIN L	JTHER KING			*NON-SIS*
DISTRICT:05 ROADWAY ID:110400	000		CC	UNTY:LAKE PROJECT LENGTH	I: 1.022MI		TYPE OF WORK:SI LANES EXI:		ADDED: 6/ 0/ 0
FUND CODE	LESS THAN 2021	2021	2022	2023	2024	2025	GREAT THAN 2025	ER	ALL YEARS
PHASE: PRELIM DDR	IINARY ENGINEERING / 139		Y: MANAGED BY FDO' 0	Г 0	0	0	0	0	139,987
DIH		,081	0	0	0	0	0	0	21,081
	UCTION / RESPONSIBI		BY FDOT 0	0	0	0	0	0	100 11.
DDR DIH		,114 ,181 1	,318	0	0	0	0	0	170,114 7,499
DS		.987	, 510	0	0	0	0	Ő	4,987
TOTAL 238394 5	342	,350 1	,318	0	0	0	0	0	343,668
TOTAL PROJECT:	16,484	,354 3	,545	0	0	0	0	0	16,487,899
ITEM NUMBER:41067	75 1	DBAIROT DECODI	DTIONICO 40 FROM	MARION CO LINE TO	VOLUCIA CO LINE				*SIS*
DISTRICT:05	5 I	PROUECI DESCRI		UNTY:LAKE	VOLUSIA CO LINE		TYPE OF WORK:PI	&E/EMO STUDY	
ROADWAY ID:111400	000			PROJECT LENGTH	I: 7.796MI				ADDED: 2/ 2/ 2
FUND	LESS THAN						GREAT) THAN	IR	ALL
CODE	2021	2021	2022	2023	2024	2025	2025		YEARS
PHASE: PD &	E / RESPONSIBLE AGE	NCY: MANAGED BY FD	 Эт						
DIH	57	,078 1	,067	0	0	0	0	0	58,145
DS		,450	0	0	0	0	0	0	670,450
TOTAL 410675 1 TOTAL PROJECT:	727 727		,067 ,067	0	0	0	0	0	728,595 728,595

ITEM NUMBER:423347 1 DISTRICT:05 ROADWAY ID:11070000	L	PROJECT DESCRIPTIO		NIAL DR) FROM E UNTY:LAKE PROJECT LENG		TO E OF GRAND HWY		RK:RESURFACING EXIST/IMPROVED/	*NON-SIS* ADDED: 4/4/0
FUND CODE	LESS THAN 2021	2021	2022	2023	20	24 2025	TI	REATER HAN 025	ALL YEARS
PHASE: PRELIMINA DIH	ARY ENGINEERING / RE: 72			 0	0	0	0	0	72
PHASE: CONSTRUCT	TION / RESPONSIBLE A	GENCY: MANAGED BY FI	DOT						
DDR DIH	1,761,138 25,777			0	0	0	0	0	1,761,13
TOTAL 423347 1	1,786,987			0	0	0	0	0	26,350 <b>1,787,560</b>
TOTAL PROJECT:	1,786,987			0	0	0	0	0	1,787,560
ITEM NUMBER:427056 ] DISTRICT:05 ROADWAY ID:11020000	L	PROJECT DESCRIPTIO		FROM CR 565 (VI UNTY:LAKE PROJECT LENG		565A (MONTEVISTA)		RK:PRELIM ENG FC EXIST/IMPROVED/	*SIS* R FUTURE CAPACITY ADDED: 3/ 3/ 2
FUND CODE	LESS THAN 2021	2021	2022	2023	20.	24 2025	TI	REATER HAN 025	ALL YEARS
DHASE: D D & E /	RESPONSIBLE AGENCY	MANAGED BY FDOT							
DIH	68,495			0	0	0	0	0	71,804
LF	763,583	0		0	0	0	0	0	763,583
PHASE: PRELIMINA	ARY ENGINEERING / RE	SPONSIBLE AGENCY: MA	NAGED BY FDOT	2					
DDR	605,369			0	0	0	0	0	605,369
DIH DS	311,568 53,802			0 0	0	0	0	0	320,284 53,802
LF	53,802			0	0	0	0	0	53,802
SA	1,615,124			Ő	0	ő	0	0	1,615,124
	WAY / RESPONSIBLE A								
DDR DIH	103,734 17,770			0 0	0	0	0	0	7,542,300 50,000
				0	Ū	0	0	0	50,000
PHASE: ENVIRONME SL	ENTAL / RESPONSIBLE 2 282,800			0	0	0	0	0	282,800
TOTAL 427056 1	3,933,444	7,482,821		0	0	0	0	0	11,416,265
TOTAL PROJECT:	3,933,444	7,482,821		0	0	0	0	0	11,416,265
ITEM NUMBER:427562 1 DISTRICT:05 ROADWAY ID:11110000	L	PROJECT DESCRIPTIO		E # 110063 PAINT UNTY:LAKE PROJECT LENG				RK:BRIDGE-REPAIR EXIST/IMPROVED/	
	LESS							REATER	
FUND CODE	THAN 2021	2021	2022	2023	20	24 2025		HAN 025	ALL YEARS
PHASE: PRELIMINA BRRP	ARY ENGINEERING / RE 111,763			0	0	0	0	0	111,763
	TION / RESPONSIBLE A			<u>^</u>	-	-	-	-	
BRRP DIH	1,205,426 40,746			0	0	0	0	0	1,205,42 44,95
TOTAL 427562 1	1,357,935			0	0	0	0	0	1,362,143
TOTAL PROJECT:	1,357,935			0	0	0	0	0	1,362,143

DISTRICT:05		PROJECT DESCRIPTIO		R 455 UNTY:LAKE			TYPE C	F WORK:LIGHTING	*NON-SIS*
ROADWAY ID:11090000				PROJECT LENGTH	: .002MI			ANES EXIST/IMPROVE	D/ADDED: 2/ 0/ 0
FUND CODE	LESS THAN 2021	2021	2022	2023	2024	4	2025	GREATER THAN 2025	ALL YEARS
DUNCE: CONCEPTICETO	ON / RESPONSIBLE AG	ENCY. MANACED BY C		COODERATIVE INC					
EB	526	C	)	0	0	0	0	0	52
HSP TOTAL 429606 2	45,930 <b>46,456</b>	380 <b>380</b>		0 <b>0</b>	0 <b>0</b>	0 <b>0</b>	0 <b>0</b>	0	46,31 <b>46,83</b>
TOTAL PROJECT:	46,456	380		0	õ	0	0	0	46,83
ITEM NUMBER:430975 5		DDATECT DESCRIPTIO	N I AKE _ WEKTVA	TRAIL FROM CR 435	TRATIUEADS TO	SD 16			*NON-SIS*
DISTRICT:05		PRODECT DESCRIPTIC		UNTY:LAKE	IKAILHEADS IV	SK 40	TYPE C	F WORK:BIKE PATH/T	
ROADWAY ID:				PROJECT LENGTH	: .000		I	ANES EXIST/IMPROVE	D/ADDED: 0/ 0/ 0
	LESS							GREATER	
FUND	THAN	2021	2022	2023	2024	4	2025	THAN	ALL
CODE	2021	2021	2022	2023	2024	±	2025	2025	YEARS
PHASE: PRELIMINARY TALL	Y ENGINEERING / RESI 229,784	PONSIBLE AGENCY: M (		0	0	0	0	0	229,78
TALT	22,772	7,228		0	0	0	0	0	
	ON / RESPONSIBLE AG	ENCY. MANACED DV E	DOT						
DDR	45,763	ENCI: MANAGED BI F		0	0	0	0	0	45,76
SL	609,766	0		0	0	0	0	0	609,76
SN TALL	1,955,045 5,000	(		0	0	0	0	0	1,955,04 5,00
TALN	224,158	10,558		0	0	0	0	0	234,71
TALT	215,789	23,743		0	0	0	0	0	
	3,308,077	41,529		0	0	0	0	0	
	3,308,077 3,308,077	41,529			0	0	0 0	0 0	
TOTAL 430975 5 TOTAL PROJECT: ITEM NUMBER:433860 1 DISTRICT:05 ROADWAY ID:11020000	3,308,077	41,529	) DN:SR 33 OVER		0 # 110002		0 Type c		3,349,60 *NON-SIS* ACEMENT
TOTAL PROJECT: ITEM NUMBER:433860 1 DISTRICT:05	3,308,077	41,529	) DN:SR 33 OVER	0 GREEN SWAMP BRIDGE UNTY:LAKE	0 # 110002		0 Type c	0 F WORK:BRIDGE REPLA ANES EXIST/IMPROVE	3,349,600 *NON-SIS* ACEMENT
TOTAL PROJECT: ITEM NUMBER:433860 1 DISTRICT:05 ROADWAY ID:11020000 FUND	3,308,077 LESS THAN	41,525	DN:SR 33 OVER CO	0 GREEN SWAMP BRIDGE UNTY:LAKE PROJECT LENGTH	0 # 110002 : .027MI	0	0 TYPE C I	0 F WORK:BRIDGE REPL ANES EXIST/IMPROVE GREATER THAN	3,349,600 *NON-SIS* ACEMENT D/ADDED: 2/ 0/ 0 ALL
TOTAL PROJECT: ITEM NUMBER:433860 1 DISTRICT:05 ROADWAY ID:11020000	3,308,077 LESS	41,529	) DN:SR 33 OVER	0 GREEN SWAMP BRIDGE UNTY:LAKE	0 # 110002	0	0 Type c	0 F WORK:BRIDGE REPLA ANES EXIST/IMPROVE GREATER	ACEMENT D/ADDED: 2/ 0/ 0
TOTAL PROJECT: ITEM NUMBER:433860 1 DISTRICT:05 ROADWAY ID:11020000 FUND CODE 	3,308,077 LESS THAN 2021	41,525	) DN:SR 33 OVER CO 2022	0 GREEN SWAMP BRIDGE UNTY:LAKE PROJECT LENGTH 2023	0 # 110002 : .027MI	0	0 TYPE C I	0 F WORK:BRIDGE REPL ANES EXIST/IMPROVE GREATER THAN	3,349,60 *NON-SIS* ACEMENT D/ADDED: 2/ 0/ 0 ALL
TOTAL PROJECT: ITEM NUMBER:433860 1 DISTRICT:05 ROADWAY ID:11020000 FUND CODE PHASE: PRELIMINARY	3,308,077 LESS THAN 2021  Y ENGINEERING / RESI	41,525 PROJECT DESCRIPTIO	2022 	0 GREEN SWAMP BRIDGE UNTY:LAKE PROJECT LENGTH 2023	0 # 110002 : .027MI 2024	<u>4</u>	0 TYPE C 1 2025	0 F WORK:BRIDGE REPLA ANES EXIST/IMPROVE GREATER THAN 2025	3,349,60 *NON-SIS* ACEMENT D/ADDED: 2/ 0/ 0 ALL YEARS
TOTAL PROJECT: ITEM NUMBER:433860 1 DISTRICT:05 ROADWAY ID:11020000 FUND CODE  PHASE: PRELIMINARY DIH	3,308,077 LESS THAN 2021  Y ENGINEERING / RESI 377,296	41,525 PROJECT DESCRIPTIO	) DN:SR 33 OVER CO 2022 - - ANAGED BY FDO:	0 GREEN SWAMP BRIDGE UNTY:LAKE PROJECT LENGTH 2023 0	0 # 110002 : .027MI  0	0 4 0	0 TYPE C 2025 0	0 F WORK:BRIDGE REPLA ANES EXIST/IMPROVE GREATER THAN 2025  0	3,349,60 *NON-SIS* ACEMENT D/ADDED: 2/ 0/ 0 ALL YEARS 
TOTAL PROJECT: ITEM NUMBER:433860 1 DISTRICT:05 ROADWAY ID:11020000 FUND CODE PHASE: PRELIMINARY DIH DS SA	3,308,077 LESS THAN 2021  Y ENGINEERING / RESI 377,296 247,735 41,700	2021 PONSIBLE AGENCY: M	2022  ANAGED BY FDO: )	0 GREEN SWAMP BRIDGE UNTY:LAKE PROJECT LENGTH 2023 2023 0 0	0 # 110002 : .027MI 	0 4 0 0 0	0 TYPE C 2025 0 0 0	0 F WORK:BRIDGE REPL ANES EXIST/IMPROVE GREATER THAN 2025 0 0 0 0	3,349,600 *NON-SIS* ACEMENT D/ADDED: 2/ 0/ 0 ALL YEARS 
TOTAL PROJECT: ITEM NUMBER:433860 1 DISTRICT:05 ROADWAY ID:11020000 FUND CODE PHASE: PRELIMINARY DI DS SA SABR	3,308,077 LESS THAN 2021 Y ENGINEERING / RESI 377,296 247,735 41,700 148,271	41,525 PROJECT DESCRIPTIO	2022 	0 GREEN SWAMP BRIDGE UNTY:LAKE PROJECT LENGTH 2023 2023 0 0	0 # 110002 : .027MI 	0 4 0 0	0 TYPE C 2025 0 0	0 F WORK:BRIDGE REPLA ANES EXIST/IMPROVE GREATER THAN 2025 0 0	3,349,600 *NON-SIS* ACEMENT D/ADDED: 2/ 0/ 0 ALL YEARS 377,29 247,73
TOTAL PROJECT: ITEM NUMBER:433860 1 DISTRICT:05 ROADWAY ID:11020000 FUND CODE PHASE: PRELIMINARY DI DS SA SABR	3,308,077 LESS THAN 2021  Y ENGINEERING / RESI 377,296 247,735 41,700	41,525 PROJECT DESCRIPTIO	2022 - 2022 - ANAGED BY FDO: ) ) DOT	0 GREEN SWAMP BRIDGE UNTY:LAKE PROJECT LENGTH 2023 2023 0 0	0 # 110002 : .027MI 	0 4 0 0 0	0 TYPE C 2025 0 0 0	0 F WORK:BRIDGE REPL ANES EXIST/IMPROVE GREATER THAN 2025 0 0 0 0	3,349,60 *NON-SIS* ACEMENT D/ADDED: 2/ 0/ 0 ALL YEARS 377,29 247,73 41,70 148,27
TOTAL PROJECT: ITEM NUMBER:433860 1 DISTRICT:05 ROADWAY ID:11020000 FUND CODE PHASE: PRELIMINARY DI DS SA SABR PHASE: RIGHT OF WA NHBR PHASE: CONSTRUCTIC	3,308,077 LESS THAN 2021 Y ENGINEERING / RESI 377,296 247,735 41,700 148,271 AY / RESPONSIBLE AGI 169,034 DN / RESPONSIBLE AGI	41,525 PROJECT DESCRIPTIO	DN:SR 33 OVER CO 2022 - ANAGED BY FDOT ) DOT ) DOT	0 GREEN SWAMP BRIDGE UNTY:LAKE PROJECT LENGTH 2023 2023 2023 0 0 0 0 0 0	0 # 110002 : .027MI 2024 0 0 0 0 0 0 0 0	0 4 0 0 0 0 0 0	0 TYPE C 2025 0 0 0 0 0 0 0	0 F WORK:BRIDGE REPLANES EXIST/IMPROVE GREATER THAN 2025 0 0 0 0 0 0 0 0 0	3,349,60 *NON-SIS* ACEMENT D/ADDED: 2/ 0/ 0 ALL YEARS 377,29 247,73 41,70 148,27 169,03
TOTAL PROJECT: ITEM NUMBER:433860 1 DISTRICT:05 ROADWAY ID:11020000 FUND CODE —— PHASE: PRELIMINARY DIH DS SA SABR PHASE: RIGHT OF WA NHBR PHASE: CONSTRUCTIO ACBR	3,308,077 LESS THAN 2021 Y ENGINEERING / RESI 377,296 247,735 41,700 148,271 AY / RESPONSIBLE AGI 169,034 DN / RESPONSIBLE AGI 1,309,165	41,525 PROJECT DESCRIPTIO	DN:SR 33 OVER CO 2022 - ANAGED BY FDO: ) ) DOT ) DOT	0 GREEN SWAMP BRIDGE UNTY:LAKE PROJECT LENGTH 2023 2023 2023 0 0 0 0 0 0 0 0	0 # 110002 : .027MI 2024 0 0 0 0 0 0 0 0 0 0 0 0	4 0 0 0 0 0 0	0 TYPE C 2025 0 0 0 0 0 0 0 0 0 0 0 0 0	0 F WORK:BRIDGE REPLA ANES EXIST/IMPROVE GREATER THAN 2025 0 0 0 0 0 0 0 0 0 0 0 0 0 0 0 0 0	3,349,60 *NON-SIS* ACEMENT D/ADDED: 2/ 0/ 0 ALL YEARS 377,29 247,73 41,70 148,27 169,03 1,360,56
TOTAL PROJECT: ITEM NUMBER:433860 1 DISTRICT:05 ROADWAY ID:11020000 FUND CODE PHASE: PRELIMINARY DI DS SA SABR PHASE: RIGHT OF WA NHBR PHASE: CONSTRUCTIC	3,308,077 LESS THAN 2021 Y ENGINEERING / RESI 377,296 247,735 41,700 148,271 AY / RESPONSIBLE AGI 1,309,165 1,993,032	41,525 PROJECT DESCRIPTIO	DN:SR 33 OVER CO 2022 - ANAGED BY FDO: ) DOT ) DOT	0 GREEN SWAMP BRIDGE UNTY:LAKE PROJECT LENGTH 2023 2023 2023 0 0 0 0 0 0	0 # 110002 : .027MI 2024 0 0 0 0 0 0 0 0	0 4 0 0 0 0 0 0	0 TYPE C 2025 0 0 0 0 0 0 0	0 F WORK:BRIDGE REPLANES EXIST/IMPROVE GREATER THAN 2025 0 0 0 0 0 0 0 0 0	3,349,60 *NON-SIS* ACEMENT D/ADDED: 2/ 0/ 0 ALL YEARS 377,29 247,73 41,70 148,27 169,03 1,360,56 1,993,03
TOTAL PROJECT: ITEM NUMBER:433860 1 DISTRICT:05 ROADWAY ID:11020000 FUND CODE —— PHASE: PRELIMINARY DIH DS SA SABR PHASE: RIGHT OF WA NHBR PHASE: CONSTRUCTIO ACBR BNBR DDR DIH	3,308,077 LESS THAN 2021 Y ENGINEERING / RESI 377,296 247,735 41,700 148,271 AY / RESPONSIBLE AGI 169,034 DN / RESPONSIBLE AGI 1,309,165 1,993,032 2,163,878 10,087	41,525	DN:SR 33 OVER CO 2022 	0 GREEN SWAMP BRIDGE UNTY:LAKE PROJECT LENGTH 2023 2023 0 0 0 0 0 0 0 0 0 0 0 0 0	0 # 110002 : .027MI 2024 0 0 0 0 0 0 0 0 0 0 0 0 0 0 0 0 0	4 0 0 0 0 0 0 0 0 0 0 0 0 0 0 0 0	0 TYPE C 2025 0 0 0 0 0 0 0 0 0 0 0 0 0	F WORK:BRIDGE REPLA ANES EXIST/IMPROVE GREATER THAN 2025 0 0 0 0 0 0 0 0 0 0 0 0 0	3,349,60 *NON-SIS* ACEMENT D/ADDED: 2/ 0/ 0 ALL YEARS 377,29 247,73 41,70 148,27 169,03 1,360,56 1,993,03 2,163,87 20,00
TOTAL PROJECT: ITEM NUMBER:433860 1 DISTRICT:05 ROADWAY ID:11020000 FUND CODE —— PHASE: PRELIMINARY DIH DS SA SABR PHASE: RIGHT OF WA NHBR PHASE: CONSTRUCTIC ACBR BNBR DDR DIH DS	3,308,077 LESS THAN 2021 Y ENGINEERING / RESI 377,296 247,735 41,700 148,271 AY / RESPONSIBLE AGI 1,309,165 1,993,032 2,163,878 10,087 651,089	41,525	DN:SR 33 OVER CO 2022 	0 GREEN SWAMP BRIDGE UNTY:LAKE PROJECT LENGTH 2023 2023 0 0 0 0 0 0 0 0 0 0 0 0 0	0 # 110002 : .027MI 2024 0 0 0 0 0 0 0 0 0 0 0 0 0 0 0 0 0	4 0 0 0 0 0 0 0 0 0 0 0 0 0 0 0 0 0 0 0	0 TYPE C 2025 0 0 0 0 0 0 0 0 0 0 0 0 0	WORK:BRIDGE REPLA ANES EXIST/IMPROVE      GREATER     THAN     2025     0	3,349,60 *NON-SIS* ACEMENT D/ADDED: 2/ 0/ 0 ALL YEARS 377,29 247,73 41,70 148,27 169,03 1,360,56 1,993,03 2,163,87 20,00 651,08
TOTAL PROJECT: ITEM NUMBER:433860 1 DISTRICT:05 ROADWAY ID:11020000 FUND CODE —— PHASE: PRELIMINARY DIH DS SA SABR PHASE: RIGHT OF WA NHBR PHASE: CONSTRUCTIO ACBR BNBR DDR DIH	3,308,077 LESS THAN 2021 Y ENGINEERING / RESI 377,296 247,735 41,700 148,271 AY / RESPONSIBLE AGI 169,034 DN / RESPONSIBLE AGI 1,309,165 1,993,032 2,163,878 10,087	41,525	DN:SR 33 OVER CO 2022 	0 GREEN SWAMP BRIDGE UNTY:LAKE PROJECT LENGTH 2023 2023 0 0 0 0 0 0 0 0 0 0 0 0 0	0 # 110002 : .027MI 2024 0 0 0 0 0 0 0 0 0 0 0 0 0 0 0 0 0	4 0 0 0 0 0 0 0 0 0 0 0 0 0 0 0 0	0 TYPE C 2025 0 0 0 0 0 0 0 0 0 0 0 0 0	F WORK:BRIDGE REPLA ANES EXIST/IMPROVE GREATER THAN 2025 0 0 0 0 0 0 0 0 0 0 0 0 0	3,349,60 *NON-SIS* ACEMENT D/ADDED: 2/ 0/ 0 ALL YEARS 377,29 247,73 41,70 148,27 169,03 1,360,56 1,993,03 2,163,87 20,00
TOTAL PROJECT: ITEM NUMBER:433860 1 DISTRICT:05 ROADWAY ID:11020000 FUND CODE —— PHASE: PRELIMINARY DIH DS SA SABR PHASE: RIGHT OF WA NHBR PHASE: CONSTRUCTIO ACBR BNBR DDR DIH DS NHBR	3,308,077 LESS THAN 2021 Y ENGINEERING / RESI 377,296 247,735 41,700 148,271 AY / RESPONSIBLE AGI 1,309,165 1,993,032 2,163,878 10,087 651,089	41,525	DN: SR 33 OVER CO 2022 - ANAGED BY FDO: ) DOT ) DOT ) S DOT ) FDOT	0 GREEN SWAMP BRIDGE UNTY:LAKE PROJECT LENGTH 2023 2023 0 0 0 0 0 0 0 0 0 0 0 0 0	0 # 110002 : .027MI 2024 0 0 0 0 0 0 0 0 0 0 0 0 0 0 0 0 0	4 0 0 0 0 0 0 0 0 0 0 0 0 0 0 0 0 0 0 0	0 TYPE C 2025 0 0 0 0 0 0 0 0 0 0 0 0 0	WORK:BRIDGE REPLA ANES EXIST/IMPROVE      GREATER     THAN     2025     0	3,349,60 *NON-SIS* ACEMENT D/ADDED: 2/ 0/ 0 ALL YEARS 377,29 247,73 41,70 148,27 169,03 1,360,56 1,993,03 2,163,87 20,00 651,08

ITEM NUMBER:436127 DISTRICT:05 ROADWAY ID:11020000		PROJECT DESCRIPTION	COUNTY:LA		53MI			ORK:ADD LEFT TURN S EXIST/IMPROVED/	
FUND CODE	LESS THAN 2021	2021	2022	2023	2024	2025		GREATER THAN 2025	ALL YEARS
PHASE: PRELIMINA DIH	ARY ENGINEERING / RE 23,874	SPONSIBLE AGENCY: MAN 13,361	IAGED BY FDOT		0	0	0	0	37,235
DIA DS	429,438		0		0	0	0	0	429,438
		GENCY: MANAGED BY FDO							
DDR DIH	1,357,052		0		0	0	0	0	1,357,052
TOTAL 436127 1	12,125 <b>1,822,489</b>		0		0	0	0	0	22,945 1,846,670
TOTAL PROJECT:	9,179,562		0		0	0	0	0	9,265,056
ITEM NUMBER:434407 DISTRICT:05 ROADWAY ID:11200000		PROJECT DESCRIPTION	COUNTY:LA					ORK:RESURFACING S EXIST/IMPROVED/	*SIS* ADDED: 4/ 4/ 0
FUND CODE	LESS THAN 2021	2021	2022	2023	2024	2025		GREATER THAN 2025	ALL YEARS
PHASE: PRELIMINA DC	ARY ENGINEERING / RE 2,720	SPONSIBLE AGENCY: MAN	IAGED BY FDOT 0		0	0	0	0	2,720
DIH	47,535		0		0	0	0	0	48,296
DS	940,398	8 0	0		0	0	0	0	940,398
		GENCY: MANAGED BY FDC							
DDR DIH	1,950,467 5,288		0		0	0	0	0	1,950,467 5,288
DIH	483,219		0		0	0	0	0	483,219
SA	6,110,658		0		0	0	0	Ő	6,116,613
TOTAL 434407 1	9,540,285		0		0	0	0	Ō	9,547,001
TOTAL PROJECT:	9,540,285	6,716	0		0	0	0	0	9,547,001
ITEM NUMBER:435859 DISTRICT:05 ROADWAY ID:11070000		PROJECT DESCRIPTION	COUNTY:LA			TO CR 33		ORK:ADD LANES & R S EXIST/IMPROVED/	
FUND CODE	LESS THAN 2021	2021	2022	2023	2024	2025		GREATER THAN 2025	ALL YEARS
		SPONSIBLE AGENCY: MAN							
DDR	5,167,248		0		0	0	0	0	5,167,248
DIH DS	98,448 492,371		0 0		0 0	0 0	0 0	0 0	112,194 492,371
PHASE: ENVIRONM	ENTAL / RESPONSIBLE .	AGENCY: MANAGED BY FI	DOT						
DDR	0		0		0	0	0	0	524,000
TOTAL 435859 5	5,758,067		0		0	0	0	0	6,295,813
TOTAL PROJECT:	5,758,067	537,746	0		U	U	U	0	6,295,813

ITEM NUMBE DISTRICT:0 ROADWAY ID			PROJECT DESCR	LPTION:SR25 (US 2 C	OUNTY:LAKE	O GREATER GROV	VES/GOLDEN EAGLE			WORK:LIGHTING NES EXIST/IMPROVED/	*SIS* ADDED: 6/ 0/ 0
	FUND CODE	LESS THAN 2021	2021	2022	2023		2024	2025		GREATER THAN 2025	ALL YEARS
PHASE:	PRELIMINARY DS	ENGINEERING / R 36,80		Y: MANAGED BY FDO	 О ТС 0	0	0		0	0	36,86
PHASE:	CONSTRUCTION	I / RESPONSIBLE 2,07	AGENCY: MANAGED	BY FDOT 0	0	0	0		0	0	2,07
PHASE:	CONSTRUCTION	/ RESPONSTRUE	AGENCY: MANAGED	BY LAKE COUNTY							
111101	DDR			),000	0	0	0		0	0	900,00
	DS	18,84		0	0	0	0		0	0	18,84
TOTAL 4370		57,77		,000	0	0	0		0	0	957,77
TOTAL PROJ	ECT:	57,77	73 900	,000	0	0	0		0	0	957,77
ITEM NUMBE DISTRICT:0 ROADWAY ID			PROJECT DESCR	IPTION:SR 46 FROM C	OUNTY:LAKE	VIEW LANE TO EA	AST OF ROUND LAK	E ROAD		WORK:LANDSCAPING NES EXIST/IMPROVED/	*NON-SIS* ADDED: 2/ 0/ 0
	FUND CODE	LESS THAN 2021	2021	2022	2023		2024	2025		GREATER THAN 2025	ALL YEARS
PHASE:	DRELTMINARY	ENGINEERING / R	ESPONSIBLE AGENC	Y: MANAGED BY FD	 )ਸਾ						
1 111 10 11 -	DDR	12,25		0	0	0	0		0	0	12,25
	DIH	1,41		3,588	0	Ő	0		0	0	5,00
PHASE:			AGENCY: MANAGED		0	2			2	0	245.00
	DDR DIH	347,98		0 5,436	0	0	0		0	0	347,9 25,4
TOTAL 4371		361,64		<b>,4</b> 30 <b>,024</b>	0	0	0		0	0	390,6
TOTAL PROJ		361,64		0,024	0	ő	0		ő	0	390,6
TEM NUMBE DISTRICT:0 ROADWAY ID			PROJECT DESCR.	IPTION:SR 25/US 2 C	OUNTY:LAKE	DAD TO ARLINGTO	ON RIDGE			WORK:RESURFACING WES EXIST/IMPROVED/	*SIS* ADDED: 4/ 4/ 0
	FUND	LESS THAN								GREATER THAN	ALL
	CODE	2021	2021	2022	2023		2024	2025		2025	YEARS
PHASE:	PRELIMINARY	ENGINEERING / R	ESPONSIBLE AGENC	Y: MANAGED BY FD	 ЭТ						
	DDR	286,43		0	0	0	0		0	0	286,43
	DIH	150,29		3,649	0	0	0		0	0	158,94
	DS	65,39		0	0	0	0		0	0	65,39
DHASE:	CONSTRUCTION DDR	I / RESPONSIBLE 4,994,10	AGENCY: MANAGED	BY FDOT 0	0	0	0		0	0	4,994,1
111101	DIH	6,38		0	0	0	0		0	0	6,38
1 111011 -		2,347,1		0	0	0	0		Ō	Ō	2,347,12
1 111011 -	DS	2,51,1									
111101	DS NHRE	372,27	71	0	0	0	0		0	0	
	DS NHRE SA	372,2 855,4	71 78	659	0	0	0		0	0	372,2 856,1
OTAL 4373	DS NHRE SA 27 1	372,27	71 78 36 9			-					

### LAKE-SUMTER MPO

ITEM NUMBER:439138 DISTRICT:05 ROADWAY ID:1105000		PROJECT DESCRIPTI		STREET) FROM W UNTY:LAKE PROJECT LEN	NORTON AVE		NDERS DR		F WORK:RESURFACING ANES EXIST/IMPROVE	
FUND CODE	LESS THAN 2021	2021	2022	2023		2024	2025		GREATER THAN 2025	ALL YEARS
		RESPONSIBLE AGENCY: I								
DIH DS	264,8 172,9		2 0	0 0	0 0		0 0	0 0	(	
PHASE: CONSTRU	JCTION / RESPONSIBLE	AGENCY: MANAGED BY	FDOT							
DDR	3,864,0			0	0		0	0	(	
DIH	13,2			0	0		0 0	0	(	
TOTAL 439138 1 TOTAL PROJECT:	4,315,1 4,315,1			0 0	0 0		0	0 0	c c	
ITEM NUMBER:439139 DISTRICT:05	91	PROJECT DESCRIPTI		ARLINGTON RIDGE UNTY:LAKE	BLVD TO CR	33		TYPE OF	WORK:RESURFACING	*NON-SIS*
ROADWAY ID:1120000	00		00		IGTH: 1.689M	I			ANES EXIST/IMPROVE	
	LESS								GREATER	
FUND CODE	THAN 2021	2021	2022	2023		2024	2025		THAN 2025	ALL YEARS
PHASE: PRELIMI DDR	NARY ENGINEERING / 1 523,7	RESPONSIBLE AGENCY: 1	1ANAGED BY FDOI 0	0	0		0	0	(	523,73
DIH	30,8			0	0		0	0	(	
DS	155,6		0	0	0		0	0	(	
		AGENCY: MANAGED BY								
DDR	1,011,7		0	0	0		0	0	(	
DIH DS	13,8	0 5,13	0	0	0		0	0	(	, 5,125
NHRE	1,064,7		0	0	0		0	0	(	
SA	1,788,7		0	0	0		0	0	(	
TOTAL 439139 1	4,589,4		1	Ō	Ō		Ō	Ō	Ċ	
TOTAL PROJECT:	4,589,4			0	0		0	0	0	
ITEM NUMBER:439886	5 1	PROJECT DESCRIPTI	ON:LAKE COUNTY	PEDESTRIAN LTG	HTING BUNDLE	۵				*SIS*
DISTRICT:05		1100201 22201111		JNTY:LAKE				TYPE OF	WORK:LIGHTING	515
ROADWAY ID:1120000	00			PROJECT LEN	IGTH: 18.585M	I		LZ	ANES EXIST/IMPROVE	D/ADDED: 6/ 0/ 0
	LESS								GREATER	
FUND CODE	THAN 2021	2021	2022	2023		2024	2025		THAN 2025	ALL YEARS
PHASE: PRELIMI	NARY ENGINEERING /	RESPONSIBLE AGENCY: I		 ,						
DIH	1,3			0	0		0	0	(	) 2,26
HSP TOTAL 439886 1	138,0		0	0 <b>0</b>	0		0	0 <b>0</b>	( (	
	139,3	55 94								

PHASE: PRELIMINARY ENGINEERING / RESPONSIBLE AGENCY: MANAGED BY FDOT DIH 3,956 6,044

### 

ITEM NUMBER:439886 2 DISTRICT:05 ROADWAY ID:11200000		PROJECT DESCRIPTION		UNTY:LAKE	HTING BUNDLE GTH: 18.585M					F WORK:LIGHTING ANES EXIST/IMPROV	'ED/ADDEI	*SIS* D: 6/ 0/ 0
FUND CODE	LESS THAN 2021	2021	2022	2023		2024		2025		GREATER THAN 2025	ALI YEZ	
PHASE: CONSTRUCTIO ACSS TOTAL 439886 2 TOTAL PROJECT:	ON / RESPONSIBLE 260,00 <b>260,0</b> 0 <b>399,3</b> 5	00 25,000	E ENERGY FL	DRIDA, LLC 0 0 0	0 0 0		0 0 0		0 0 0		0 0 0	285,000 <b>285,000</b> <b>425,30</b>
ITEM NUMBER:441137 1 DISTRICT:05 ROADWAY ID:11002000		PROJECT DESCRIPTION		UNTY:LAKE	TTLE BRUSH C GTH: 1.093M		27 (S 14	TH STREET	TYPE OF	F WORK:RESURFACIN ANES EXIST/IMPROV		*NON-SIS* D: 4/ 4/ 0
FUND CODE	LESS THAN 2021	2021	2022	2023		2024		2025		GREATER THAN 2025	ALI YEZ	
PHASE: PRELIMINAR DDR DIH DS	Y ENGINEERING / F 501,10 21,59 5,48	50 18,699	IAGED BY FDO:	Г 0 0 0	0 0 0		0 0 0		0 0 0		0 0 0	803,000 40,249 5,480
PHASE: CONSTRUCTIO DDR DIH TOTAL 441137 1 TOTAL PROJECT:	ON / RESPONSIBLE 528,19 528,19		ЭТ	0 0 0 0	0 0 0 0		0 0 0 0		0 0 0 0		0 0 0 0	2,285,568 10,260 <b>3,144,557</b> <b>3,144,557</b>
ITEM NUMBER:441167 1 DISTRICT:05 ROADWAY ID:11140000		PROJECT DESCRIPTION		ST JOHNS RIVER UNTY:LAKE PROJECT LEN						7 WORK:BRIDGE-REP ANES EXIST/IMPROV		
FUND CODE	LESS THAN 2021	2021	2022	2023		2024		2025		GREATER THAN 2025	ALI YEZ	
PHASE: PRELIMINAR BRRP DIH DS	Y ENGINEERING / F 24,9 1,99 55,93	92 610	NAGED BY FDO	Г 0 0 0	0 0 0		0 0 0		0 0 0		0 0 0	24,970 2,602 55,932
PHASE: CONSTRUCTIO BRRP DDR DIH	724,9	55 0 94 9,520 07 0	ĴΤ	0 0 0 0	0 0 0 0 <b>0</b>		0 0 0 0		0 0 0 0 0		0 0 0 0 0 0	724,971 455 17,714 5,807 <b>832,451</b>
DS TOTAL 441167 1 TOTAL PROJECT:	822,32 822,32			0	0		0		0		0	832,451
DS TOTAL 441167 1	822,32			0 .35 MILES W OF UNTY:LAKE	0		0		TYPE OF	F WORK:RESURFACIN ANES EXIST/IMPROV	IG	832,451 *NON-SIS* D: 2/ 2/ 0

0

0

0

0

0

10,000

PAGE <b>11</b> LAKE-SUMTER MPO			OFFI MPC = H	ARTMENT OF TRANSE CE OF WORK PROGRA ROLLFORWARD REPO IGHWAYS		DATE RUN: 07/01/2020 TIME RUN: 11.18.04 MBRMPOTP			
PHASE: CONSTRUCTI DDR DIH TOTAL 442910 1 TOTAL PROJECT:			0 0 0 0		0 0 0 0	0 0 0 0	0 0 0 0	0 0 0 0	3,281,822 10,260 3,302,082 3,302,082
ITEM NUMBER:443508 1 DISTRICT:05 ROADWAY ID:11000067		PROJECT DESCRIPTION	I:LAKE ELLA ROAD FRC COUNTY:LA PRC			(US 27 / US 441	TYPE OF WORK:S	AFETY PROJECT ST/IMPROVED/ADI	*NON-SIS* ED: 2/ 2/ 0
FUND CODE	LESS THAN 2021	2021	2022	2023	2024	2025	GREAT THAN 2025	1	LL ÆARS
PHASE: PRELIMINAN ACSS	RY ENGINEERING / R 180,13	ESPONSIBLE AGENCY: MAI	NAGED BY LAKE COUNT		0	0	0	0	185,130
PHASE: CONSTRUCT ACSS TOTAL 443508 1 TOTAL PROJECT:			KE COUNTY 409,180 409,180 409,180		0 0 0	0 0 0	0 0 0	0 0 0	409,180 <b>594,310</b> <b>594,310</b>
ITEM NUMBER:443511 1 DISTRICT:05 ROADWAY ID:11570000		PROJECT DESCRIPTION	COUNTY:LA				TYPE OF WORK:S LANES EXI	AFETY PROJECT ST/IMPROVED/ADI	*NON-SIS* ED: 2/ 0/ 0
FUND CODE	LESS THAN 2021	2021	2022	2023	2024	2025	GREAT THAN 2025	1	LL TEARS
PHASE: PRELIMINAF ACSS SA	RY ENGINEERING / R 597,30 7,94		NAGED BY LAKE COUNTY 0 0		0	0	0 0	0 0	605,325 7,945
PHASE: CONSTRUCT ACSS TOTAL 443511 1 TOTAL PROJECT:			KE COUNTY 2,232,000 2,232,000 2,232,000		0 0 0	0 0 0	0 0 0	0 0 0	2,232,000 2,845,270 2,845,270

### LAKE-SUMTER MPO

### FLORIDA DEPARTMENT OF TRANSPORTATION OFFICE OF WORK PROGRAM MPO ROLLFORWARD REPORT \_\_\_\_\_ HIGHWAYS \_\_\_\_\_

### DATE RUN: 07/01/2020 TIME RUN: 11.18.04 MBRMPOTP

DISTRICT:05	424883 1		PROJECT DESCRIPTIO		FROM SR48/CR47	5 (MAIN ST) TO SOUTH	OF SE 13TH AV		WORK:RESURFACING	*NON-SIS*
ROADWAY ID:18	8010000			600	PROJECT LENG	TH: 6.315MI			NES EXIST/IMPROVED/	ADDED: 2/ 2/ 0
	FUND CODE	LESS THAN 2021	2021	2022	2023	2024	20	25	GREATER THAN 2025	ALL YEARS
-										
			PONSIBLE AGENCY: M		<u>^</u>	<u>^</u>	0	0	0	0.5
	DIH DS	27,843 299,891	C		0 0	0 0	0	0	0 0	27,8 299,8
										, .
	AILROAD & U DS	363,158	SIBLE AGENCY: MANA		0	0	0	0	0	363,1
DHASE: CC	NIGTRICTION	/ PESDONSTRLE AC	ENCY: MANAGED BY F	DOT						
I	DC	86	C		0	0	0	0	0	
	DIH	41,228	4,062		0	0	0	0	0	45,2
	DS EB	421,263	( (		0	0 0	0	0	0	421,2
	SE	39,205 86,453	(		0	0	0	0	0	39,2 86,4
	SL	2,165,617	(		0	Ö	0	0	0	2,165,6
OTAL 424883		3,444,744	4,062		Ō	0	0	0	0	3,448,8
TOTAL PROJEC	т:	3,444,744	4,062		0	0	0	0	0	3,448,8
TEM NUMBER: ISTRICT:05 OADWAY ID:18			PROJECT DESCRIPTIC		2 44 NTY:SUMTER PROJECT LENG	TH: .183MI			WORK:ADD TURN LANE NES EXIST/IMPROVED/	
		LESS							GREATER	
	FUND CODE	THAN 2021	2021	2022	2023	2024	20	25	THAN 2025	ALL YEARS
-			2021	2022					2025	1EAR5
	DET TMTNINDV	ENCINEEDING / DECI	PONSIBLE AGENCY: M	NACED DV EDOT						
	DIH	3,677	CONSIBLE AGENCI: M		0	0	0	0	0	3,6
	DS	8,471	C		0	0	0	0	0	8,4
I	LFP	341,180	C		0	0	0	0	0	341,1
PHASE: RI	IGHT OF WAY	/ RESPONSIBLE AG	ENCY: MANAGED BY F	DOT						
I	LFP	37,964	C		0	0	0	0	0	37,9
			ENCY: MANAGED BY F	DOT						
т	DDR	38,117	(		0	0	0	0	0	38,1
	DIH	26,895	( (		0	0	0	0	0	26,8
I	D.C.					U			0	4
I	DS	404				0	-	-	0	606 0
I	LFP	564,969	41,080 <b>41,080</b>		0 0 0	0	0 0 0	0 0 0	0 <b>0</b>	
I I OTAL 430188	LFP 1		41,080		0		0	0	-	606,0 1,062,7 1,062,7
I I I	LFP 1	564,969 1,021,677	41,080 <b>41,080</b>		0 <b>0</b>	Ō	0 0	0 0	ō	1,062,7
TTEM NUMBER:4	LFP 1 T:	564,969 1,021,677 1,021,677	41,080 <b>41,080</b>	N:SR 471 AT CF	0 0 0 2 528	Ō	0 0	0 0 0	0	1,062,7 1,062,7 *NON-SIS*
I OTAL 430188 OTAL PROJECT TEM NUMBER:4 ISTRICT:05	LFP 1 T: 434456 1	564,969 1,021,677 1,021,677	41,080 41,080 41,080	N:SR 471 AT CF	0 0 0 2 528 NTY:SUMTER	0 0	0 0	0 0 0 TYPE OF	0 0	1,062,7 1,062,7 *NON-SIS* (S)
I OTAL 430188 OTAL PROJECT TEM NUMBER:4	LFP 1 T: 434456 1	564,969 1,021,677 1,021,677	41,080 41,080 41,080	N:SR 471 AT CF	0 0 0 2 528	0 0	0 0	0 0 0 TYPE OF	0	1,062,7 1,062,7 *NON-SIS* (S)
I I OTAL 430188 OTAL PROJEC	LFP 1 T: 434456 1	564,969 1,021,677 1,021,677	41,080 41,080 41,080	N:SR 471 AT CF	0 0 0 2 528 NTY:SUMTER	0 0	0 0	0 0 0 TYPE OF	0 0	1,062,7 1,062,7 *NON-SIS* (S)
I OTAL 430188 OTAL PROJEC TEM NUMBER:4 ISTRICT:05 OADWAY ID:18	LFP 1 T: 434456 1 8030000 FUND	564,969 1,021,677 1,021,677 LESS THAN	41,080 41,080 41,080 PROJECT DESCRIPTIO	N:SR 471 AT CF COU	0 0 0 x 528 NTY:SUMTER PROJECT LENG	0 0 TH: .368MI	0 0 0	0 0 0 TYPE OF LA	0 0 WORK:ADD TURN LANE NES EXIST/IMPROVED/. GREATER THAN	1,062,7 1,062,7 *NON-SIS* (S) ADDED: 2/ 0/ 1 ALL
I OTAL 430188 OTAL PROJEC TEM NUMBER:4 ISTRICT:05 OADWAY ID:18	LFP 1 T: 434456 1 8030000	564,969 1,021,677 1,021,677	41,080 41,080 41,080	N:SR 471 AT CF	0 0 0 2 528 NTY:SUMTER	0 0	0 0 0	0 0 0 TYPE OF	0 0 WORK:ADD TURN LANE NES EXIST/IMPROVED/. GREATER	1,062, 1,062, *NON-SIS (S) ADDED: 2/ 0/ 1
I OTAL 430188 OTAL PROJEC TEM NUMBER:4 ISTRICT:05 OADWAY ID:18	LFP 1 T: 434456 1 8030000 FUND	564,969 1,021,677 1,021,677 LESS THAN	41,080 41,080 41,080 PROJECT DESCRIPTIO	N:SR 471 AT CF COU	0 0 0 x 528 NTY:SUMTER PROJECT LENG	0 0 TH: .368MI	0 0 0	0 0 0 TYPE OF LA	0 0 WORK:ADD TURN LANE NES EXIST/IMPROVED/. GREATER THAN	1,062, 1,062, *NON-SIS (S) ADDED: 2/ 0/ 1 ALL
TEM NUMBER:4 ISTRICT:05 OADWAY ID:11	LFP 1 7: 434456 1 8030000 FUND CODE RELIMINARY	564,969 1,021,677 1,021,677 1,021,677 LESS THAN 2021 	41,080 41,080 41,080 PROJECT DESCRIPTIO	NN:SR 471 AT CF COU 2022 ANAGED BY FDOT	0 0 0 2 528 NTY:SUMTER PROJECT LENG 2023	0 0 TH: .368MI 2024	0 0 0 20	0 0 0 TYPE OF LA 125	0 0 WORK:ADD TURN LANE NES EXIST/IMPROVED/. GREATER THAN 2025	1,062, 1,062, *NON-SIS: (S) ADDED: 2/ 0/ 1 ALL YEARS
TEM NUMBER: OTAL 430188 OTAL PROJECT TEM NUMBER: ISTRICT:05 OADWAY ID:18 I PHASE: PF I	LFP 1 T: 434456 1 8030000 FUND CODE RELIMINARY DDR	564,969 1,021,677 1,021,677 1,021,677 LESS THAN 2021 ENGINEERING / RESI 33,941	41,080 41,080 41,080 PROJECT DESCRIPTIO	N:SR 471 AT CF COU 2022 ANAGED BY FDOT	0 0 0 x 528 NTY:SUMTER PROJECT LENG 2023 0	0 0 TH: .368MI  0	0 0 0 20 0	0 0 0 TYPE OF LA 25 0	0 0 WORK:ADD TURN LANE NES EXIST/IMPROVED/. GREATER THAN 2025 0	1,062,7 1,062,7 *NON-SIS* (S) ADDED: 2/ 0/ 1 ALL YEARS 
I TEM NUMBER: ISTRICT:05 DADWAY ID:11 PHASE: PF I I	LFP 1 434456 1 8030000 FUND CODE RELIMINARY DDR DIH	564,969 1,021,677 1,021,677 1,021,677 LESS THAN 2021 ENGINEERING / RESI 33,941 42,378	41,080 41,080 41,080 PROJECT DESCRIPTIO	2022 ANAGED BY FDOT	0 0 0 0 0 0 0 0 0 0 0 0 0 0	0 0 TH: .368MI  0 0	0 0 0 0 0 0 0	0 0 0 TYPE OF LA 25 0 0	0 0 WORK:ADD TURN LANE NES EXIST/IMPROVED/. GREATER THAN 2025 0 0	1,062,7 1,062,7 *NON-SIS <sup>4</sup> (S) ADDED: 2/ 0/ 1 ALL YEARS 33,6 46,1
I I OTAL 430188 OTAL PROJECT ISTRICT:05 OADWAY ID:11 I PHASE: PF I I	LFP 1 T: 434456 1 8030000 FUND CODE RELIMINARY DDR	564,969 1,021,677 1,021,677 1,021,677 LESS THAN 2021 ENGINEERING / RESI 33,941	41,080 41,080 41,080 PROJECT DESCRIPTIO	2022 ANAGED BY FDOT	0 0 0 x 528 NTY:SUMTER PROJECT LENG 2023 0	0 0 TH: .368MI  0	0 0 0 20 0	0 0 0 TYPE OF LA 25 0	0 0 WORK:ADD TURN LANE NES EXIST/IMPROVED/. GREATER THAN 2025 0	1,062,7 1,062,7 *NON-SIS <sup>4</sup> (S) ADDED: 2/ 0/ 1 <u>ALL</u> YEARS 
TEM NUMBER: ISTRICT:05 OADWAY ID:14 PHASE: PF I PHASE: CO	LFP 1 7: 434456 1 8030000 FUND CODE RELIMINARY DDR NETRUCTION	564,969 1,021,677 1,021,677 1,021,677 LESS THAN 2021 ENGINEERING / RESI 33,941 42,378 206,394	41,080 41,080 41,080 PROJECT DESCRIPTIO 2021 PONSIBLE AGENCY: M 3,724 ENCY: MANAGED BY F	DN:SR 471 AT CF COU 2022 ANAGED BY FDOT	0 0 0 0 0 0 0 0 0 0 0 0 0 0 0	0 0 TH: .368MI  0 0 0 0		0 0 0 TYPE OF LA 25 0 0 0	0 0 WORK:ADD TURN LANE NES EXIST/IMPROVED/. GREATER THAN 2025 0 0 0	1,062,7 1,062,7 *NON-SIS <sup>7</sup> ADDED: 2/ 0/ 1 ALL YEARS 33,9 46,1 206,3
TEM NUMBER:4 TEM NUMBER:4 ISTRICT:05 OADWAY ID:18 PHASE: PF I PHASE: CC I	LFP 1 T: 434456 1 8030000 FUND CODE RELIMINARY DDR DIH DS	564,969 1,021,677 1,021,677 1,021,677 LESS THAN 2021 ENGINEERING / RESI 33,941 42,378 206,394	41,080 41,080 41,080 PROJECT DESCRIPTIO 2021 PONSIBLE AGENCY: M 3,724	N:SR 471 AT CF COU 2022 ANAGED BY FDOT	0 0 0 0 0 0 0 0 0 0 0 0 0 0	0 0 TH: .368MI  0 0	0 0 0 0 0 0 0	0 0 0 TYPE OF LA 25 0 0	0 0 WORK:ADD TURN LANE NES EXIST/IMPROVED/. GREATER THAN 2025 0 0	1,062, 1,062, *NON-SIS ADDED: 2/ 0/ 1 ALL YEARS 33,6 46,2

PAGE <b>13</b> LAKE-SUMTER MPO			OFFIC MPO == HI	RTMENT OF TRANSPORT E OF WORK PROGRAM ROLLFORWARD REPORT ======= GHWAYS =============	FATION		DA	TE RUN: 07/01/2020 TIME RUN: 11.18.04 MBRMPOTP
DS TOTAL 434456 1 TOTAL PROJECT:	4,519 976,950 976,950	0 3,724 3,724	0 0 0	0 0 0	0 0 0	0 0 0	0 0 0	4,519 980,674 980,674
ITEM NUMBER:435662 1 DISTRICT:05 ROADWAY ID:18110000	F	PROJECT DESCRIPTION: S	COUNTY:SUM			TYPE OF	WORK:RESURFACING NES EXIST/IMPROVED/	*NON-SIS* ADDED: 2/ 2/ 0
FUND CODE	LESS THAN 2021	2021	2022	2023	2024	2025	GREATER THAN 2025	ALL YEARS
PHASE: PRELIMINARY DDR DIH DS	ENGINEERING / RESP 265,166 25,792 747	ONSIBLE AGENCY: MANA 0 4,690 0	GED BY FDOT 0 0 0	0 0 0	0 0 0	0 0 0	0 0 0	265,166 30,482 747
PHASE: CONSTRUCTION DDR DIH DS TOTAL 435662 1 TOTAL PROJECT:	<pre>N / RESPONSIBLE AGE 3,962,272 19,524 24,123 4,297,624 4,297,624</pre>	NCY: MANAGED BY FDOT 0 0 4,690 4,690	0 0 0 0 0	0 0 0 0 0 0	0 0 0 0 0	0 0 0 0 0	0 0 0 0 0	3,962,272 19,524 24,123 4,302,314 4,302,314
ITEM NUMBER:435859 3 DISTRICT:05 ROADWAY ID:18030000	F	ROJECT DESCRIPTION:	COUNTY:SUM			TYPE OF	WORK:ADD LANES & R NES EXIST/IMPROVED/	
FUND CODE	LESS THAN 2021	2021	2022	2023	2024	2025	GREATER THAN 2025	ALL YEARS
PHASE: PRELIMINARY DDR DIH DS	ENGINEERING / RESP 3,679,521 196,903 42,997	ONSIBLE AGENCY: MANA 200,000 40,099 0	GED BY FDOT 0 0 0	0 0 0	0 0 0	0 0 0	0 0 0	3,879,521 237,002 42,997
PHASE: RIGHT OF WAY DDR DIH	/ RESPONSIBLE AGE 1,456,785 96,305	NCY: MANAGED BY FDOT 2,261,619 128,695	1,700,000 110,000	331,000 0	0 0	0 0	0 0	5,749,404 335,000
PHASE: CONSTRUCTION DI DIH	I / RESPONSIBLE AGE 0 0	NCY: MANAGED BY FDOT 0 0	28,659,421 52,650	0 0	0 0	0 0	0 0	28,659,421 52,650
PHASE: ENVIRONMENTA DDR TOTAL 435859 3 TOTAL PROJECT: TOTAL DIST: 05 TOTAL HIGHWAYS	AL / RESPONSIBLE AG 0 5,472,511 5,472,511 499,218,560 499,218,560	ENCY: MANAGED BY FDO 2,550,000 5,180,413 5,180,413 24,128,705 24,128,705	T 30,522,071 30,522,071 33,163,251 33,163,251	331,000 331,000 331,000 331,000	0 0 0 0 0	0 0 0 0 0	0 0 0 0 0	2,550,000 41,505,995 41,505,995 556,841,516 556,841,516

ROADWAY ID	5 0:11470000				PROJECT LENGTH		PLAZA (MP 288)		ITS COMMUNICATI IST/IMPROVED/AI	
	FUND CODE	LESS THAN 2021	2021	2022	2023	2024	2025	GREA THAN 2025	ſ	ALL YEARS
PHASE: TOTAL 4322 TOTAL PROJ	PKYI 200 1	N / RESPONSIBLE AGE 238,799 238,799 238,799	NCY: MANAGED BY FDO 1,500 1,500 1,500	Т	0 0 0	0 0 0	0 0 0	0 0 0	0 0 0	240,29 240,29 240,29
ITEM NUMBE DISTRICT:0 ROADWAY ID		1	PROJECT DESCRIPTION		RCHANGE (TPK MP YY:LAKE PROJECT LENGTH				INTERCHANGE (NE IST/IMPROVED/AI	
	FUND CODE	LESS THAN 2021	2021	2022	2023	2024	2025	GREA THAN 2025	ſ	ALL YEARS
PHASE:	PRELIMINARY PKYI	ENGINEERING / RESP 2,260,362	ONSIBLE AGENCY: MAN 3,370	AGED BY FDOT	0	0	0	0	0	2,263,73
PHASE:	RIGHT OF WAY PKYI	Y / RESPONSIBLE AGE 469	NCY: MANAGED BY FDC 531	Т	0	0	0	0	0	1,00
PHASE: IOTAL 4338 IOTAL PROJ	PKYI 330 1	D / RESPONSIBLE AGE 32,132,676 <b>34,393,507</b> <b>34,393,507</b>	NCY: MANAGED BY FDC 7,407 11,308 11,308	Т	0 0	0 0	0 0	0 <b>0</b>	0	32,140,08 <b>34,404,81</b>
1011111 11100	JECT:	34,393,307	11,500		0	0	0	0	0	34,404,81
ITEM NUMBE DISTRICT:0	ER:435785 1				-	MINNEOLA (274-279.2	-	TYPE OF WORK:	0 ADD LANES & REC IIST/IMPROVED/AI	*SIS* CONSTRUCT
	ER:435785 1				ANGE/LAKE C/L - TY:LAKE	MINNEOLA (274-279.2	-	TYPE OF WORK:	ADD LANES & REC IST/IMPROVED/AI	*SIS* CONSTRUCT
ITEM NUMBE DISTRICT:0 ROADWAY ID	ER:435785 1 5 0:11470000 FUND CODE 	LESS THAN	2021	COUNT	ANGE/LAKE C/L - Y:LAKE PROJECT LENGTH	MINNEOLA (274-279.2 I: 5.137MI	) (4T08 LNS)	TYPE OF WORK: LANES EX GREA THAN	ADD LANES & REC IST/IMPROVED/AI	*SIS* CONSTRUCT DDED: 4/4/4 ALL YEARS
TIEM NUMBE DISTRICT:0 ROADWAY ID PHASE:	ER:435785 1 5 5:11470000 FUND CODE P D & E / RI PKYI	LESS THAN 2021 ESPONSIBLE AGENCY: 5,574	2021 MANAGED BY FDOT	COUN1 2022	ANGE/LAKE C/L - 'Y':LAKE PROJECT LENGTH 2023	MINNEOLA (274-279.2 I: 5.137MI 2024	) (4T08 LNS) 2025	TYPE OF WORK: LANES EX GREA THAN 2025	ADD LANES & REC IST/IMPROVED/AI TER	*SIS* CONSTRUCT DDED: 4/4/4 ALL YEARS 5,72
DISTRICT:0 ROADWAY ID PHASE: PHASE:	ER:435785 1 5 5:11470000 FUND CODE P D & E / RI PKYI PRELIMINARY PKYI	LESS THAN 2021 ESPONSIBLE AGENCY: 5,574 ENGINEERING / RESP 13,179,052	2021 MANAGED BY FDOT 155 ONSIBLE AGENCY: MAN	COUNT 2022 AGED BY FDOT	ANGE/LAKE C/L - YY:LAKE PROJECT LENGTH 2023 0	MINNEOLA (274-279.2 I: 5.137MI  0	) (4T08 LNS) 2025 0	TYPE OF WORK: LANES EX GREA THAN 2025	ADD LANES & REC IST/IMPROVED/AI TER	*SIS* CONSTRUCT DDED: 4/4/4 ALL YEARS 5,72 13,180,71
DITEM NUMBE DISTRICT:0 ROADWAY ID PHASE: PHASE: PHASE:	ER:435785 1 5 5:11470000 FUND CODE P D & E / RI PKYI PRELIMINARY PKYI RIGHT OF WAT	LESS THAN 2021 ESPONSIBLE AGENCY: 5,574 ENGINEERING / RESP 13,179,052 Y / RESPONSIBLE AGE 4,203,335	2021 MANAGED BY FDOT 155 ONSIBLE AGENCY: MAN 1,666 NCY: MANAGED BY FDC	COUNT 2022 AGED BY FDOT T	ANGE/LAKE C/L - YY:LAKE PROJECT LENGTH 2023 0 0	MINNEOLA (274-279.2 I: 5.137MI  0 0 0	) (4T08 LNS) 2025 0 0	TYPE OF WORK: LANES EX GREA THAN 2025 0 0	ADD LANES & REC IST/IMPROVED/AI ITER 0 0	*SIS* CONSTRUCT DDED: 4/4/4 ALL YEARS 5,72 13,180,71 7,783,73
ITEM NUMBE DISTRICT:0 ROADWAY ID PHASE: PHASE: PHASE: PHASE:	ER:435785 1 5 5 11470000 FUND CODE P D & E / RI PKYI PRELIMINARY PKYI RIGHT OF WA PKYI RAILROAD & 1 PKYI	LESS THAN 2021 ESPONSIBLE AGENCY: 5,574 ENGINEERING / RESP 13,179,052 Y / RESPONSIBLE AGE 4,203,335 UTILITIES / RESPONS 138,031	2021 MANAGED BY FDOT 155 ONSIBLE AGENCY: MAN 1,666 NCY: MANAGED BY FDC 3,580,398 SIBLE AGENCY: MANAGE	COUNT 2022 AGED BY FDOT T D BY FDOT	ANGE/LAKE C/L - PROJECT LENGTH 2023 0 0 0	MINNEOLA (274-279.2 I: 5.137MI  0 0 0 0	) (4T08 LNS) 2025 0 0 0 0	TYPE OF WORK: LANES EX GREA THAN 2025 0 0 0	ADD LANES & REC IST/IMPROVED/AI TER 0 0 0	CONSTRUCT DDED: 4/ 4/ 4 ALL

PAGE 15

LAKE-SUMTER MPO

FUND CODE 	LESS THAN 2021							ADDED: 4/ 4/ 4
PHASE: PD&E/R		2021	2022	2023	2024	2025	GREATER THAN 2025	ALL YEARS
PKYI	ESPONSIBLE AGENCY: 11,764	MANAGED BY FDOT 2,962	0	0	0	0	0	14,72
PHASE: PRELIMINARY PKYI	ENGINEERING / RES 16,445,116	PONSIBLE AGENCY: MAN 3,000,259	AGED BY FDOT 0	0	0	0	0	19,445,37
PHASE: RIGHT OF WA PKYI	AY / RESPONSIBLE AG 118,831	GENCY: MANAGED BY FDO 4,535,669	T 5,806,582	1,031,515	0	0	0	11,492,59
PHASE: RAILROAD & PKBD	UTILITIES / RESPON 0	SIBLE AGENCY: MANAGE 350,000	D BY FDOT 0	0	0	0	0	350,00
PHASE: CONSTRUCTIO PKBD PKYI	ON / RESPONSIBLE AG 0 14,178	GENCY: MANAGED BY FDO 0 0	T 268,068,576 0	0 0	2,610,000	0 0	0 0	270,678,57 14,17
PHASE: ENVIRONMENT PKYI DTAL 435786 1	CAL / RESPONSIBLE A 0 16,589,889	AGENCY: MANAGED BY FD 2,000 <b>7,890,890</b>	OT 1,200,000 <b>275,075,158</b>	0 1,031,515	0 2,610,000	0 <b>0</b>	0 <b>0</b>	1,202,00 <b>303,197,45</b>
EM NUMBER:435786 2 STRICT:05 ADWAY ID:11470000		PROJECT DESCRIPTION	COUNTY:LAK			TYPE OF	WORK:ADD LANES & R NES EXIST/IMPROVED/	
FUND CODE	LESS THAN 2021	2021	2022	2023	2024	2025	GREATER THAN 2025	ALL YEARS
PHASE: PRELIMINARY PKYI PKYI PTAL 435786 2	ENGINEERING / RES 0 0	SPONSIBLE AGENCY: MAN 1,500 <b>1,500</b>	AGED BY FDOT 0 0	0 0	0 0	0 0	0 0	1,50 <b>1,5</b> 0
TEM NUMBER:435786 3 ISTRICT:05 DADWAY ID:11470000		PROJECT DESCRIPTION	COUNTY:LAK			TYPE OF	'WORK:ADD LANES & R NES EXIST/IMPROVED/	
FUND CODE	LESS THAN 2021	2021	2022	2023	2024	2025	GREATER THAN 2025	ALL YEARS
	FNGINFERING / RES	SPONSIBLE AGENCY: MAN	AGED BY FDOT 0	0	0 0	0	0 0	1,50 <b>1,50</b>
PHASE: PRELIMINARY PKYI OTAL 435786 3 OTAL PROJECT:	0 16,589,889	1,500 <b>1,500</b> 7,893,890	0 275,075,158	1,031,515	2,610,000	0	Ō	303,200,45

	FUND CODE	LESS THAN 2021	2021	2022	2023	2024	2025		GREATER THAN 2025	ALL YEARS
	PRELIMINARY PKYI	ENGINEERING / RESP 891	ONSIBLE AGENCY: MAN 1,443	AGED BY FDOT 0		0	0	0	1,225,204	1,227,538
PHASE: R	IGHT OF WAY PKYI	/ RESPONSIBLE AGE 0	NCY: MANAGED BY FDO 0	т 0		0	0	0	520,910	520,910

PAGE <b>16</b> LAKE-SUMTER MPO			FLOR:	IDA DEPARTMENT OF OFFICE OF WORK MPO ROLLFORWAN =========== <b>TURNPIKE</b> ===========	PROGRAM RD REPORT ====				TE RUN: 07/01/2020 TIME RUN: 11.18.04 MBRMPOTP
PHASE: CONSTRUCTIO	ON / RESPONSIBLE AGE 0	ENCY: MANAGED BY FDO 0	Т	0	0	0	0	15,076,100	15,076,100
	TAL / RESPONSIBLE AG		OT						
PKYI TOTAL 435788 2 TOTAL PROJECT:	0 891 891	0 1,443 1,443		0 0 0	0 0 0	0 0 0	0 0 0	25,000 16,847,214 16,847,214	25,000 <b>16,849,548</b> <b>16,849,548</b>
ITEM NUMBER:437167 2 DISTRICT:05 ROADWAY ID:11470000	I	PROJECT DESCRIPTION		TLEMENT IMPROVEMEN INTY:LAKE PROJECT LENGTH		MP284.417 TO 284.5	TYPE OF	WORK:RIGID PAVEMEN NES EXIST/IMPROVED/	
FUND CODE	LESS THAN 2021	2021	2022	2023	2024	2025		GREATER THAN 2025	ALL YEARS
PHASE: P D & E / I PKYI	RESPONSIBLE AGENCY: 234,019	MANAGED BY FDOT 0		0	0	0	0	0	234,019
PHASE: PRELIMINAR PKYI PKYR	Y ENGINEERING / RESP 31,810 157,550	PONSIBLE AGENCY: MAN 0 0	AGED BY FDOT	0 0	0 0	0 0	0 0	0 0	31,810 157,550
PHASE: CONSTRUCTIO PKYI PKYR TOTAL 437167 2 TOTAL PROJECT:	ON / RESPONSIBLE AGE 111,852 976,844 1,512,075 1,512,075	ENCY: MANAGED BY FDC 0 2,536 2,536 2,536 2,536	Т	0 0 0 0	0 0 0 0	0 0 0	0 0 0	0 0 0 0	111,852 979,380 <b>1,514,611</b> <b>1,514,611</b>
ITEM NUMBER:437988 1 DISTRICT:05 ROADWAY ID:11470000 FUND	LESS THAN	PROJECT DESCRIPTION		PK IN LAKE CNTY, 2 JNTY:LAKE PROJECT LENGTH		288), 288.455-297.	TYPE OF	WORK:RESURFACING NES EXIST/IMPROVED/ GREATER THAN	*SIS* ADDED: 4/ 4/ 0 ALL
CODE	2021	2021	2022	2023	2024	2025		2025	YEARS
PHASE: PRELIMINAR PKYI PKYR	Y ENGINEERING / RESP 156,118 1,537,062	PONSIBLE AGENCY: MAN 0 4,104	AGED BY FDOT	0 0	0	0	0	0	
					0	0	0	0	156,118 1,541,166
DS PKYI PKYR TOTAL 437988 1	ON / RESPONSIBLE AGE 1,079 303,270 9,108,748 <b>11,106,277</b>	ENCY: MANAGED BY FDC 0 7,710 <b>11,814</b>	Т	0 0 0 <b>0</b>	0 0 0 <b>0</b> <b>0</b>	0 0 0 <b>0</b>	0 0 0 0 0	0 0 0 0 0	
PKYI PKYR	1,079 303,270 9,108,748 <b>11,106,277</b>	0 0 7,710	SAFETY IMPR	0 0 0	0 0 0 0 1 1 1 1 1 1 1 2 8 7.761 - 29	0 0 0 <b>0</b>	0 0 0 0 TYPE OF	0 0 0	1,541,166 1,079 303,270 9,116,458 <b>11,118,091</b> *SIS*
PKYI PKYR TOTAL 437988 1 ITEM NUMBER:437988 3 DISTRICT:05	1,079 303,270 9,108,748 <b>11,106,277</b>	0 0 7,710 <b>11,814</b>	SAFETY IMPR	0 0 0 DVEMENTS LAKE COUN JNTY:LAKE	0 0 0 0 1 1 1 1 1 1 1 2 8 7.761 - 29	0 0 0 <b>0</b>	0 0 0 0 TYPE OF	0 0 0 0 WORK:GUARDRAIL	1,541,166 1,079 303,270 9,116,458 <b>11,118,091</b> *SIS*
PKYI PKYR TOTAL 437988 1 ITEM NUMBER:437988 3 DISTRICT:05 ROADWAY ID:11470000 FUND CODE	1,079 303,270 9,108,748 <b>11,106,277</b> LESS THAN	0 0 7,710 <b>11,814</b> PROJECT DESCRIPTION	SAFETY IMPRO	0 0 0 DVEMENTS LAKE COUN JNTY:LAKE PROJECT LENGTH	0 0 0 NTY MP 287.761 - 29 1: 10.109MI	0 0 0 0 7.87	0 0 0 0 TYPE OF	0 0 0 WORK:GUARDRAIL NES EXIST/IMPROVED/ GREATER THAN	1,541,166 1,079 303,270 9,116,458 11,118,091 *SIS* ADDED: 3/ 0/ 0 ALL
PKYI PKYR TOTAL 437988 1 ITEM NUMBER:437988 3 DISTRICT:05 ROADWAY ID:11470000 FUND CODE PHASE: P D & E / I PKYI	1,079 303,270 9,108,748 <b>11,106,277</b> ILESS THAN 2021 	0 0 7,710 11,814 PROJECT DESCRIPTION 2021 MANAGED BY FDOT 0	SAFETY IMPRI COL 2022	0 0 0 DVEMENTS LAKE COUN JNTY:LAKE PROJECT LENGTH 2023 0	0 0 0 0 1 10.109MI 2024	0 0 0 0 7.87 2025	0 0 0 TYPE OF LA	0 0 0 WORK:GUARDRAIL NES EXIST/IMPROVED/ GREATER THAN 2025	1,541,166 1,079 303,270 9,116,458 11,118,091 *SIS* ADDED: 3/ 0/ 0 ALL YEARS

PAGE <b>17</b> LAKE-SUMTER MPO			OFFICE	MENT OF TRANSPORT. OF WORK PROGRAM LLFORWARD REPORT	ATION		Dž	ATE RUN: 07/01/2020 TIME RUN: 11.18.04 MBRMPOTP
			==== TURN	====== PIKE ========				
PKYR TOTAL 437988 3 TOTAL PROJECT:	2,379,660 2,895,815 14,002,092	981 12,795	0 0 0	0 0 0	0 0 0	0 0 0	0 0 0	2,379,660 <b>2,896,796</b> <b>14,014,887</b>
ITEM NUMBER:440294 2 DISTRICT:05 ROADWAY ID:11470000	PRO	DJECT DESCRIPTION:SF	AFETY IMPROVEMENTS T COUNTY:LAKE PROJEC	URNPIKE MAINLINE T LENGTH: 8.700M		TYPE O	F WORK:GUARDRAIL ANES EXIST/IMPROVED,	*SIS* /ADDED: 4/ 0/ 0
FUND CODE	LESS THAN 2021	2021	2022	2023	2024	2025	GREATER THAN 2025	ALL YEARS
PHASE: P D & E / RE PKYI PKYR	SPONSIBLE AGENCY: MA 5,330 248,275	NAGED BY FDOT 0 1,304	0 0	0 0	0 0	0 0	0 0	5,330 249,579
PHASE: PRELIMINARY PKYI PKYR	ENGINEERING / RESPON 47,733 882	SIBLE AGENCY: MANAG 0 618	ED BY FDOT 0 0	0 0	0 0	0 0	0 0	47,733 1,500
PHASE: CONSTRUCTION PKYI TOTAL 440294 2 TOTAL PROJECT:	N / RESPONSIBLE AGENC 4,356 306,576 306,576	Y: MANAGED BY FDOT 0 1,922 1,922	0 0 0	0 0 0	0 0 0	0 0 0	0 0 0	4,356 <b>308,498</b> <b>308,498</b>
ITEM NUMBER:445440 1 DISTRICT:05 ROADWAY ID:11470000	PRO	DJECT DESCRIPTION:TE	PK MAINLINE (SR91) S COUNTY:LAKE PROJEC	PPEED ENFORCEMENT T LENGTH: .017M			F WORK:SAFETY PROJEC ANES EXIST/IMPROVED,	
FUND CODE	LESS THAN 2021	2021	2022	2023	2024	2025	GREATER THAN 2025	ALL YEARS
PHASE: PRELIMINARY PKYI PKYR	ENGINEERING / RESPON 669 51	SIBLE AGENCY: MANAG 0 1,449	ED BY FDOT 0 0	0 0	0 0	0 0	0 0	669 1,500
PHASE: CONSTRUCTION PKYI PKYR TOTAL 445440 1 TOTAL PROJECT:	I / RESPONSIBLE AGENC 330 57,334 58,384 58,384 58,384	Y: MANAGED BY FDOT 0 10,950 12,399 12,399	0 0 0 0	0 0 <b>0</b> <b>0</b>	0 0 0 0	0 0 <b>0</b> 0	0 0 <b>0</b> <b>0</b>	330 68,284 <b>70,783</b> <b>70,783</b>

ITEM NUMBER:43 DISTRICT:05 ROADWAY ID:184		PROJECI	DESCRIPTION:WIDEN TP	K- LAKE/SUMTER ( COUNTY:SUMTER PROJECT I		(MP297.9-306.3)(4TO8	TYPE OF N	WORK:ADD LANES & RI ES EXIST/IMPROVED/	
FU. CO.		2021	2022	202	23 2024	4 2025		GREATER THAN 2025	ALL YEARS
PHASE: P D PK		AGENCY: MANAGE 370	D BY FDOT 1,130	0	0	0	0	0	1,500
PHASE: PREI PK	LIMINARY ENGINEERI YI	NG / RESPONSIBL 15,555	E AGENCY: MANAGED BY F 1,690	DOT 0	0	0	0	16,289,605	16,306,850
PHASE: RIG PK	HT OF WAY / RESPON YI	SIBLE AGENCY: M 0	ANAGED BY FDOT 0	0	0	0	0	4,986,148	4,986,148
PHASE: RAII PK	LROAD & UTILITIES YI	/ RESPONSIBLE A 0	GENCY: MANAGED BY FDOT 0	0	0	0	0	4,800,000	4,800,000
PHASE: CON PK		SIBLE AGENCY: M 0	ANAGED BY FDOT 0	0	0	0	0	271,270,967	271,270,967
PHASE: ENV: PK	ΥI	0	MANAGED BY FDOT 0	0	0	0	0	170,000	170,000
TOTAL 435788 1 TOTAL PROJECT:		15,925 15,925	2,820 2,820	0 0	0 0	0 0	0 0	297,516,720 297,516,720	297,535,465 297,535,465

ITEM NUMBER:435789 1 DISTRICT:05 ROADWAY ID:18470000		PROJECT DESCRIPTIO	N:WIDEN TPK(SR91) US COUNTY:SUN PRO					WORK:ADD LANES & RE ES EXIST/IMPROVED/2	
FUND CODE	LESS THAN 2021	2021	2022	2023	2024	2025		GREATER THAN 2025	ALL YEARS
PHASE: P D & E / PKYI	RESPONSIBLE AGENCY 188		0	0	0		0	0	1,500
PHASE: PRELIMINAR PKYI	Y ENGINEERING / RE 6,726	SPONSIBLE AGENCY: MA 330		0	0		0	3,352,057	3,359,113
PHASE: RIGHT OF W PKYI	IAY / RESPONSIBLE A C	GENCY: MANAGED BY FI 0 0	0 TO	0	0		0	1,693,950	1,693,950
PHASE: RAILROAD & PKYI	UTILITIES / RESPO	NSIBLE AGENCY: MANAC 0 0	GED BY FDOT 0	0	0		0	2,250,000	2,250,000
PHASE: CONSTRUCTI PKYI	CON / RESPONSIBLE A	GENCY: MANAGED BY FI	0 TO	0	0		0	55,196,263	55,196,263
PHASE: ENVIRONMEN	TAL / RESPONSIBLE	AGENCY: MANAGED BY F	DOT						
PKYI TOTAL 435789 1	6,914	1,642	0	0	U		0	1,050,000 <b>63,542,270</b>	1,050,000 <b>63,550,826</b>
TOTAL PROJECT:	6,914			0	0		0	63,542,270	63,550,826

ITEM NUMBER:439173 1 DISTRICT:05 ROADWAY ID:18470000	PI	ROJECT DESCRIPTION:U	COUNTY:SUMI	HANGE MODIFICATIONS FER ECT LENGTH: .600M				WORK:INTERCHANGE IN ES EXIST/IMPROVED/2	
FUND CODE	LESS THAN 2021	2021	2022	2023	2024	2025		GREATER THAN 2025	ALL YEARS
PHASE: PRELIMINARY	ENGINEERING / RESPO	NSIBLE AGENCY: MANAG	GED BY FDOT						
PKYI	232	1,267	0	0	0		0	0	1,499
TOTAL 439173 1	232	1,267	0	0	0		0	0	1,499
TOTAL PROJECT:	232	1,267	0	0	0		0	0	1,499
TOTAL DIST: 05	84,835,535	137,616,606	275,075,158	1,031,515	2,610,000		0	377,906,204	879,075,018
TOTAL TURNPIKE	84,835,535	137,616,606	275,075,158	1,031,515	2,610,000		0	377,906,204	879,075,018

PAGE 20
---------

ITEM NUMBER:243339 DISTRICT:05 ROADWAY ID:	1	PROJECT DESCRIPTI	ON:LEESBURG/OCALA MAI COUNTY:LAP PRO				WORK:FIXED CAPITAL	
FUND CODE	LESS THAN 2021	2021	2022	2023	2024	2025	GREATER THAN 2025	ALL YEARS
PHASE: PRELIMI	NARY ENGINEERING / R	ESPONSIBLE AGENCY: 1						
DIH		0 1,00	0 0	0	0	0	0	1,000
FCO	314,60		0 0	0	0	0	0	314,601
TOTAL 243339 1	314,60		0 0	0	0	0	0	315,601
TOTAL PROJECT:	314,60	01 1,00	0 0	0	0	0	0	315,601
TOTAL DIST: 05	314,60	01 1,00	0 0	0	0	0	0	315,601
TOTAL F.C.O.	314,60			0	0	0	0	315,601

LAKE-SUMTER MPO

CADWAY ID:		FRODECT DESCRIPTION	LAKE-COUNTY CAPITAL COUNTY:LAKE PROJ		DECITON 2201		WORK:CAPITAL FOR F NES EXIST/IMPROVED/	
FUND CODE	LESS THAN 2021	2021	2022	2023	2024	2025	GREATER THAN 2025	ALL YEARS
PHASE: CAPITAL / F FTA LF COTAL 414331 1	RESPONSIBLE AGENCY: 5,287,438 1,310,018 6,597,456	MANAGED BY LAKE COU 1,097,080 274,271 <b>1,371,351</b>	NTY PUBLIC TRANSPORT 0 0 0 <b>0</b>	0 0 0	0 0 <b>0</b>	0 0 <b>0</b>	0 0 0	6,384,51 1,584,28 <b>7,968,80</b>
TEM NUMBER:414331 2 ISTRICT:05 DADWAY ID:		PROJECT DESCRIPTION	COUNTY:LAKE				WORK:CAPITAL FOR F NES EXIST/IMPROVED/	
FUND CODE	LESS THAN 2021	2021	2022	2023	2024	2025	GREATER THAN 2025	ALL YEARS
PHASE: CAPITAL / H FTA LF DTAL 414331 2 DTAL PROJECT:	RESPONSIBLE AGENCY: 0 0 0 6,597,456	MANAGED BY LAKE COU 8,467,216 2,116,804 10,584,020 11,955,371	TY PUBLIC TRANSPORT 3,717,183 929,296 4,646,479 4,646,479	3,828,698 957,175 <b>4,785,873</b> <b>4,785,873</b>	3,943,560 985,890 <b>4,929,450</b> <b>4,929,450</b>	4,061,867 1,015,467 5,077,334 5,077,334	0 0 0 0	24,018,52 6,004,63 <b>30,023,15</b> <b>37,991,96</b>
TEM NUMBER:438867 1 ISTRICT:05 DADWAY ID:		PROJECT DESCRIPTION	COUNTY:LAKE				'WORK:CAPITAL FOR F NES EXIST/IMPROVED/	
FUND CODE	LESS THAN 2021	2021	2022	2023	2024	2025	GREATER THAN 2025	ALL YEARS
PHASE: CAPITAL / F FTA LF DTAL 438867 1 DTAL PROJECT:	RESPONSIBLE AGENCY 0 106,443 106,443 106,443	MANAGED BY LAKE COU 1,379,137 428,439 1,807,576 1,807,576	NTY PUBLIC TRANSPORT 0 0 0 0 0 0	0 0 0 0	0 0 0 0	0 0 0 0	0 0 0 0	1,379,13 534,88 1,914,01 1,914,01
		PROJECT DESCRIPTION:	COUNTY:LAKE		TING FUNDS		WORK:OPERATING FOR NES EXIST/IMPROVED/	
FEM NUMBER:444285 1 ISTRICT:05 DADWAY ID:								
ISTRICT:05	LESS THAN 2021	2021	2022	2023	2024	2025	GREATER THAN 2025	ALL YEARS

### PAGE 22

### LAKE-SUMTER MPO

### 

### DATE RUN: 07/01/2020 TIME RUN: 11.18.04 MBRMPOTP

ITEM NUMBER:438337 I DISTRICT:05 ROADWAY ID:	1	PROJECT DESCRIPTION:N	COUNTY:SUM			TYPE OF	F WORK:EMERGENCY OPE ANES EXIST/IMPROVED/	
FUND CODE	LESS THAN 2021	2021	2022	2023	2024	2025	GREATER THAN 2025	ALL YEARS
PHASE: MISCELLAN	VEOUS / RESPONSIBLE A	AGENCY: MANAGED BY FDO	т					
DER	0	6,720	0	0	0	0	0	6,720
TOTAL 438337 1	0	6,720	0	0	0	0	0	6,720
TOTAL PROJECT:	0	6,720	0	0	0	0	0	6,720
TOTAL DIST: 05	0	6,720	0	0	0	0	0	6,720
TOTAL MISCELLANEOUS	0	6,720	0	0	0	0	0	6,720
GRAND TOTAL	591,072,595	179,840,570	312,884,888	6,148,388	7,539,450	5,077,334	377,906,204	1,480,469,429

### LAKE~SUMTER METROPOLITAN PLANNING ORGANIZATION RESOLUTION 2020 - 10

### RESOLUTION OF THE LAKE~SUMTER METROPOLITAN PLANNING ORGANIZATION UPDATING AND APPROVING THE PUBLIC ENGAGEMENT DOCUMENTATION, PUBLIC INVOLVEMENT PLAN, LIMITED ENGLISH PROFICIENCY PLAN, AND TITLE VI NONDISCRIMINATION PLAN, AND THE DISADVANTAGED BUSINESS ENTERPRISE PLAN

**WHEREAS,** the Lake-Sumter Metropolitan Planning Organization (MPO) has been designated by the Governor of the State of Florida as the body responsible for the urban transportation planning process for the Lake-Sumter Urbanized Areas; and

WHEREAS, Florida Statutes § 339.175; 23 USC. § 134; and 49 USC. § 5303 require urbanized areas, as a condition of the receipt of federal capital or operating assistance, have a continuing, cooperative, and comprehensive transportation planning process that results in plans and programs consistent with the comprehensively planned development of the urbanized area; and

WHEREAS, as part of the transportation planning work program, the public engagement documentation identifies certain planning strategies and the planning activities to be undertaken by the Lake-Sumter Metropolitan Planning Organization; and

**WHEREAS,** engaging the public in the decision-making process is important to the success of all of Lake~Sumter MPO's transportation planning programs and activities; and

**WHEREAS,** the purpose of public engagement documentation is to provide goals and guidelines to ensure that public participation and access to information regarding transportation decision making is facilitated and tracked for the general public and traditionally underserved populations; and

WHEREAS, the Public Involvement Plan has been amended to include clear objectives, specific strategies, and tools to measures progress and to include updates to the Limited English Proficiency Plan and the Title VI Nondiscrimination Plan and the Disadvantaged Business Enterprise Plan to comply with new federal and state guidelines.

**NOW, THEREFORE BE IT RESOLVED** that the Lake-Sumter Metropolitan Planning Organization that the attached Public Engagement Documentation including the Public Involvement Plan, Limited English Proficiency Plan, and Title VI Nondiscrimination Plan and the Disadvantaged Business Enterprise Plan for the Lake-Sumter MPO Planning Area is adopted and approved.

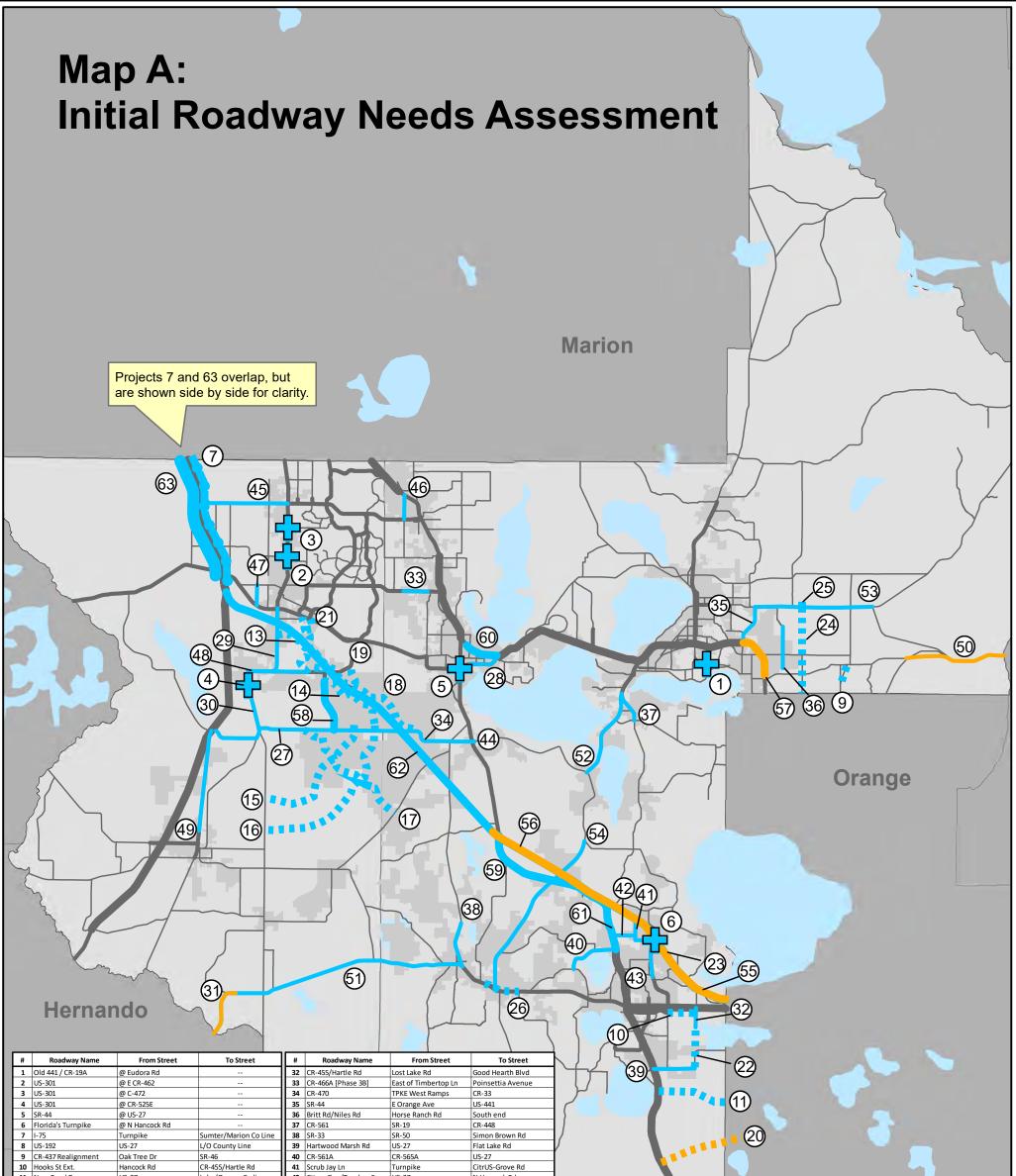
PASSED AND ADOPTED this	day of	, 2020.
-------------------------	--------	---------

Lake~Sumter Metropolitan Planning Organization

Leslie Campione, Chair

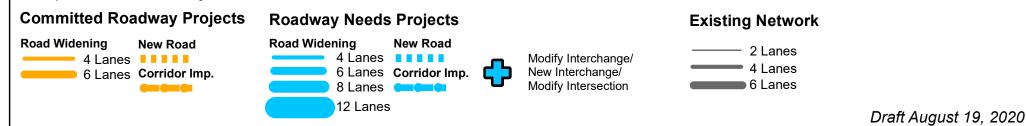
Approved as to form and legality:

Melanie Marsh, MPO Attorney



1	1 New Road D	US-27	Lake/Orange Co line	42	Citrus Grv./Turnkey Farm	US-27	N Hancock Rd		
1	2 New Road E	Sawgrass Bay Blvd	Flemmings Rd	43	N Hancock Rd	Old Hwy 50 W	Turnkey Farm Rd		N
1	B Marsh Bend Trail (NR)	US-301	Warm Springs Ave	44	CR-48	East of US-27 Bridge	CR-33		
1	4 Corbin Trail (NR)	Warm Springs Ave	E C-470	45	E Co Rd 466	I-75	US-301		
1	5 Road B (NR)	SR-471	E C-470	46	Rolling Acres Rd	US-441	Co Rd 466		
1	6 Road C (NR)	SR-471	E C-470	47	CR-219	SR-44	CR-44A		, , , , , , , , , , , , , , , , , , ,
1	7 Road A (NR)	E C-470	CR-48	48	CR-468/US-301	CR-507	Commercial St		
1	B Meggison Rd (NR)	SR-44	E C-470	49	CR-475	CR-470	Old Airport Rd		
1	9 Morse Blvd Ext. (NR)	CR-468	Meggison Rd	50	SR-46	SR-429	Lake/Seminole Co Line		0 1.252.5 5 Miles
2	Lake/Orange Co Connect.	US-27	SR-429	51	SR-50	H/S Co Line	CR-33		
2	1 Buena Vista Blvd Ext.	SR-44	CR-470	52	SR-19	CR-561	CR-48		
2	2 CR-455/Hartle Rd	Lost Lake	Hartwood Marsh	53	SR-44	SR-44 & Orange Avenue	CR-46A	(8)	
2	B Fosgate Rdwy & Bridge	Citrus-Grove Rd.	Blackstill Lake Rd	54	SR-19	SR-50	CR-455	<b>Y</b>	
2	4 Round Lake Road Ext. (A)	Orange/Lake Co Line	SR 44	55	Florida's Turnpike	O/L Co Line	Minneola (274-279.14)		
2	5 Round Lake Road Ext. (B)	SR 44	Magnolia Ave	56	Florida's Turnpike	Minneola INTCHG	US27 (MP279-289.3)		
2	6 SR 50/SR33	CR 565 (Villa City)	CR 565A (Montevista)	57	US-441 (SR-500)	SR-44	N of SR-46		Osceola
2	7 CR-470	SR-471 (CR-527)	Turnpike	58	Marsh Bend Trail	Corbin Trail	C470		USCEUIA
2	8 SR-44	Orange Avenue	US-441	59	US-27	Florida TPKE Ramps - N	End of SR-19/Urb Bndry.		
2	9 US-301	SR-44	CR-525E [Seg 3,4,5]	60	US-441 (SR-500)	Perkins Street	SR-44		
3	0 US-301	CR-525E	CR-470 [Seg 1,2]	61	US-27	Florida's TPKE	CR-561A		
3	1 SR-50	H/S County Line (US301)	E of CR-478A	62	Florida's Turnpike	Lake/CitrUS-Co line	I-75		
				63	1-75	SR-44	Sumter/Marion Co Line		
				-	•	•	•		

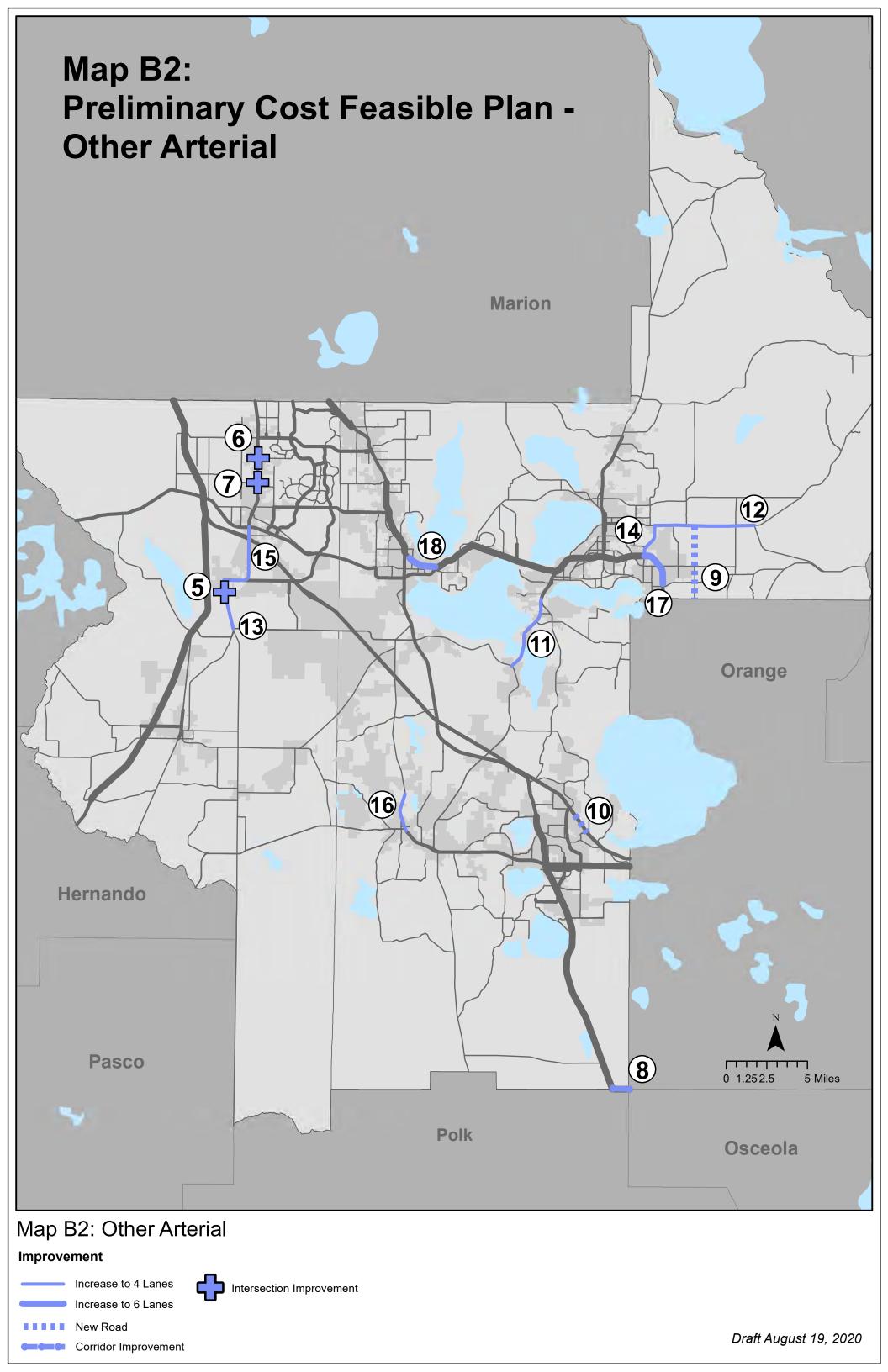
### Map A: Roadway Needs

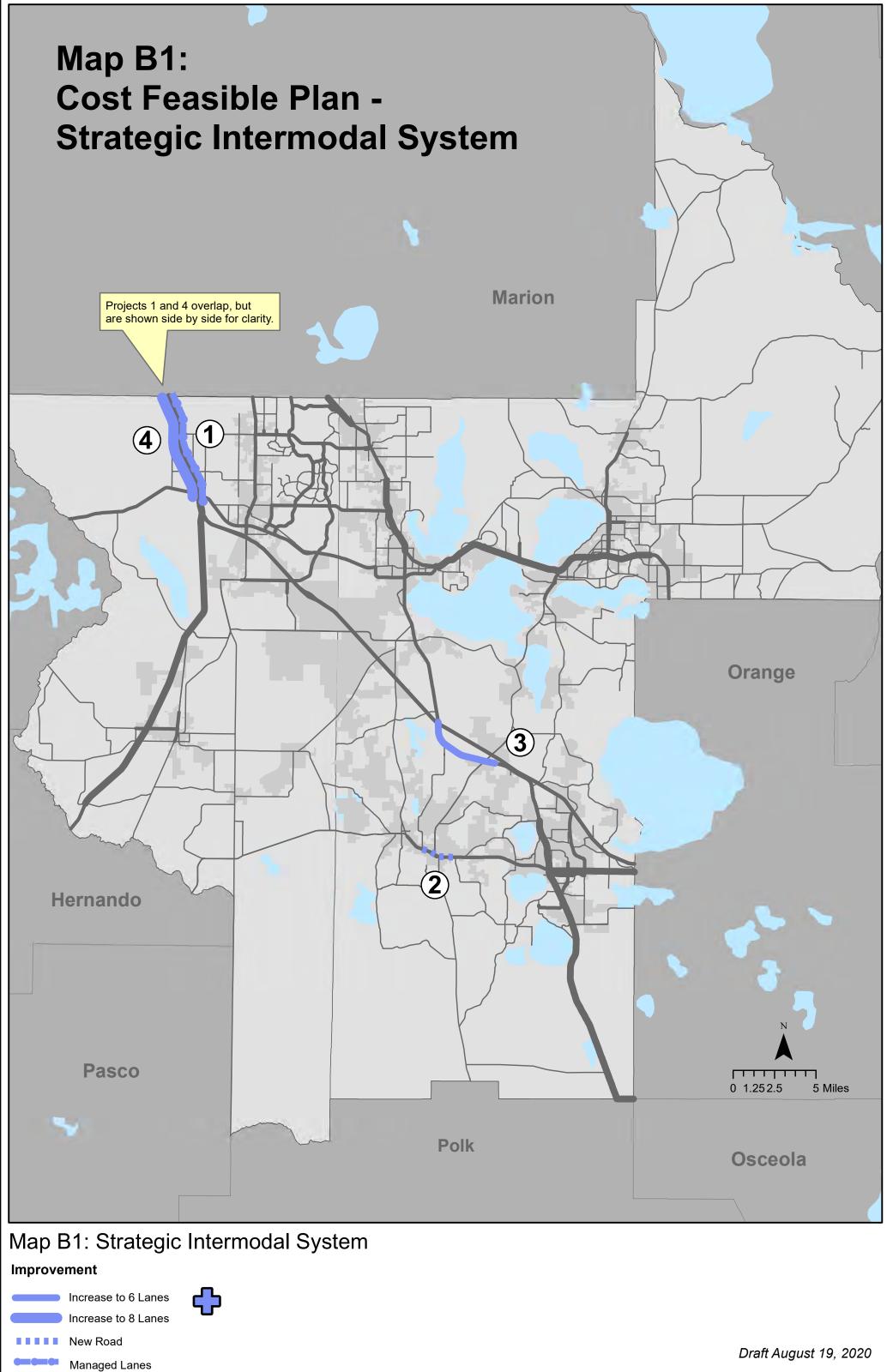


## Table A: Initial Roadway Needs Assessment

Lake-Sumter - Draft August 19, 2020

Map ID	Roadway Name	From Street	To Street	Mi.	County	System	Improvement
1	Old 441 / CR-19A	@ Eudora Rd		N/A	Lake	Non-State	Modify Intersection
2	US-301	@ E CR-462		N/A	Sumter	Other State	Modify Intersection
3	US-301	@ C-472			Sumter		Modify Intersection
4	US-301	@ CR-525E			Sumter		Modify Intersection
	SR-44	@ US-27		N/A	Lake		Modify Interchange
	Florida's Turnpike	@ N Hancock Rd			Lake		New Interchange
7	I-75	Turnpike	Sumter/Marion Co Line			SIS	Managed Lanes
8	US-192	US-27	L/O County Line		Lake		Corridor Imp.
	CR-437 Realignment	Oak Tree Dr	SR-46		Lake	Non-State	New 2 Lanes
	Hooks St Ext. New Road D	Hancock Rd US-27	CR-455/Hartle Rd		Lake	Non-State	New 2 Lanes
	New Road D	Sawgrass Bay Blvd	Lake/Orange Co line		Lake Lake	Non-State Non-State	New 2 Lanes New 2 Lanes
	Marsh Bend Trail (NR)	US-301	Flemmings Rd Warm Springs Ave			Non-State	New 2 Lanes
	Corbin Trail (NR)	Warm Springs Ave	E C-470			Non-State	New 2 Lanes
	Road B (NR)	SR-471	E C-470			Non-State	New 2 Lanes
	Road C (NR)	SR-471	E C-470			Non-State	New 2 Lanes
	Road A (NR)	E C-470	CR-48			Non-State	New 2 Lanes
	Meggison Rd (NR)	SR-44	E C-470			Non-State	New 2 Lanes
	Morse Blvd Ext. (NR)	CR-468	Meggison Rd			Non-State	New 2 Lanes
20	Lake/Orange Co Connect.	US-27	SR-429		Lake	Non-State	New 4 Lanes
	Buena Vista Blvd Ext.	SR-44	CR-470			Non-State	New 4 Lanes
22	CR-455/Hartle Rd	Lost Lake	Hartwood Marsh		Lake	Non-State	New 4 Lanes
23	Fosgate Rdwy & Bridge	Citrus-Grove Rd.	Blackstill Lake Rd	1.35	Lake	Other State	New 4 Lanes
24	Round Lake Road Ext. (A)	Orange/Lake Co Line	SR 44	4.50	Lake	Non-State	New 4 Lanes
25	Round Lake Road Ext. (B)	SR 44	Magnolia Ave	0.25	Lake	Non-State	New 4 Lanes
26	SR 50/SR33	CR 565 (Villa City)	CR 565A (Montevista)	2.10	Lake	SIS	New 4 Lanes
27	CR-470	SR-471 (CR-527)	Turnpike	9.02	Sumter	Non-State	Widen to 4 Lanes
28	SR-44	Orange Avenue	US-441	1.65	Lake	Other State	Widen to 4 Lanes
	US-301	SR-44	CR-525E [Seg 3,4,5]		Sumter		Widen to 4 Lanes
	US-301	CR-525E	CR-470 [Seg 1,2]		Lake		Widen to 4 Lanes
	SR-50	, , , ,	E of CR-478A			SIS	Widen to 4 Lanes
	CR-455/Hartle Rd	Lost Lake Rd	Good Hearth Blvd		Lake	Non-State	Widen to 4 Lanes
	CR-466A [Phase 3B]	East of Timbertop Ln	Poinsettia Avenue		Lake	Non-State	Widen to 4 Lanes
	CR-470	TPKE West Ramps	CR-33			Non-State	Widen to 4 Lanes
	SR-44	E Orange Ave	US-441		Lake		Widen to 4 Lanes
	Britt Rd/Niles Rd	Horse Ranch Rd	South end		Lake	Non-State	Widen to 4 Lanes
	CR-561 SR-33	SR-19 SR-50	CR-448 Simon Brown Rd		Lake Lake	Non-State Other State	Widen to 4 Lanes Widen to 4 Lanes
	Hartwood Marsh Rd	US-27	Flat Lake Rd		Lake	Non-State	Widen to 4 Lanes
	CR-561A	CR-565A	US-27			Non-State	Widen to 4 Lanes
	Scrub Jay Ln	Turnpike	CitrUS-Grove Rd		Lake	Non-State	Widen to 4 Lanes
	Citrus Grv./Turnkey Farm	US-27	N Hancock Rd		Lake	Non-State	Widen to 4 Lanes
	N Hancock Rd	Old Hwy 50 W	Turnkey Farm Rd		Lake	Non-State	Widen to 4 Lanes
	CR-48	East of US-27 Bridge	CR-33		Lake	Non-State	Widen to 4 Lanes
	E Co Rd 466	I-75	US-301			Non-State	Widen to 4 Lanes
	Rolling Acres Rd	US-441	Co Rd 466		Lake	Non-State	Widen to 4 Lanes
	CR-219	SR-44	CR-44A			Non-State	Widen to 4 Lanes
48	CR-468/US-301	CR-507	Commercial St	3.12	Sumter	Non-State	Widen to 4 Lanes
49	CR-475	CR-470	Old Airport Rd	5.27	Sumter	Non-State	Widen to 4 Lanes
50	SR-46	SR-429	Lake/Seminole Co Line	5.23	Lake	Other State	Widen to 4 Lanes
51	SR-50	H/S Co Line	CR-33	14.99	Sumter	SIS	Widen to 4 Lanes
	SR-19	CR-561	CR-48		Lake		Widen to 4 Lanes
53	SR-44	SR-44 & Orange Avenue	CR-46A	6.15	Lake		Widen to 4 Lanes
	SR-19	SR-50	CR-455	9.37	Lake	Other State	Widen to 4 Lanes
	Florida's Turnpike	O/L Co Line	Minneola (274-279.14)		Lake	SIS	Widen to 6 Lanes
	Florida's Turnpike	Minneola INTCHG	US27 (MP279-289.3)	10.29		SIS	Widen to 6 Lanes
	US-441 (SR-500)	SR-44	N of SR-46		Lake		Widen to 6 Lanes
	Marsh Bend Trail	Corbin Trail	C470		Sumter	Non-State	Widen to 6 Lanes
	US-27	Florida TPKE Ramps - N	End of SR-19/Urb Bndry.		Lake	SIS	Widen to 6 Lanes
	US-441 (SR-500)	Perkins Street	SR-44		Lake		Widen to 6 Lanes
	US-27	Florida's TPKE	CR-561A		Lake		Widen to 6 Lanes
	Florida's Turnpike	Lake/CitrUS-Co line	I-75 Sumtor /Marian Callina	34.33			Widen to 6 Lanes
63	I-75	SR-44	Sumter/Marion Co Line	0.37	Sumter	SIS	Widen to 8 Lanes





## Table B: Preliminary Cost Feasible Plan

Lake-Sumter - Draft August 19, 2020

Subta	Subtable B1: Strategic Intermodal System										
Map ID	Roadway Name	From Street	To Street	Mi.	County	System	Improvement				
1	I-75	Turnpike	Sumter/Marion Co Line	6.95	Sumter	SIS	Managed Lanes				
2	SR 50/SR33	CR 565 (Villa City)	CR 565A (Montevista)	2.10	Lake	SIS	New 4 Lanes				
3	US-27	Florida TPKE Ramps - N	End of SR-19/Urb Bndry.	4.71	Lake	SIS	Widen to 6 Lanes				
4	I-75	SR-44	Sumter/Marion Co Line	6.37	Sumter	SIS	Widen to 8 Lanes				

Subta	Subtable B2: Other Arterial										
Map ID	Roadway Name	From Street	To Street	Mi.	County	System	Improvement				
5	US-301	@ CR-525E		N/A	Sumter	Other State	Modify Intersection				
6	US-301	@ C-472		N/A	Sumter	Other State	Modify Intersection				
7	US-301	@ E CR-462		N/A	Sumter	Other State	Modify Intersection				
8	US-192	US-27	L/O County Line	1.04	Lake	Other State	Corridor Imp.				
9	Round Lake Road Ext. (A)	Orange/Lake Co Line	SR 44	4.50	Lake	Non-State	New 4 Lanes				
10	Fosgate Rdwy & Bridge	Citrus-Grove Rd.	Blackstill Lake Rd	1.35	Lake	Other State	New 4 Lanes				
11	SR-19	CR-561	CR-48	4.76	Lake	Other State	Widen to 4 Lanes				
12	SR-44	SR-44 & Orange Avenue	CR-46A	6.15	Lake	Other State	Widen to 4 Lanes				
13	US-301	CR-525E	CR-470 [Seg 1,2]	2.32	Lake	Other State	Widen to 4 Lanes				
14	SR-44	E Orange Ave	US-441	2.10	Lake	Other State	Widen to 4 Lanes				
15	US-301	SR-44	CR-525E [Seg 3,4,5]	5.43	Sumter	Other State	Widen to 4 Lanes				
16	SR-33	SR-50	Simon Brown Rd	2.37	Lake	Other State	Widen to 4 Lanes				
17	US-441 (SR-500)	SR-44	N of SR-46	2.39	Lake	Other State	Widen to 6 Lanes				
18	US-441 (SR-500)	Perkins Street	SR-44	1.71	Lake	Other State	Widen to 6 Lanes				

### Revenue Estimating Conference Transportation Revenues Executive Summary August 7, 2020

The Revenue Estimating Conference met on August 7, 2020, to consider the forecast of revenues flowing into the State Transportation Trust Fund (STTF). Including the estimates for FY 2020-21, overall revenues to the STTF during the work program period ending in FY 2025-26 were decreased by -\$1,485.8 million or about -5.7 percent.

For revenues from fuel taxes, the overall forecast was shaped by recent changes in all of the following: decreased consumption of motor fuel and other fuels (diesel, aviation and off-highway fuel) related to the effects of the Coronavirus outbreak and the associated lower economic expectations going forward; the projected fuel tax rates; technological advancements in fuel efficiency and the implementation of the Corporate Average Fuel Economy (CAFE) Standards; and aviation fuel refund activity. The projection for revenues from all types of fuel was decreased by - \$1,114.2 million or -6.8 percent over the entire work program. Within the total for fuel-related taxes, Highway Fuel Sales Tax saw the largest dollar decrease in the new forecast. These revenues were decreased by -\$699.1 million or -6.8 percent. Revenues from the SCETS fuel tax, Fuel Use Tax, Off-Highway Sales Tax, Aviation Fuel Tax, and Natural Gas Fuel Tax were also decreased relative to the previous forecast. A fallout of some of the other forecast changes, the Local Option Distribution over the work program was reduced by -\$15.3 million or -5.2 percent over the prior forecast.

Finally, the forecast for the Rental Car Surcharge was decreased by -\$121.7 million, or -13.9 percent. This reduction resulted primarily from the impact to tourism caused by the ongoing Coronavirus pandemic. Over the longer run, the increased use of alternatives to rental cars such as ride sharing services, destination-provided shuttles, and increased remote work options come more into play.

The forecasts for motor vehicle license and registration-related fees were previously adopted by the Highway Safety Licenses and Fees Conference held July 29, 2020. In this work program period, receipts to the STTF from motor vehicle related licenses and fees were decreased by -\$234.6 million or -2.8 percent over the entire work program. Motor Vehicle Licenses are down by -\$125.8 million, Initial Registrations are down -\$71.6 million, Title Fees are down -\$42.4 million, and Motor Carrier Compliance Penalties are down by -\$4.2 million over the work program period. The related transfers to the General Revenue Fund during the 2020-21 fiscal year were decreased by -\$9.4 million or -21.3%.

# Revenue Estimating Conference Revenues to State Transportation Trust Fund Forecast August 7, 2020

## Table 1 Revenue Summary

	2018-19	2019-20	2020-21	2021-22	2022-23 2023-24 2024-25 2025-26	1023-24	2024-25	2075-26	2026-27	2024-200 2028-20	-	2079.20
Dessions Exercit									1	2021 20	_	00-0904
January 10. 2020												
Highway Fuel Sales Tax	1489.7	1554.1	1594.2	1636.9	1676.7	1730.3	1779.5	1823.0	1872.6	1922.0	1971.4	
SCETS Tax	846.9	882.0	905.1	931.1	951.8	979.4	1006.5	1032.7	1058.1		1112.2	
Off-Highway Fuel Sales Tax	17.3	14.1	12.8	13.3	14.3	15.3	16.2	17.2	18.1		19.7	
Aviation Fuel Tax	39.9	23.4	15.3	15.1	14.7	14.4	14.1	13.6	13.2	12.8	12.2	
Fuel Use Tax and Fees	9.7	10.2	10.4	10.5	10.6	10.8	10.9	11.0	1.11	11.2	11.3	
Natural Gas Fuel Tax	0.0	0.0	0.0	0.0	0.0	0.2	0.5	0.6	0.6	0.6	0.6	
MVL -Related Amount (From HSMV Conference)												
Motor Vehicle Licenses	659.8	796.6	825.1	833.7	844.7	855.3	865.2	873.7	882.3	890.9	899.6	
Initial Registration Fee	226.7	226.3	227.2	228.D	228.9	229.6	230.4	232.4	234.4	236.4		
Title Fees	311.4	312.1	312.7	313.8	314.9	316.0	317.3	318.3	319.3	320.3		
Motor Vehicle Compliance Penalties	14.1	14.2	14.4	14.5	14.6	14.7	14.8	14.9	15.0	15.1	15.3	
Transfer to General Revenue		-73.1	-44.1									
Subtotal	1212.0	1276.1	1335.3	1390.0	1403.1	1415.6	1427.7	1439.3	1451.0	1462.7	1474.6	
Rental Car Surcharge Local Option Distribution	142.4	141.2	142.5	143.9	145.6 49.3	147.2 49.5	148.8 49.7	150.5	152.1 49.9	153.8 50.0	155.5	
Tokal	T # COC	00000	C 7.707	0.0014		1	0		f u tu			
1008	c.4085	3443.3	4004.3	4.189.8	4200.1	4362.7	4453.9	1.15c4	4626.7	4/15.1	4807.6	
New Forecast August 7, 2020 Hiehway Fuel Sales Tax	1489.7	1467.1	1398.4	1519.8	1587.9	1637.8	1676.7	1720.9	1767.2	1815 7	1859.0	19/19
SCETS Tax	846.9	638.5	795.0	861.9	900.5	930.5	952.8	977.6	997.8	1024.7	1050.7	1080.6
Off-Highway Fuel Sales Tax	17.3	14.1	12.4	13.9	14.7	14.9	15.2	15.6	16.2		17.0	17.2
Aviation Fuel Tax Fuel Use Tax and Fees	9.95	23.3	5.5 4.0	7.2	16.6	17.6	18.1	18.3	18.6		19.0	19.3
Natural Gas Fuel Tax	0.0	0.0	0.0	0.0	0.0	0.2	0.5	0.5	0.6	0.6	0.6	0.6
MVL-Related Amount (From HSMV Conference) Motor Vehicle Licenses	659.8	768.0	790.0	810.9	822.9	836.9	849.3	861.9	872.9	884.0	895.2	906.5
Initial Registration Fee	226.7	210.6	210.0	214.8	217.7	219.5	220.8	222.1	224.6	227.1	229.6	232.1
Trtle Fees Metor Vehicle Compilance Penaltiles	311.4	303.9	302.8	306.3	308.4	309.7	14.2	312.4	313.6	314.9	316.1	317.4
Transfer to General Revenue		-65.7	-34.7							1	1	
Subtotal	1212.0	1229.0	1281.3	1345.9	1363.0	1380.2	1395.3	1410.7	1425.5	1440.6	1455.6	1470.9
Rental Car Surcharge	142.4	128.3	92.5	112.4	131.0	138.4	140.4	142.1	144.0	145.6	147.4	149.1
Local Uption Uistribution	46.5	45.0	43.0	46.0	47.2	47.8	48.2	48.5	48.7	48.9	49.1	49.2
Total	3804.5	3751.2	3632.1	3916.0	4068.4	4175.1	4255.0	4342.1	4426.6	4519.7	4606.6	4704.9
Difference			-432.2	-273.8	-197.7	-187.6	-198.9	-195.6	-200.1	-195.4	-201.0	
Cumulative Difference			-432.2	-706.0	-903.7	-1091.3	-1290.2	-1485.8	-1685.9	-1881.3	-2082.3	

Table 2 Assumptions

	2010-10	2010 20	2020-21	50.1505	CC CCUC	1012-24	JCJALJE	30.3000	70.3000	00-2000	DC-BENC BC-FENC	02-0000
	CT-OTA7	N7-CTN7		77-7707	C7-7707	47-0707	C7-4707	07-077	_	07-1707	17-0707	00-0707
CPI, All Items, Local Government Fiscal Year January 10, 2020 % Change	254.37 1.86%	259.41 1.98%	263.34 1.52%	269.72 2.42%	276.51 2.52%	283.31 2.46%	290.1 <b>1</b> 2.40%	296.98 2.37%	303.93 2.34%	310.87 2.28%	317.89 2.26%	
August 7, 2020 % Change	254.37 1.85%	257.58 1.26%	260.43	266.28 2.25%	270.88 1.73%	275.54 1.72%	280.91 1.95%	287.14 2.22%	293.88 2.35%	300.76 2.34%	307.54 2.25%	314.26 2.19%
Sales Tax, All Fuel, Calendar Year January 10, 2020 August 7, 2020	14.10	14.30 14.30	14.60	14.80 14.70	15.20	15.60 15.20	15.90 15.50	16.30 15.80	16.70 16.20	17.10	17.50 16.90	17.30
Sales Tax, All Fuel, Fiscal Year Average January 10, 2020 August 7, 2020	13.83	14.17 14.17	14.40 14.37	14.67	14.93 14.80	15.33 15.07	15.70 15.30	16.03 15.60	16.43 15.93	16.83 16.30	17.23 16.63	17.03
SCETS Tax Rate, Motor Fuel, Fiscal Year Average January 10, 2020 August 7, 2020	7.67	7.83	7.97	8.13	8.27 8.17	8.47 8.33	8.67 8.47	8.87 8.63	9.07 8.77	9.27 8.97	9.50 9.17	9.40
SCETS Tax Rate, Special Fuel, Fiscal Year Average January 10, 2020 August 7, 2020	7.67	7.83	7.97	8.13	8.27 8.17	8.47	8.67 8.47	8.87 8.63	9.07 8.77	9.27 8.97	9.50	9.40
Florida Pump Price January 10, 2020 & Change	275.25 3.70%	263.24 -4.37%	236.96	244.10	260.89 6.88%	277.79 6.48%	291.84 5.06%	306.49 5.02%	319.97 4.40%	332.31 3.86%	344.61 3.70%	
August 7, 2020 % Change	275.27 3.70%	247.36	214.36	5 249.91 5 16.58%	269.32 7.77%	274.59 1.96%	281.33 2.45%	292.67 4.03%	307.19 4.96%	320.58 4.36%	330.33 3.04%	336.93 2.00%
Fleet Miles Per Gallon January 10, 2020 August 7, 2020	22.70	23.13	23.57	24.01	24.47 24.47	24.96 24.96	25.47 25.47	26.01 26.01	26.57	27.14 27.14	27.72 27.72	28.32
Real Price Per Mile January 10, 2020 & Change	4.79 -0.20%	4.41	3.84	1 3.79	3.88 2.30%	3.95	3.97 0.54%	3.99 0.45%	3.99 -0.15%	3.96 -0.62%	3.93 -0.73%	
August 7, 2020 % Change	4.79-0.20%	4.16 -13.14%	3.51	1 3.93 5 11.95%	4.08 3.84%	4.01	3.95 -1.46%	3.94 -0.27%	3.96 0.39%	3.95 -0.18%	3.90 -1.38%	3.81 -2.30%
Aviation Fuel Tax Per Gallon January 10, 2020 August 7, 2020	6.90	4.71	4.27	4.27	4.27 4.27	4.27	4.27	4.27	4.27	4.27	4.27	4.27
State and Local Natural Gas Fuel Tax Rate, Fiscal Year Average January 10, 2020 August 7, 2020	0.00	0.00	0.00	0.00	0.00	23.90	24.03 23.60	24.43 23.90	24.87 24.27	25.33 24.70	25.77 25.07	25.57

		Luei	ruer consumption	IIOII								
	2018-19	2019-20	2020-21	2021-22	2022-23	2023-24 2024-25	2024-25	2025-26	2026-27	2027-28	2028-29	2029-30
Motor Fuel (Millions of Gallons)												
January 10, 2020	9399.4	9629.6	9705.6	9770.0	9813.7	9844.9	9870.0	9881.2	9882.2	9880.0	9877.8	
% Change	1.54%	2.45%	0.79%	0.66%	0.45%	0.32%	0.26%	0.11%	0.01%	-0.02%	-0.02%	
	1 0000	7 2000	0110 E	1 2200	0257.0	0 17 10	OF AF C	000	1 0000		2 0000	0.0010
% Change	1.54%	-3.97%	-6.74%	7.82%	3.09%	1.29%	0.71%	0.52%	%68:0	0.26%	0.15%	0.12%
Diesel Fuei (Millions of Gallons) January 10, 2020	1819.3	1856.5	1879.7	1902.6	1924.5	1945.7	1966.3	1987.0	2007.0	2027.1	2047.4	
% Change	1.83%	2.04%	1.25%		1.15%	1.10%	1.06%	1.05%	1.01%	1.00%	1.00%	
August 7, 2020	1819.3	1844.6	1809.6	1867.7	1888.0	1908.1	1928.3	1948.6	1968.2	1987.9	2007.8	2027.9
% Change	1.83%	1.39%	-1.90%	3.21%	1.09%	1.06%	1.06%	1.05%	1.01%	1.00%	1.00%	1.00%
Total Highway Fuel (Millions of Gallons)												
January 10, 2020	11218.8	11486.1	11585.3	11672.7	11738.2	11790.6	11836.3	11868.1	11889.2	11907.1	11925.2	
% Change	1.59%	2.38%	0.86%	0.75%	0.56%	0.45%	0.39%	0.27%	0.18%	0.15%	0.15%	
August 7, 2020	11218.8	10871.4	10228.1	10944.8	11245.4	11386.0	11473.8	11544.1	11601.3	11646.2	11680.3	11711.7
% Change	1.59%	-3.10%	-5.92%	7.01%	2.75%	1.25%	0.77%	0.61%	0.50%	0.39%	0.29%	0.27%
Aviation Fuel (Millions of Gallons)												
January 10, 2020	817.7	1198.7	1284.4	1301.7	1319.0	1336.2	1353.5	1370.9	1388.6		1424.2	
% Change	5.11%	46.58%	7.15%	1.35%	1.33%	1.30%	1.30%	1.28%	1.29%	1.28%	1.27%	
August 7, 2020	817.7	1107.3	770.4	965.1	1222.4	1299.0	1327.3	1346.2	1364.3	1381.8	1398.0	1413.5
% Change	5.11%	35.41%	-30.42%	25.26%	26.66%	6.26%	2.18%	1.43%	1.34%	1.28%	1.17%	1.11%

Table 3

,

	i abie 4 Hiehwav Fuel Sales Tax Revenues (\$ Millions)	Fuel Sale	i abie 4 s Tax Rev	l \$) sanua	<b>Willions</b> )							
	2018-19	2019-20	2020-21	2021-22	2022-23	2023-24	2024-25 2025-26	2025-26	2026-27	2027-28 2028-29	-	2029-30
Gross Collections January 10, 2020	1559.4	1627.2			1752.9	1807.9	1858.3	1902.9	1953.8	2004.4	2055.1	
August 7, 2020	1559.4				1664.3	1715.5	1755.5	1800.9	1848.5	1898.3	1942.8	1994.9
Refunds January 10, 2020	29.5	32.7	33.4	34.2	35.1	36.2	37.2	38.1	39.1	40.1	41.1	
August 7, 2020	29.5	34.7	31.5	34.2	35.7	36.8	37.7	38.6	39.7	40.7	41.7	42.8
DOR Administration January 10, 2020	9.6	9.6	9.6	9.6	9.6	9.6	9.6	9.6	9.6	9.6	9.6	
August 7, 2020	9.6					9.7	9.7	9.7	9.7	9.7	9.7	9.7
Transfer to Invasive Plant Control Trust Fund January 10, 2020	6.3	6.3	6.3	6.3	6.3	6.3	6.3	6.3	6.3	6.3	6.3	
August 7, 2020	6.3	6.3		6.3		6.3	6.3	6.3	6.3	6.3	6.3	6.3
Transfer to State Game Trust Fund January 10, 2020	2.5	2.5			2.5	2.5	2.5	2.5	2.5	2.5	2.5	
August 7, 2020	2.5	2.5	2.5	2.5	2.5	2.5	2.5	2.5	2.5	2.5	2.5	2.5
0.65% Transfer to Agriculture Emergency Trust Fund January 10, 2020	8.4	8.6		9.1	6.9	9.6	9.8	10.0	10.3	10.5	10.8	
August 7, 2020	8.4	8.2	7.6		80.09	9.0	9.2	9.5	9.7	10.0	10.2	10.4
Transfer to Marine Resources Conservation Trust Fund January 10, 2020	13,4	13.4	13.4		13.4	13.4	13.4	13.4	13.4	13.4	13.4	
August 7, 2020	13.4	13.4		13.4	13.4	13.4	13.4	13.4	13.4	13.4	13.4	13.4
Net Transfer to STTF January 10, 2020	1489.7		1594.2			1730.3	1779.5	1823.0	1872.6			
August 7, 2020	1489.7	1467.1	1398.4	1519.8	1587.9	1637.8	1676.7	1720.9	1767.2	1815.7	1859.0	1909.8

/\$ Millio Table 4 Fuel Sales Tax Rev

Page 4

	(\$ Millions)
Table 5	Revenues
	SCETS Tax

	5			Internet Al annual ar uni araa	12							
	2018-19	2019-20	2020-21	2021-22	2022-23	2023-24	2024-25	2025-26	2026-27	2027-28	2028-29	2029-30
Gross Collections January 10, 2020 August 7, 2020	861.4 861.4	899.7 856.4	923.0 811.4	949.4 879.2	970.4 918.4	998.3 948.8	1025.8 971.5	1052.3 996.6	1078.0 1017.0	1103.4 1044.3	1132.9 1070.7	1100.9
Refunds January 10, 2020 August 7, 2020	4.3 4.3	7.3 7.8	7.4 6.6	7.6 7.1	7.8 7.4	8.0 7.7	8.2 7.9	8.4 8.1	8.2	80 80 80 73	9.1 8.7	8.9
DOR Administration January 10, 2020 August 7, 2020	5.5 5.5	2.2 2.2	5.5 5.5	5.5	5.5	5.5 5.5	5.5	5.5	5.5	5.5 2.5	5.5 5.5	5.5
0.65% Transfer to Agriculture Emergency Trust Fund January 10, 2020 August 7, 2020	4.6 4.6	4.9	5.0	5.2 4.7	5.3	5.4	5.5	5.7 5.4	5.5 5.5	6.0 5.6	6.1 5.8	5.9
Net Transfer to STTF January 10, 2020 August 7, 2020	846.9 846.9	882.0 838.5	905.1 795.0	931.1 861.9	951.8 900.5	979.4 930.5	1006.5 952.8	1032.7 977.6	1058.1 997.8	1083.1 1024.7	1112.2 1050.7	1080.6

.

÷	
ω	
5	
9	
F.	

	2018-19 2019-20 2020-21 2021-22 202	2019-20	2020-21	2021-22	2022-23	2023-24	2024-25	2025-26	2026-27	2027-28	2028-29	2029-30
Off Highway Fuel Gross Collections and STTF												
January 10, 2020	17.3	.14.1	12.8	13.3	14.3	15.3	16.2	17.2	18.1	18.9	19.7	
% Change	30.08%							6.17%	5.23%	`		
August 7, 2020	17.3							15.6	16.2			17.2
% Change	30.08%							2.63%	3.85%			1.18%
Avjation Fuel												
Gross Collections	Ī											
January 10, 2020 August 7, 2020	56.4	56.4	54.8 32.9	55.6 41.2	56.3 52.2	57.1 55.5	57.8 56.7	58.5 57.5	59.3 58.3	60.1 59.0	60.8 59.7	60.4
Kerunas January 10, 2020	12.8		38.0	39.0		41.2			44.7			
August 7, 2020	12.8	25.2	26.7	31.3	33.9	36.1	36.8	37.4	37.9	38.4	38.8	39.2
DOR Administration												
January 10, 2020	0.2	0.2	0.2	0.2	0.2	0.2	0.2	0.2	0.2	0.2	0.2	
August 7, 2020	0.2					0.2						0.2
GR Service Charge												
January 10, 2020	3.5	2.1	1.3	1.3	1.3	1.3	1.2	1.2	1.2	1.1	1.1	
August 7, 2020	3.5			0.8		1.6						1.7
Net Transfer to STTF												
January 10, 2020	39.9	23.4	15.3	15.1	14.7	14.4	14.1	13.6	13.2	12.8	12.2	
August 7, 2020	39.9			8.9		17.6						19.3

	2018-19	2019-20	2020-21	2021-22	2022-23	2023-24	2024-25	2025-26	2026-27	2027-28	2028-29	2029-30
Beginning Balance (\$ Millions)	4.4	4.7	2.6	2.6	2.6	2.6	2.6	2.6	2.6	2.6	2.6	2.6
Registrations and Permits Issued Registrations	68,618	62,675	53,452	62,634	64,567	65,399	65,866	66,211	66,470	66,644	66,742	66,820
Emergency and Trip Permits	10,510		6,336	7,943	8,188	8,293	8,353	8,396	8,429	8,451	8,464	8,474
Registrations and Permits Collections (\$ Millions)												
registration rees Emorrows and Tyle Econ	10	0.0	7.0 7.0	0.0	¢.0	5.0	5.0	5.0	5°0	20	2.0 2.0	5.0
Total Fees and Permits	0.7						0.6	-	0.6	0.6		0.6
Use Tax Collections (\$ Millions)												
Use Tax	20.1	-	13.1	16.6	17.1	17.3	17.4	17.5	17.6	17.6	17.6	17.6
Refunds and Reserve	1.0	0.6	0.7	0.6	0.6	0.6	0.6	D.6	0.6	0.6	0.6	0.6
Net Use Tax	19.1	16.1	12.4	16.0	16.5	16.7	16.8	16.9	17.0	17.0	17.0	17.0
Total Revenue	20.9	17.3	13.6	17.2	17.7	17.9	18.0	18.1	18.2	18.2	18.2	18.2
Other Jurisdictions	0.3	1.4	1.1	1.4	1.4	1.4	1.4	1.4	1.4	1.4	1.4	1.4
Ending Fund Balance	4.7	2.6	2.6	2.6	2.6	2.6	2.6	2.6	2.6	2.6	2.6	2.6

16.2 3.9

Table 7 Special Fuel Use Tax and Fees

Other Jurisdictions	0.3	1.4	1.1	1.4	1.4	1.4	1.4	1.4	1.4	1.4	1.4	
Ending Fund Balance	4.7	2.6	2.6	2.6	2.6	2.6	2.6	2.6	2.6	2.6	2.6	
Net to be Distributed	19.5	15.3	11.8	15.2	15.7	15.9	16.0	16.1	16.2	16.2	16.2	
Administrative Costs, net of GR Service Charge	3.9	5.4	5.4	3.9	3.9	3.9	3.9	9.5	3.9	3.9	3.9	
Distributions												
S.T.T.F.	9.7	6.0	4.0						8.0		8.2	
Constitutional Gas Tax (2 cents)	1.3	1.1	0.4				Ť		0.7		0.6	
County Gas Tax (1 cent)	0.4	0.2	0.2				Ĩ		0.3		0.3	
Municipal Gas Tax (1 cent)	0.4	0.2	0.2				Ť		0.3		0.3	
Local Option Tax (1-to-5 cents and 1-to-6 cent)	3.1	1.8	1.3						2.3		2.2	
Pollutants Tax	0.9	0.5	0.4	0.7	0.7	0.7	0.7	0.7	0.7	0.7	0.7	
General Rev Service Charge	0.0	0.0	0.0				Ť		0.0		0.0	

8.2 0.6 0.3 0.3 0.0

\_

\_

\_

\_

\_

Table 8 \$2.00 Rental Car Fees

	2018-19	2019-20	2020-21	2021-22	2022-23	2023-24	2024-25	2025-26	2026-27	2027-28	2028-29	2029-30
Total Collections (\$ Millions) January 10, 2020	195.0	193.5			199.4	201.6	203.8	206.1	208.4	210.6	212,9	
August 7, 2020	195.0	176.0	127.3	154.3	179.7	189.8	192.4	194.8	197.2	199.5		204.2
Administrative Fees (\$ Millions) January 10, 2020	1.5	1.5	1.5	1.5	1.5	1.5	1.5	1.5	1.5	1.5	1.5	
August 7, 2020	1.5	1.5					1.5		1.5	1.5		1.5
GR Service Charges (\$ Millions) January 10, 2020	15.6	15.5	15.6	15.8	16.0	16.1	16.3	16.5	16.7	16.8	17.0	
August 7, 2020	15.6	14.1					15.4	15.6	15.8	16.0		16.3
Net to Be Distributed (\$ Millions) January 10, 2020	177.9	176.5	178.2	180.0	181.9	184.0	186.0		190.2	192.3		
August 7, 2020	177.9	160.4					175.5	177.7	179.9	182.0	184.2	186.4
Tourism Promotion Trust Fund (\$ Millions) January 10, 2020	28.0	27.8	28.1				29.3	29.6	30.0	30.3	30.6	-
August 7, 2020	28.0	25.3		22.1	25.8	27.3	27.6		28.3	28.7	29.0	29.4
Florida International Trade & Promotion TF (\$ Millions) January 10, 2020	7.6	7.5		, 7.7			7.9		8.1	8.2		
August 7, 2020	7.6	6.8	4.9		7.0	7.4	7.5	7.6	7.6	7.7	7.8	7.9
STTF (\$ Millions) January 10, 2020	142.4	141.2			145.6		148.8	150.5	152,1	153.8		
August 7, 2020	142.4	128.3	92.5	112.4		138.4	140.4		144.0	145.6	147.4	149.1

	Charges
	o Service
Table 9	Subject t
	Taxes
	Option
	Local

	2018-19	2019-20	2020-21	2021-22	2022-23	2023-24	2024-25	2025-26	2026-27	2027-28	2028-29	2029-30
Motor Fuel Gallons (Thousands) January 10, 2020	9399.4	9629.6	9705.6	9770.0	9813.7	9844.9	9870.0	9881.2	1			
August 7, 2020	9399.4	9026.7	8418.5									9683.8
Diesel Fuel Gallons (Thousands) January 10, 2020	1819.3	1856.5	1879.7	1902.6	1924.5	1945.7	1966.3	1987.0	2007.0	2027.1	2047.4	
August 7, 2020	1819.3	1844.6	1809.6									2027.9
Local Tax Rate Subject to Allocation to STTF (Cents per Gallon) January 10, 2020	6.0	6.0	6.0	6.0	6.0	6.0	6.0	6.0	6.0	6.0	6.0	
August 7, 2020	6.0	6.0	6.0	6.0	6.0	6.0		6.0	6.0			6.0
Motor Fuel Tax Rate Subject to GR Service Charge (Cents per Gallon)												
January 10, 2020	2.8	2.9		2.9	2.9		2.9	2.9	2.9	2.9		
August 7, 2020	2.8					2.9					2.9	2.9
Local Option Service Charge Revenue to STTF (\$ Millions)	46.6											
August 7, 2020	46.5	45.0	43.0	46.0	47.2	47.8	48.2	48.5	49.7	48.9	1.05	49.2
Local Option Service Charge Revenue to GR (\$ Millions) January 10, 2020	21.3	1.00							73.1	33.1		
August 7, 2020	21.3	20.8	19.7	212	21.9	22.1	22.3	22.4	22.5	22.6	22.6	22.6

Note: Local Option Fuel Taxes Include Local Option Fuel Tax (1 to 6 Cents), Local Option Motor Fuel Tax (1 to 5 Cents), and Ninth Cent Fuel Tax.

FUe	Fuel lax Distributions to Local Government (\$ Millions)	D SUOIDNO	o rocal G	overnmei	IIIIIII () JL	ons)						
	2018-19	2019-20	2020-21	2021-22	2022-23	2023-24	2024-25	2025-26	2026-27	2027-28	2028-29	2029-30
Highway Fuel Tax												
Constitutional Fuel Tax (2 Cents)	224.4	217.5	204.6	218.9	224.9	227.7	229.5	230.9	232.0	232.9	233.6	234.2
County Fuel Tax (1 Cent)	98.9	95.8	90.1	96.4	0.66		101.0	101.6	102.1	102.5	102.8	103.1
Municipal Fuel Tax (1 Cent)	100.1	97.0	91.3	7.79	100.4	101.7	102.5	103.1	103.6	104.0	104.3	104.6
Fuel Use Tax and Fees												
Constitutional Fuel Tax (2 Cents)	1.3		0.4	0.6	0.7		0.7	0.7	0.7	0.6	0.6	0.6
County Fuel Tax (1 Cent)	0.4	0.2	0.2			0.3	0.3	0.3	0.3	0.3	0.3	0.3
Municipal Fuel Tax (1 Cent)	0.4				0.3		0.3	0.3	0.3	0.3	0.3	0.3
Naturai Gas Fuel Tax												
Constitutional Fuel Tax (2 Cents)	0.0						0.1		0.1	0.1	0.1	0.1
County Fuel Tax (1 Cent)	0.0	0.0		0.0	0.0	0.0	0.0		0.0	0.0	0.0	0.0
Municipal Fuel Tax (1 Cent)	0.0		0.0				0.0	0.0	0.0	0.0	0.0	0.0
I otal Fuel laxes												
Constitutional Fuel Tax (2 Cents)	225.7	218.6	205.0	219.5	225.6	228.4	230.3	231.7	232.8	233.6	234.3	234.9
County Fuel Tax (1 Cent)	5.93		90.3		5.99.3	100.5	101.3	101.9	102.4	102.8	103.1	103.4
Municipal Fuel Tax (1 Cent)	100.5	97.2	91.5	98.0	100.7	102.0	102.8	103.4	103.9	104.3	104.6	104.9
Note: Dollar figures shown are net of service charges, administrative costs, refunds and dealer allowance:	nds and deale	r allowances										61

Table 10 Fuel Tax Distributions to Local Government (\$ Millions)

Note: Dollar figures shown are net of service charges, administrative costs, refunds and dealer allowances

	2018-19	2019-20	2020-21	2021-22	2022-23	2023-24	2024-25	2025-26	2026-27	2027-28 2028-29 2029-30	2028-29	2029-30
Coastal Protections	۳ بر	А	u U	y y	y y	u u	99		y y	99	99	
% Change	2.77%	2.22%	0.78%	-	0.00%	0.00%	0.00%	2.0	2.0	0.00%	0.00%	
										200		
August 7, 2020	6.3	5.9	5.4	5.8	6.1	6.2	6.3	6.3	6.3	6.3	6.3	6.3
% Change	2.77%	-6.66%	-8.32%	7.41%		1.64%		0.00%	%00.0		0.00%	0.00%
Water Quality												
January 10, 2020	18.2	18.7	19.0	19.2	19.3	19.4	19.5	19.6	19.7	19.8	19.9	
% Change	6.57%	2.97%	1.60%				0.52%	0.51%	0.51%	0.51%	0.51%	
Alistict 7, 2020	18.7	16.2	14 9			17.7	17.4	175	176	7.71	17 0	17.0
% Change	6.57%	-10.35%	-8.48%	8.05%	4.97%	1.78%	1.16%	0.57%	0.57%	0.57%	0.56%	0.56%
Lead Acid Battery Fee												
January Lu, 2020	7.11.2	0'TT	11.8 1770	11.9	12.0	12.1	12.2	12.3	12.4	12.5	12.6	
20 CH31186	-3.70%	9247°C				0.83%	0.83%	0.82%	0.81%	0.81%	0.80%	
August 7, 2020	11.2	12.2	· 12.5	12.8	13.0		13.4	13.6	13.7	13.8	13.9	14.0
% Change	-3.96%	8.93%	2.12%	2.40%		1.54%	1.52%	1.49%	0.74%	0.73%	0.72%	0.72%
Inland Protection	<b>735 6</b>	C 18C	2 240	345 1	246 5	3 TAC	9 846	2.01/2	2 045	2E0.1	360.6	
% Change	5 88%		2012/04		2023 0	742%	7-01-2	2985 0	0 1682	1.012	0 16%	
Motor Fuel Related	183.5		189.5		192.0	192.9	193.7	194.2	194.5	194.8	195.1	
Diesel Fuel Related	31.5	32.3	32.6	32.8	33.0	33.1	33.3	33.4	33.4	33.5	33.5	
Aviation Fuel Related	19.3	19.7	19.9	20.0	20.2	20.3	20.3	20.4	20.4	20.5	20.5	
Other	1.3	1.3	1.3	1.4	1.3	1.3	1.3	1.3	1.4	1.3	1.4	
August 7. 2020	235.6	214.6	201.9	216.0		7.847	776.4	8 7 C C	228.0	220.6	7305	321 1
% Change	5.88%	٣	-1·	6.98%	2.73%		0.76%	0.67%	0.48%	1996 0	20077 0 30%	792.0
Motor Fuel Related	183.5			168.3			176.4	177.5	178.3	179.0	179.6	180.0
Diesel Fuei Related	31.5	28.7		28.9	29.7	30.1	30.3	30.5	30.6	30.7	30.8	30.9
Aviation Fuel Related	19.3	17.6		17.7	18.2	18.4	18.5	18.6	18.7	18.8	18.9	18.9
Other	1.3	1.2		1.1	1.1	1.2	1.2	1.2	1.3	13	1.2	1.3
Total Collections												
January 10, 2020	271.3	278.0	280.6		284.4	285.7	286.9	287.8	288.4	289.0	289.6	
% Change	5.41%	2.46%	0.95%	0.78%	0.57%	0.46%	0.42%	0.31%	0.21%		0.21%	
August 7, 2020	271.3	249.0	234.7	250.7	257.9	261.3	263.5	265.2	266.5	267.6	268.5	269.3
% Change	5.41%	-8.22%	-5.73%	-	2.87%		0.84%	0.65%	0.49%	0.41%	0.34%	0.30%
Note: Distribution net of refunds, GN Service Charge and Administrative costs: Collection amountis are based on the projected gallonage of motor fuel, diesel and aviation fuel, with the exception of	llection amou	ints are bas	ed on the pr	ojected gallo	onage of mo	tor fuel, die	sel and avia	ition fuel, w	ith the exce	ption of		

Table 11 Pollutants Tax

nouse unsurrourum met on returns, but service charge and administrative costs. Confection amounts are based on the projected gal the Lead Acid Battery Fee which is calculated using the Automobile Forecast from the Highway Safety Motor Vehicle Conference

Page 11

Table 12	Natural Gas Fuel	

	2018-19	2019-20	2020-21	2021-22	2022-23	2023-24	2024-25	2025-26	2026-27	2027-28	2028-29	2029-30
Natural Gas Fuel Taxable Units (Millions)												
January 10, 2020	0.0	0.0	0.0	0.0	0.0	1.1	3.3	3.4	3.4	3.4	3.5	
% Change							203.18%	1.05%	1.01%	1.00%	1.00%	
August 7, 2020	0.0	0.0	0.0	0.0	0.0	1.1	3.3	3.4	3.4	3.4	3.5	3.5
% Change							203.18%	1.05%	1.01%	1.00%	1.00%	1.00%
Natural Gas Fuel Gross Collections (\$ Millions)												
January 10, 2020	0.0	0.0	0.0	0.0	0.0	0.2	0.8	0.9	0.9	0.9	0.9	
August 7, 2020	0.0	0.0	0.0	0.0				0.8	0.0	0.9	0.9	6.0
Local Alt. Fuel Clearing Fund						-						
January 10, 2020	0.0	0.0	0.0	0.0	0.0	0.0	0.1	0.1	0.1	0.1	0.1	
August 7, 2020	0.0	0.0	0.0					0.1	0.1	0.1	0.1	0.1
State Alt. Fuel Clearing Fund												
January IV, 2020 Total	0.0	0.0	0.0					0.8	0.8	0.8	0.8	
Refunds. Tax Allowance. and GR Service Charge	0.0	0.0	0.0					0.1	0.1	0.1	0.1	
Distributions of Local Government	0.0	0.0	0.0	0.0	0.0	0.0	0.1	0.1	0.1	0.1	0.1	
State Transportation Trust Fund	0.0	0.0	0.0					0.6	0.6	0.6	0.6	
August 7, 2020												
Total	0.0	0.0	0.0					0.7	0.8	0.8		0.8
Refunds, Tax Allowance, and GR Service Charge	0.0	0.0	0.0	0.0	0.0	0.0	0.1	0.1	0.1	0.1	0.1	0.1
Distributions to Local Government	0.0	0.0	0.0					0.1	0.1	0.1		D.1
State Transportation Trust Fund	0.0	0.0	0.0					0.5	0.6	0.6		0.6

	FM	РМ	Roadway	From	То	Verify Limits	FDOT Priority	MPO Priority	CFMPOA Priority	PD&E	PE	Total	D5 ROW	CON	Total
SCTPO	426905-4	Ryan Frazier	Ellis Road / St. Johns Heritage Pkwy	I-95 / John Rhodes Blvd	W. of Wickman Rd.	Correct	1	1	1			0	34,813	21,732	56,545
Ocala-Marion TPO	435209-1	Amy Windom	I-75	at End of NW 49TH ST	End of NW 35TH ST	Correct	2	1	2	3,391	530	3,921	10,200	44,956	55,156
R2CTPO	436292-1	Mary McGehee	I-95	at Pioneer Trail		Correct	3	7	-	1,603	5,873	7,476	3,730	40,948	44,678
Lake-Sumter	427056-1		SR 50	Crittenden Road	Villa City	ADDITION	4	3	8	835	2,706	3,541	7,592	15,996	23,588
MetroPlan Orlando	434484-1		I-4	Truck Parking/Rest Areas		ADDITION	5	1							
SCTPO	440424-1	Mary McGehee	NASA Causeway Bridge Replacement	SR 405	KSC Visitor Center; Kennedy Parkway (Spaceport Connector)	Incorrect	6	3	-	3,601	2,660	6,261	0	94,764	94,764
Lake-Sumter TPO	<mark>435859-3</mark>		SR 50	Hernando/Sumter Conty Line (US 301)	E of CR 478A	ADDITION	7	9	•		4,157	4,157	6,084	24,096	30,180
R2CTPO	440809-1		SR 100	Old Kings Rd	Belle Terre Pkwy	ADDITION	8	8	20				<u>3,170</u>	<u>31,700</u>	<u>34,870</u>
R2CTPO	439220-1	Su Hao	I-95	at LPGA		Correct	9	6	-		4,766	4,766		26,900	26,900
MetroPlan Orlando	441113-1	Su Hao	I-4	at Daryl Carter Parkway		Correct	10	-	-		250	250	65,521	41,300	106,821
MetroPlan Orlando	242484-7	Todd Helton	I-4	W of SR 528/Beachline	W of Kirkman Rd (SR 435)	ADDITION	11	-	-		23,022	23,022	35,095	708,739	743,834
R2CTPO	419772-2	Amy Windom	I-95	at US 1		Correct	12	-	-	2,010		2,010			0
Ocala-Marion TPO	410674-2	Kathy Enot	SR 40	End of 4 Lanes	E OF CR 314	ADDITION	13	16	10	2,482	8,431	10,913	8,825	135,449	144,274
MetroPlan Orlando	443702-1	Anthony Miller	SR 60	East of Bridge 920172	West of Peavine Road	Incorrect	14	-	-		2,874	2,874	306	10,304	10,610
R2CTPO	410251-1	Todd Helton	SR 15/US 17	DeLeon Springs Blvd	SR 40	ADDITION	15	2	4	754	7,104	7,858	18,614	66,785	85,399
MetroPlan Orlando	242484-8	Su Hao	I-4	E of Osceola Pkwy (CR 522)	W of SR 528/Beachline		16	2	2			0	552,000	1,399,220	1,951,220
R2CTPO	408464-2	Todd Helton	I-4	Seminole/Volusia C/L	0.5 mi E of SR 472 Port Canaveral	Correct	17	1	3b		10,373	10,373	52,001	617,736	669,737
SCTPO Matra Plan	407402-4	Taleb Shams	SR 528	E of SR 3	Interchange	ADDITION	18	2b	5b		10,123	10,123	2,560	257,490	260,050
MetroPlan Orlando Ocala-Marion	431456-1	Su Hao	I-4	Polk/Osceola C/L	Osceola/Orange C/L	Correct	19	2	2		16,334	16334	5,083	995,000	1,000,083
TPO	410674-3	Kathy Enot	SR 40 SR 401 Bridge	E OF CR 314	E OF CR 314A	Incorrect	20	-	10		5,680	5,680	27,314	65,067	92,381
SCTPO	444787-1	David Graeber	Replacement	- / 05 - 00		ADDITION	21	4	-	1510		1,510			
SCTPO MatraPlan	407402-3	Taleb Shams	SR 528	E of SR 524	E of SR 3	ADDITION	-	2a	5a		11,332	11,332	9,705	222,014	231,719
MetroPlan Orlando	432193-1	Paul Wabi	I-4	W of SR 435/Kirkman Rd		Incorrect	-	-	-			0			0
MetroPlan Orlando	242592-4	Hatem Aguib	I-4	E of SR 434	E of SR 15/600 (US 17/92)	Incorrect	-	4	3a		18,568	18,568	40,193	813,181	853,374
R2CTPO R2CTPO	428947-1 240837-1	Suzanne Phillips Taleb Shams	SR 40 SR 40	Williamson Blvd Cone Rd	Breakaway Trail SR 11	Correct Correct	-	3 4	<u>6</u> 7	587	2,750 4,185	3,337 4,185	5,957 2,592	44,151	5,957 46,743
R2CTPO R2CTPO	240837-1	Taleb Shams	SR 40 SR 40	SR 11	SR 15	Correct	-	4 5	9	<del> </del>	4,165 3,486	3,486	2,592 4,556	35,276	39,832
R2CTPO	-		I-95 Interchange	SR 44		ADDITION	-	-	-		<u>532</u>	<u>532</u>	.,		
R2CTPO	446826-1		I-95 Interchange	Maytown Rd		COMMENT ONLY	-	-	-	2,500					

R2CTPO	411959-2		I-95 Interchange	Matanzas Woods Pkwy		ADDITION	-	-	-					
R2CTPO	-		Tomoka River Bridge	I-95 & LPGA Blvd		ADDITION	-	-	-					
Ocala-Marion TPO	443170-1	Megan Owens	I-75	Sumter/Marion County Line	SR 200	Incorrect	-	-	-	1,623	1,623		32,799	32,799
Ocala-Marion TPO	445217-1	Megan Owens	SR 326	SR 25 / US 301 / US 441	Old US 301 / CR 200A	Correct	-	-	-	672	672	0	8,139	8,139
Lake-Sumter TPO	435859-4		SR 50	E of CR 478A	E of Sumter/Lake Co Line	ADDITION	•	9	13b	6,938	6,938	19,586	68,229	87,815
Lake-Sumiler	435859-5		SR 50	E of Sumter/Lake Co Line	CR 33	ADDITION	-	9	13c	5,772	5,772	32,337	35,818	68,155
											177,514			6,805,623



## **I-75 PD&E Studies**

### Florida's Turnpike to S.R. 200 | S.R. 200 to C.R. 234 Sumter, Marion and Alachua Counties

August 12, 2020



Financial Project Identification (FPID) No. 443623-1 | 443624-1 ETDM No. 14370 | 14385



- Study Overview
- Purpose and Need
- Schedule and Next Steps

The environmental review, consultation, and other actions required by applicable federal environmental laws for this project are being, or have been, carried out by the Florida Department of Transportation (FDOT) pursuant to 23 U.S.C. §327 and a Memorandum of Understanding dated December 14, 2016 and executed by the Federal Highway Administration and FDOT.

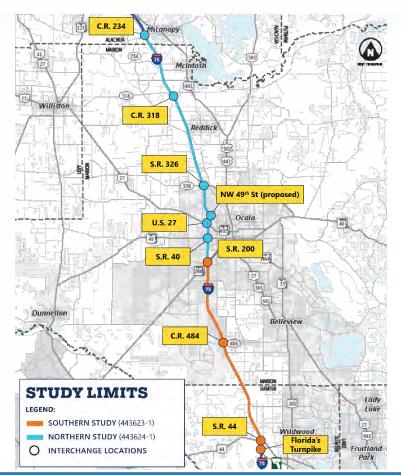
# **Study Overview**

## Southern Study

- Florida's Turnpike to S.R. 200
- Sumter and Marion Counties
- Approx. 22.5 miles
- 4 interchanges

## Northern Study

- S.R. 200 to C.R. 234
- Marion and Alachua Counties
- Approx. 25.3 miles
- 6 interchanges



# **Study Overview**

## Engineering

- Purpose and Need
- Traffic
- Alternatives Analysis
- Structures
- Right-of-Way
- Safety
- Drainage
- Utilities
- Geotech
- Cost

## Environmental

- Noise
- Social and Community
- Wetlands
- Wildlife and Habitat
- Parks and Recreational Facilities
- Water Quality
- Cultural Resources
- Land Uses
- Economics
- Contamination
- Construction

## Public Involvement

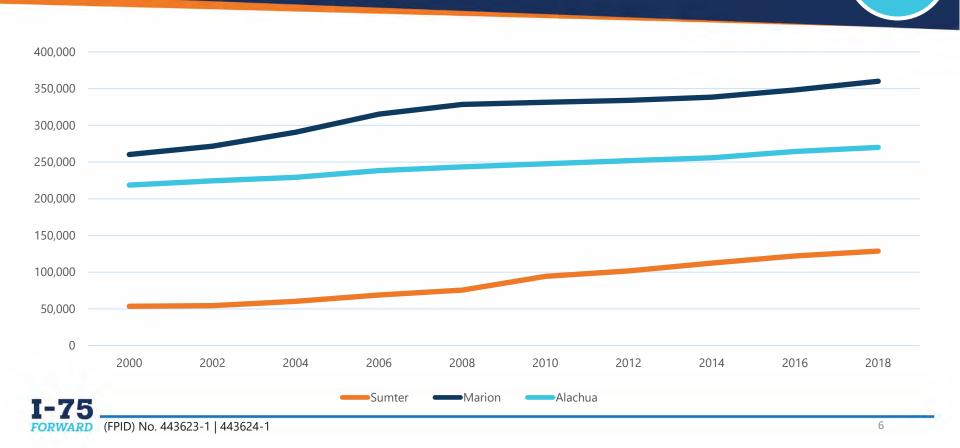
- Public Meetings
- Agency and Elected Official Briefings
- Stakeholder/Small Group Meetings
- Websites
- Newsletters
- Social Media
- Direct Mail

# **Purpose and Need**

• Evaluate corridor and interchange improvements to increase the capacity of I-75 within the study areas to accommodate:

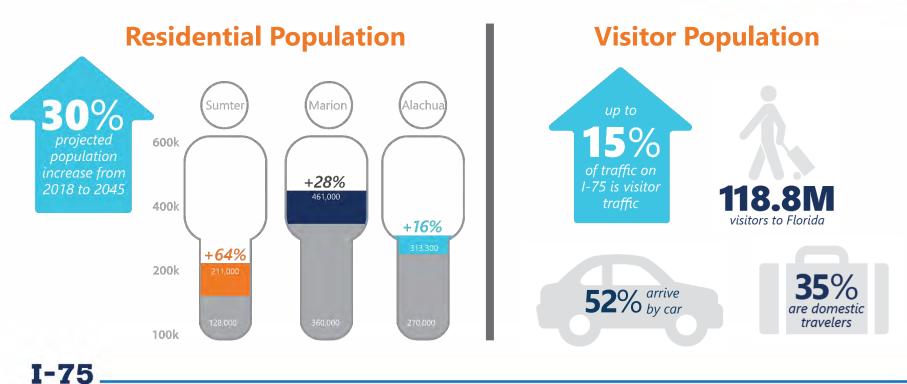


# **Historic Area Growth**



# **Projected Area Growth**





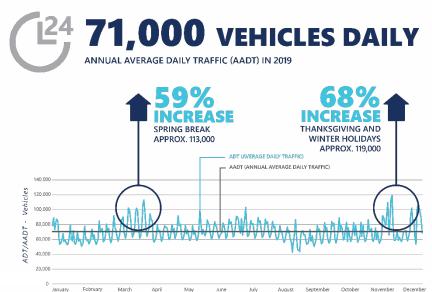
FORWARD (FPID) No. 443623-1 | 443624-1

# **Traffic and Safety**

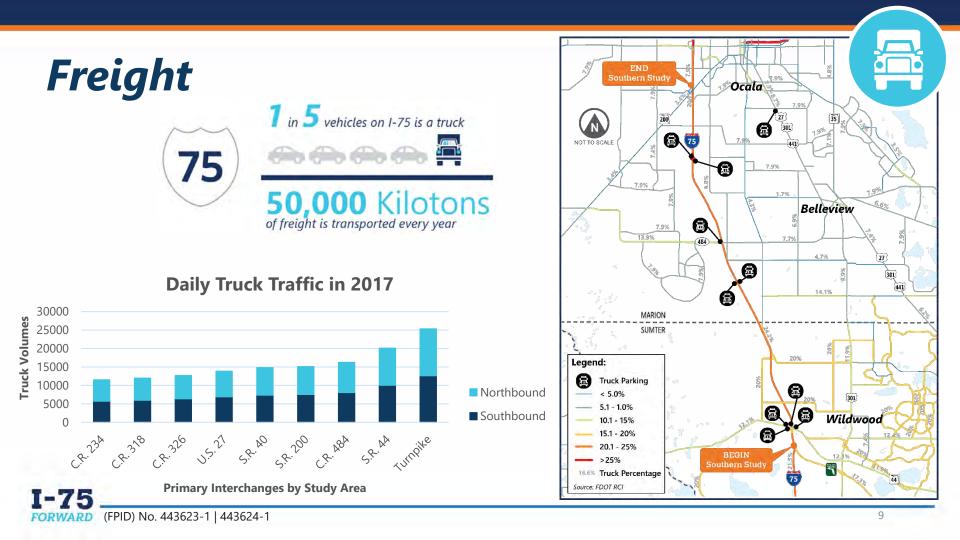


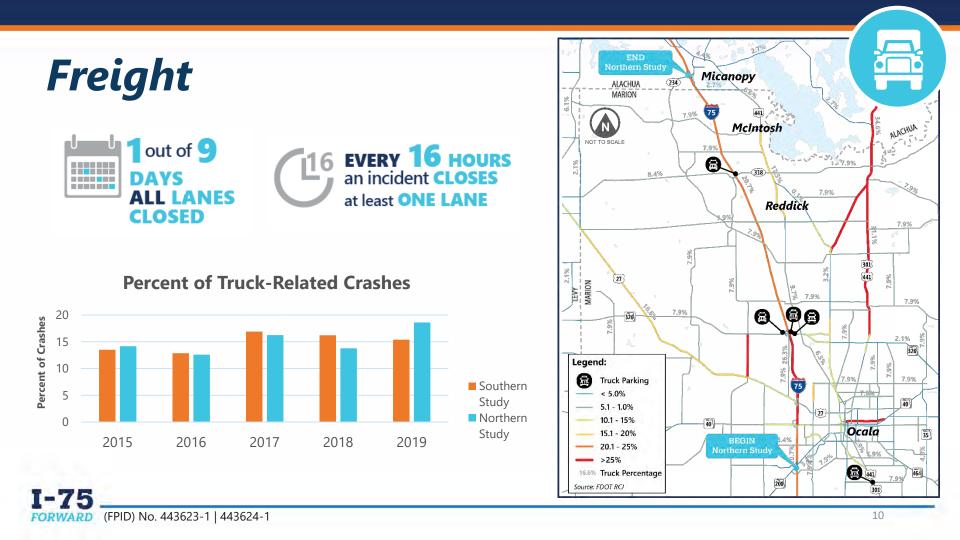
### **Southern Study** 124 96,000 VEHICLES DAILY ANNUAL AVERAGE DAILY TRAFFIC (AADT) IN 2019 SPRING BREAK THANKSGIVING AND APPROX. 138,000 WINTER HOLIDAYS APPROX. 143,000 ADT (AVERAGE DAILY TRAFFIC) AADT (ANNUAL AVERAGE DAILY TRAFFIC) 140.000 ä

### **Northern Study**

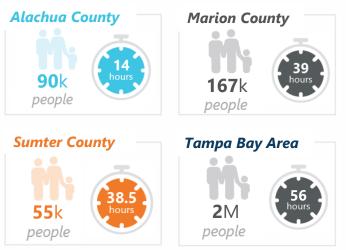


FORWARD (FPID) No. 443623-1 | 443624-1

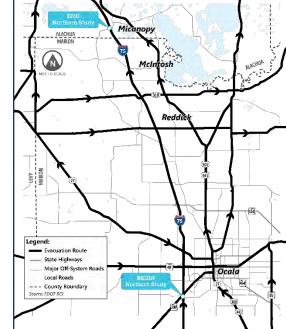


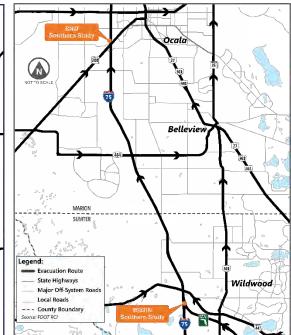


# Hurricane Evacuation



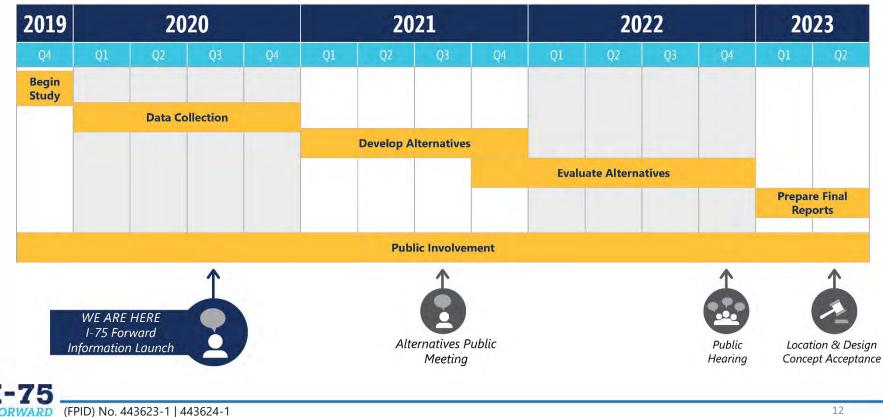
Source: Florida Statewide Regional Evacuation Study Program – Withlacochee Region, North Central Florida Region, and Tampa Bay





# **Schedule and Next Steps**

FORWARD







### Mary McGehee

FDOT Project Manager

719 S. Woodland Blvd. DeLand, FL 32720 (386) 943-5063 <u>Mary.McGehee@dot.state.fl.us</u>

I75Forward.com



**FDOT District Five- Leesburg Operations** 

1405 Thomas Road Leesburg, Florida, 34748

352-315-3100

	SR 16 from was	t of US 441 to Round Lake Road	1 (Mokiya Parkwa	v Sections 3A and 3R)		
N #	238275-2-52-01, 238275-3-52-01			ly Sections SA and SD)		
ONTRACT #	T5589					
	10007	Conventional P	av Item			
	IPTION: The project includes an at-grade inters		<i>.</i> ,	grade congrated flyever	from coutbbound	U.S. 441 to costbourd
	b includes the reconstruction of S.R. 46 into a s			grade separated hydrer		0.3. 441 to eastbournu
			loadway.		7.0.45	0007
			(11,110,011,7		TIME	COST
ONTRACTOR:	GLF Construction Corporation	LET DATE:	6/14/2017	ORIGINAL:	850	\$32,839,302.36
ED. AID #:	8886919A	NTP:	8/01/2017	CURRENT:	1,019	\$33,699,239.31
UND TYPE	Construction	TIME BEGAN:	10/30/2017	ELAPSED:	994	\$33,781,217.12
		WORK BEGAN:	10/30/2017	% ORIGINAL:	116.94%	102.87%
		EST. COMPLETION:	Fall 2020	% TO DATE:	97.55%	100.24%
	CONTACT			PHONE		EMAIL
EI PROJECT ADN		Scott Moffatt	C: 321-624-88	· · · · · · · · · · · · · · · · · · ·	smoffatt@rkk	
		Fric Jaggers	0:352-326-77			Pdot state flus
DOT PROJECT M		Eric Jaggers Kevin Wishnacht	O: 352-326-77 C: 407-955-19	15 C:352-459-9751		Pdot.state.fl.us glfusa.com
DOT PROJECT M ONTRACTOR'S F N #	IANAGER:		C: 407-955-19	15 C:352-459-9751 44	eric.jaggers@	
DOT PROJECT M DNTRACTOR'S F	MANAGER: PROJECT MANAGER:	Kevin Wishnacht LAKE SR 19 over Little Lake Harr	C: 407-955-19	15 C:352-459-9751 44	eric.jaggers@	
DOT PROJECT M	MANAGER: PROJECT MANAGER: 238319-2-52-01	Kevin Wishnacht LAKE	C: 407-955-19	15 C:352-459-9751 44	eric.jaggers@	
DOT PROJECT M DNTRACTOR'S F N # DNTRACT #	MANAGER: PROJECT MANAGER: 238319-2-52-01	Kevin Wishnacht LAKE SR 19 over Little Lake Harr Design Bu	C: 407-955-19	15 C:352-459-9751 44 26	eric.jaggers@ kwishnacht@	
DOT PROJECT M DNTRACTOR'S F N # DNTRACT #	MANAGER: PROJECT MANAGER: 238319-2-52-01 E5Y62	Kevin Wishnacht LAKE SR 19 over Little Lake Harr Design Bu	C: 407-955-19	15 C:352-459-9751 44 26	eric.jaggers@ kwishnacht@	
DOT PROJECT M DNTRACTOR'S F N # DNTRACT # ROJECT DESCRI	MANAGER: PROJECT MANAGER: 238319-2-52-01 E5Y62	Kevin Wishnacht LAKE SR 19 over Little Lake Harr Design Bu	C: 407-955-19	15 C:352-459-9751 44 26	eric.jaggers@ kwishnacht@ of Hickory Points.	glfusa.com
DOT PROJECT M ONTRACTOR'S F N # ONTRACT #	MANAGER: PROJECT MANAGER: 238319-2-52-01 E5Y62 IPTION: Design and construction of State Road	Kevin Wishnacht LAKE SR 19 over Little Lake Harr Design Bu d (S.R.) 19 over Little Lake Harris	C: 407-955-19 ris Bridge # 11002 ild Bridge #11026 fro	15 C:352-459-9751 44 26 m Savage Circle to north	eric.jaggers@ kwishnacht@ of Hickory Points. TIME	g <u>lfusa.com</u>
DOT PROJECT M DNTRACTOR'S F N # DNTRACT # ROJECT DESCRI DNTRACTOR: ED. AID #:	MANAGER: PROJECT MANAGER: 238319-2-52-01 E5Y62 IPTION: Design and construction of State Road Leware Construction Co. of Florida	Kevin Wishnacht LAKE SR 19 over Little Lake Harr Design Bu d (S.R.) 19 over Little Lake Harris LET DATE:	C: 407-955-19 ris Bridge # 11002 illd Bridge #11026 fro 3/21/2017	15 C:352-459-9751 44 26 m Savage Circle to north ORIGINAL:	eric.jaggers@ kwishnacht@ of Hickory Points. TIME 950	glfusa.com
DOT PROJECT M DNTRACTOR'S F N # DNTRACT # ROJECT DESCRI DNTRACTOR: ED. AID #:	ANAGER: PROJECT MANAGER: 238319-2-52-01 E5Y62 IPTION: Design and construction of State Road Leware Construction Co. of Florida 00B5025B	Kevin Wishnacht LAKE SR 19 over Little Lake Harr Design Bu d (S.R.) 19 over Little Lake Harris LET DATE: NTP:	C: 407-955-19	15 C:352-459-9751 44 26 m Savage Circle to north ORIGINAL: CURRENT:	eric.jaggers@ kwishnacht@ of Hickory Points. TIME 950 1,080	glfusa.com
DOT PROJECT M DNTRACTOR'S F N # DNTRACT # ROJECT DESCRI DNTRACTOR: ED. AID #:	ANAGER: PROJECT MANAGER: 238319-2-52-01 E5Y62 IPTION: Design and construction of State Road Leware Construction Co. of Florida 00B5025B	Kevin Wishnacht LAKE SR 19 over Little Lake Harri Design Bu d (S.R.) 19 over Little Lake Harris LET DATE: NTP: TIME BEGAN:	C: 407-955-19	15 C:352-459-9751 44 26 m Savage Circle to north ORIGINAL: CURRENT: ELAPSED:	eric.jaggers@ kwishnacht@ of Hickory Points. TIME 950 1,080 1,159	glfusa.com COST \$22,219,000.00 \$22,351,915.67 \$21,621,209.57
DOT PROJECT M DNTRACTOR'S F N # DNTRACT # ROJECT DESCRI DNTRACTOR: ED. AID #:	ANAGER: PROJECT MANAGER: 238319-2-52-01 E5Y62 IPTION: Design and construction of State Road Leware Construction Co. of Florida 00B5025B Design Build	Kevin Wishnacht LAKE SR 19 over Little Lake Harri Design Bu d (S.R.) 19 over Little Lake Harris LET DATE: NTP: TIME BEGAN: WORK BEGAN:	C: 407-955-19	15 C:352-459-9751 44 26 m Savage Circle to north ORIGINAL: CURRENT: ELAPSED: % ORIGINAL: % TO DATE:	eric.jaggers@ kwishnacht@ of Hickory Points. TIME 950 1,080 1,159 122.00%	glfusa.com COST \$22,219,000.00 \$22,351,915.67 \$21,621,209.57 97.31% 96.73%
DOT PROJECT M DNTRACTOR'S F N# DNTRACT # ROJECT DESCRI DNTRACTOR: ED. AID #: JND TYPE	IANAGER: PROJECT MANAGER: 238319-2-52-01 E5Y62 IPTION: Design and construction of State Road Leware Construction Co. of Florida 00B5025B Design Build CONTACT	Kevin Wishnacht LAKE SR 19 over Little Lake Harri Design Bu d (S.R.) 19 over Little Lake Harris LET DATE: NTP: TIME BEGAN: WORK BEGAN: EST. COMPLETION:	C: 407-955-19	15 C:352-459-9751 44 26 m Savage Circle to north ORIGINAL: CURRENT: ELAPSED: % ORIGINAL: % TO DATE: PHONE	eric.jaggers@ kwishnacht@ of Hickory Points. TIME 950 1,080 1,159 122.00% 107.31%	glfusa.com COST \$22,219,000.00 \$22,351,915.67 \$21,621,209.57 97.31% 96.73% EMAIL
DOT PROJECT M DNTRACTOR'S F N # DNTRACT # ROJECT DESCRI	ANAGER: PROJECT MANAGER: PROJECT MANAGER: PROJECT MANAGER: PROJECT MANAGER: 238319-2-52-01 E5Y62 IPTION: Design and construction of State Road IPTION: Design and construction of State Road Leware Construction Co. of Florida 00B5025B Design Build CONTACT MINISTRATOR	Kevin Wishnacht LAKE SR 19 over Little Lake Harri Design Bu d (S.R.) 19 over Little Lake Harris LET DATE: NTP: TIME BEGAN: WORK BEGAN:	C: 407-955-19	15 C:352-459-9751 44 26 m Savage Circle to north ORIGINAL: CURRENT: ELAPSED: % ORIGINAL: % TO DATE:	eric.jaggers@ kwishnacht@ of Hickory Points. TIME 950 1,080 1,159 122.00% 107.31%	glfusa.com COST \$22,219,000.00 \$22,351,915.67 \$21,621,209.57 97.31% 96.73% EMAIL

		LAKE AND SEMINOL	E COUNTIES			
	SR 429/46 from west of O	Id McDonald Road to east of	Wekiva Park Roa	d (Wekiva Parkway Sect	tion 6)	
FIN #	238275-7-52-01					
CONTRACT #	E5Y47					
		Design Bu	ild			
project will include o	PTION: Design 5.5 miles of limited access toll ro. designing: an additional non-tolled, service road f pass safely between the Seminole State Forest, I	or local travel; a new, higher-pr	ofile bridge that is	aesthetically pleasing ove		
					TIME	COST
CONTRACTOR:	Superior Construction Co. Southeast	LET DATE:	3/22/2017	ORIGINAL:	1,270	\$234,544,468.00
FED. AID #:	3141036P	NTP:	6/27/2017	CURRENT:	1,591	\$237,401,159.11
FUND TYPE	Design Build	TIME BEGAN:	10/18/2017	ELAPSED:	1,477	\$192,803,147.25
		WORK BEGAN:	10/18/2017	% ORIGINAL:	116.30%	82.20%
		EST. COMPLETION:	Early 2022	% TO DATE:	92.83%	81.21%
	CONTACT			PHONE		EMAIL
CEI PROJECT ADM	MINISTRATOR	Arnaldo Larrazabal	C: 786-205-26	99	arnaldo.larraz	zabal@rsandh.com
FDOT PROJECT M	IANAGER:	Rick Vallier	O: 386-943-52	283 C: 386-846-4149	rick.vallier@c	lot.state.fl.us
CONTRACTOR'S F	PROJECT MANAGER:	Jeremy Andrews	C: 904-509-08	368	jandrews@su	periorfla.com

	CR 46A Realignme	nt from SR 46 to North of Ar	undel Way (Wek	iva Parkway Section 5)		
IN #	238275-8-52-01					
CONTRACT #	T5582					
		Conventional P	ay Item			
PROJECT DESCRI	PTION: Design the non-tolled relocation of CR 46/	A out of the Seminole State Fo	prest for 2.5 miles	from north of Arundel Wa	y to connect to St	ate Road 429 east of Ca
Challenge Road.	5				,	
<u>.</u>					TIME	COST
CONTRACTOR:	Halifax Paving, Inc	LET DATE:	2/22/2017	ORIGINAL:	650	\$9.883.549.93
ED. AID #:	8886602A	NTP:	5/09/2017	CURRENT:	756	\$9,892,004.75
UND TYPE	Construction	TIME BEGAN:	6/13/2017	ELAPSED:	838	\$9,596,946.72
		WORK BEGAN:	6/13/2017	% ORIGINAL:	128.92%	97.10%
		EST. COMPLETION:	Fall 2020	% TO DATE:	110.85%	97.02%
			·		•	
	CONTACT			PHONE		EMAIL
PROJECT ADMINI	STRATOR	Kim Navarro	O: 407-482-7	829	kim.navarro@	@dot.state.fl.us
CONTRACTOR'S F	PROJECT MANAGER:	Steve Blair	0: 386-676-0	200 C: 386-547-3422	hpi-steve@cf	fl.rr.com
		LAKE				
		SR 33 Over Green Sv	wamp Bridge			
FIN #	433860-1-52-01 and 436127-1-52-01					
CONTRACT #	T5637					
		CONSTRUCTION L				
	PTION: Replace the existing bridge on SR 33 over	Green Swamp in Clermont, r	milling and resurfa	acing of approaches. The p	project also will cr	eate a southbound left-tu
-KUJEUT DESURI	) CR 561.					
					TIME	COST
						0001
ane from S.R. 33 to	Leware Construction Company of Florida	LET DATE:	10/31/2018	ORIGINAL:	165	\$3,244,000.00
ane from S.R. 33 to	Leware Construction Company of Florida 3512030P	LET DATE: NTP:	10/31/2018 1/15/2019	ORIGINAL: CURRENT:	165 599	
ane from S.R. 33 to CONTRACTOR: FED. AID #:						\$3,244,000.00
CONTRACTOR: FED. AID #: FUND TYPE	3512030P	NTP:	1/15/2019	CURRENT:	599	\$3,244,000.00 \$6,480,176.27

CONTACT		PHONE	EMAIL
CEI PROJECT ADMINISTRATOR	Elie Assi	O: 352-326-7745 C: 904-237-9296	eassi@eismanrusso.com
FDOT PROJECT MANAGER:	Karen Madrid	O: 352-326-7767	karen.madrid@dot.state.fl.us
CONTRACTOR'S PROJECT MANAGER:	Bob Eison	O: 352-267-6303 C: 352-787-1616	beison@lewarecc.com

		LAKE				
		SR 44 from west of CR 437 to	Volusia County L	ine		
FIN #	437348-1					
CONTRACT #	T5634					
		Conventional Pa	ay Item			
PROJECT DESCRI	PTION: Mill and resurface SR 44 fror	n west of CR 437 to west of the Volusia Co	ounty line.			
					TIME	COST
CONTRACTOR:	P&S Paving Inc.	LET DATE:	1/30/2019	ORIGINAL:	350	\$7,052,424.55
FED. AID #:	D518030B	NTP:	4/02/2019	CURRENT:	469	\$7,232,568.89
FUND TYPE	Construction	TIME BEGAN:	4/15/2019	ELAPSED:	470	\$7,335,442.38
		WORK BEGAN:	4/15/2019	% ORIGINAL:	134.29%	104.01%
		EST. COMPLETION:	Summer 2020	% TO DATE:	100.21%	101.42%
		· · · · · · · · · · · · · · · · · · ·			F	INAL ACCEPTED 7/31/2020
	CONTACT			PHONE		EMAIL
CEI PROJECT ADM	INISTRATOR	Ray Gopal	407-408-6024		rgopal@esima	anrusso.com
FDOT PROJECT M	ANAGER:	Karen Madrid	O: 352-326-776	7	karen.madrid	@dot.state.fl.us
CONTRACTOR'S P	ROJECT MANAGER:	Kirsten Berg	O: 386-258-791	1 C: 574-335-9398	kberg@pands	pavinginc.com



		LAKE				
	SR 1	9 (Bay Street) from west of Norton .	Avenue to Lake S	Saunders Drive		
FIN #	439138-1					
CONTRACT #	E5Z92					
	•	Payment type (lump sum	or conventional)			
PROJECT DESCRI	PTION: Mill and reusrface SR 19 (Bay Str	eet) from west of Norton Avenue to La	ke Saunders Driv	e		
					TIME	COST
CONTRACTOR:	D.A.B. Constructors, Inc.	LET DATE:	11/05/2019	ORIGINAL:	360	\$3,448,888.88
ED. AID #:		NTP:	1/10/2020	CURRENT:	369	\$3,448,888.88
FUND TYPE		TIME BEGAN:	3/10/2020	ELAPSED:	160	\$635,500.24
		WORK BEGAN:	3/10/2020	% ORIGINAL:	44.44%	18.43%
		EST. COMPLETION:	Early 2021	% TO DATE:	0.28%	18.43%
	CONTACT			PHONE		EMAIL
CEI PROJECT ADN	INISTRATOR	Ray Gopal	407-408-6024		rgopal@eisn	nanrusso.com
DOT PROJECT M	ANAGER:	Karen Madrid	O: 352-326-77	/67	karen.madrio	edot.state.fl.us
CONTRACTOR'S P	ROJECT MANAGER:	Lysle Tower			lyslet@dabc	on.com

		LAKE				
		Lake Wekiva Trail from County R	Road 435 to State	Road 46		
FIN #	430975-5					
CONTRACT #	T5652					
PROJECT DESCRI	PTION: Build sectiion 4B (2.6 miles) from C	R 435 to SR 46				
					TIME	COST
CONTRACTOR:	Southland Construction, Inc.	LET DATE:	12/04/2019	ORIGINAL:	290	\$2,616,100.01
FED. AID #:		NTP:	1/03/2020	CURRENT:	297	\$2,616,100.01
FUND TYPE		TIME BEGAN:	3/4/2020	ELAPSED:	166	\$1,603,060.25
		WORK BEGAN:	3/4/2020	% ORIGINAL:	57.24%	61.28%
		EST. COMPLETION:	Late 2020	% TO DATE:	0.34%	61.28%
	CONTACT			PHONE		EMAIL
CEI PROJECT ADM	INISTRATOR	Ray Gopal	407-408-6024		rgopal@eisn	nanrusso.com
FDOT PROJECT M	ANAGER	Eric Jaggers	O: 352-326-77	715 C: 352-459-9751	eric.jaggers@	@dot.state.fl.us
CONTRACTOR'S P	ROJECT MANAGER	Bill Bierman				
			•		÷	

		LAKE				
		U.S. 441 Widening from Lake Ella	a Road to Avenid	a Central		
FIN #	238395-5					
CONTRACT #	T5650					
PROJECT DESCRI	PTION: Add lanes and reconstruct intersect	ion of County Road 25 and U.S. 441	1 in Lady Lake			
		<u>_</u>	2		TIME	COST
CONTRACTOR:	Southland Construction Inc.	LET DATE:	3/11/2020	ORIGINAL:	1,030	\$44,959,999.99
ED. AID #:		NTP:	5/29/2020	CURRENT:	1,030	\$44,959,999.99
FUND TYPE	Construction	TIME BEGAN:	7/27/2020	ELAPSED:	21	\$0.00
		WORK BEGAN:	7/27/2020	% ORIGINAL:	2.04%	0.00%
		EST. COMPLETION:	Late 2023	% TO DATE:	0.10%	0.00%
	•	•				
	CONTACT			PHONE		EMAIL
CEI PROJECT ADN	MINISTRATOR	Donald Brassart	(c) 813.675.5	056	dbrassart@	eismanrusso.com
FDOT PROJECT M	IANAGER	Eric Jaggers	O: 352-326-7	715 C: 352-459-9751	eric.jagger	s@dot.state.fl.us
CONTRACTOR'S F	PROJECT MANAGER					
CONTRACTOR'S F	PROJECT MANAGER					_



		LAKE				
		Resurface U.S. 27 from Arlington Rid	dge Blvd. to Cou	nty Road 33		
FIN #	439139-1					
CONTRACT #	T5676					
PROJECT DESCRI	PTION: Resurface U.S. 27					
					TIME	COST
CONTRACTOR:	C.W Roberts Inc.	LET DATE:	5/20/2020	ORIGINAL:	120	\$3,433,963.32
ED. AID #:		NTP:	7/17/2020	CURRENT:	120	\$3,433,963.32
FUND TYPE	Construction	TIME BEGAN:	8/16/2020	ELAPSED:	0	\$0.00
		WORK BEGAN:	8/17/2020	% ORIGINAL:	0.00%	0.00%
		EST. COMPLETION:	Early 2021	% TO DATE:	0.00%	0.00%
		-	•			
	CONTACT			PHONE		EMAIL
CEI PROJECT ADM	INISTRATOR	Donald Brassart	(c) 813.675.50	056	dbrassart@	eismanrusso.com
DOT PROJECT M	ANAGER	Eric Jaggers	O: 352-326-7	715 C: 352-459-9751	eric.jaggers	s@dot.state.fl.us
CONTRACTOR'S P	ROJECT MANAGER	Ray Gopal			Roopal@eis	manrusso.com

		Sumte	er			
		S.R. 44 west o	f U.S. 301			
FIN #	437329-1					
CONTRACT #	E51A6					
PROJECT DESCR	RIPTION: Realign State Road 44 west	of CSX bridge and U.S. 301				
					TIME	COST
CONTRACTOR:	C.W. Roberts Inc	LET DATE:	5/05/2020	ORIGINAL:	100	\$1,576,869.97
FED. AID #:		NTP:	7/14/2020	CURRENT:	100	\$1,576,869.97
FUND TYPE	Maintenance	TIME BEGAN:	8/4/2020	ELAPSED:	13	\$189,412.19
		WORK BEGAN:	8/4/2020	% ORIGINAL:	13.00%	12.01%
		EST. COMPLETION:	Fall 2020	% TO DATE:	13.00%	12.01%
	-	•		•		
	CONTACT			PHONE		EMAIL
PROJECT ADMIN	ISTRATOR	Frank Kelch	O: 352-459-9	931	Frank.Kelc	h@dot.fl.state.us
CONTRACTOR'S	PROJECT MANAGER:					



July 28, 2020 Contact: <u>siaosi.fine@dot.state.fl.us</u> (407) 264-3494

### Florida Department of Transportation/Turnpike Enterprise Lake and Sumter Counties <u>CONSTRUCTION IN PROGRESS</u>

### Financial Project ID: 441322-1 ALL-ELECTRONIC TOLLING (AET) NORTHERN COIN CONVERSION FLORIDA'S TURNPIKE MAINLINE/SR 91 FROM MILEPOST 236 TO MILEPOST 309

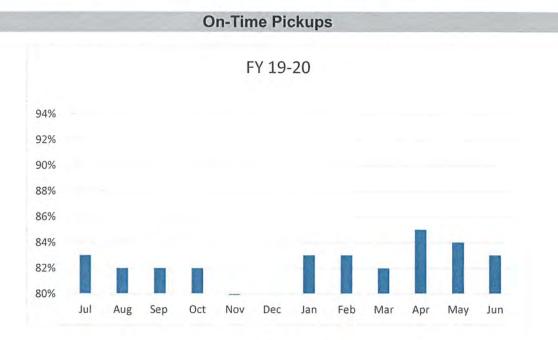
- Northbound and southbound Florida's Turnpike between Milepost 285 and Milepost 287 (south of the Leesburg Plaza)
  - Estimated Completion: Spring 2021
  - Contractor: Ranger Construction
  - Project Cost: \$17.5 million
  - **LANE CLOSURES:** Overnight single lane closures (10 PM to 6 AM) and Daytime shoulder closures (7 AM to 5 PM) through the weekdays.
  - PROJECT DESCRIPTION: The overall AET conversion scope includes: milling and resurfacing, minor widening, lighting, highway signing, guardrail, toll facilities, and other construction activities on the Northern Turnpike Mainline/SR 91 from south of Kissimmee Park Road (milepost 236) to I-75 (milepost 309) for 70 miles in Osceola, Orange, Lake and Sumter counties.

Lake County Connection Performance Measures as of August 24, 2020

Valid Complaints													Fiscal Year	Fiscal Year
Type	Jul	Aug	Sep	oct	Nov	Dec	Jan	Feb	Mar	Apr	May	Jun	2019-2020	2018-2019
Service	0	1	0	0	1	0	m	ы	2	0	0		13	<u>1</u> 1
Policy	0	0	0.	0	0	0	0	0	0	0	0	0	0	0
Vehicle	0	0	0	0	0	0	0	0	0	0	0	0	0	0
Other	0	0	0	0	0	0	0	0	0	0	0	0	0	0
Total	0	1	0	0	1	0	m	ы	2	0	0	-	13	<b>7</b> -1
<b>Total Trips Provided</b>	8,057	8,057 8,446	7,220	8,773	7,734	7,688 8,011	8,011	7,840	6,271	4,042	6,271	4,042	84,395	97,334
% of Complaints	0.0%	0.0%	0.0%	0.0%	0.0%		0.0% 0.0%	0.0%	0.0%	0.0%			0.0%	0.0%
Non Valid Complaints	0	1	m	m	m	•	7	0	0		0	-	14	15

Commendations														
CTC	0	0	1	0	0	0	0	0	0	1	0	0	2	8
Operator	Ъ	1	4	2	2	З	0	0	0		0		18	46
Contractors	0	0	0	0	0	0	0	0	0	0	0	0	0	0

### Lake County Connection On Time Performance as of August 24, 2020



### The Contract requirement for On-Time Performance is 95%

Jul-19	83%
Aug-19	82%
Sep-19	82%
Oct-19	82%
Nov-19	79%
Dec-19	80%
Jan-20	83%
Feb-20	83%
Mar-20	82%
Apr-20	85%
May-20	84%
Jun-20	83%

					Lake County C	onnection - Performa as of August 24, 2020	unty Connection - Performance Measures as of August 24, 2020	e Measures					
	- Put	Auc	Con	1 det	Month	ly Contract.	Lake	County Connection	6		10-00	these of	1.11
	\$ 188,067,00         \$           \$ 220,012.24         \$           \$ 45,588.09         \$	188,067.00 189,200.76 41,318.17	5         188,067.00         \$           \$         161,792.12         \$           \$         35,994.60         \$	188,067.00 251,220.62 31,127.12	\$ 188,067.00 \$ 220,972.84 \$ 41,413.30	14	1-0	188 224 36	Mar 188,067.00 \$ 179,673.54 \$ 31,651.73 \$	Apr 188,067.00 \$ 115,292.68 \$ 21,420.43 \$	May 188,067 123,897 19,084	June           \$ 188,067.00         \$           \$ 134,402.60         \$           \$ 23,163.84         \$	1 0tal 2,256,804.00 2,270,320.22 400,044.59
	51,7/2.95	50,577.92	55,225.82	36,887.82	48,916.20	\$ 45,357.23 \$ * *	53,310.94	54,534.72	38,089.36	38,911.76	\$ 43,912.70	46,518.90	564,016.32
COVID-19 Maint. Furloughed Emp.	• • • • •		5 5 1 1		69 69	69 69 1				30,319.84 \$	5,796.30	\$ 8,976.66 \$	45,092.80
due to COVID-19	*Due to a change i	n billing of the FD	T 5311 Grant, w	are not able to p	County	ant Match and th	county Contribution	amount at this		000000		20.401.0	25:00.00
Π	124,452.18	124,293.67	\$ 124,293.67	124,293.67	124,293.67		124,293.67	124,293.67	124,293.67	124,293.67			1,491,682.55
LX Fuel Cost LX Fuel Cost	\$ 27,489.66 \$	\$ 125,999.90 \$ 28,189.02 \$ 79,877.60	\$ 111,603.13         \$           \$ 24,240.25         \$           \$ 51,620,52         \$	24,508.03 67,000,80	\$ 31,063.82 5 \$ 31,063.82 5	5 120,430.17 5 5 28,045.89 5 6 80.087.01 6	5 120,484.65 \$ 5 30,063.86 \$ 75,680,50 \$	30,180.77 \$	28,823.24 \$	30,021.72 \$	5 114,886.20 5 26,135.12 98 450.00	\$ 126,374.82 \$ \$ 25,302.50 \$ \$ 57,500.00 \$	1,460,250.23 334,063.88 703 045 62
	0.000	004000	40.000		122.0F0,FF	Contract Am	1	visted Fived F	01.00.181	10.121,20		06:000'10	1 30,340.02
Paistey Budget Paistey Requested	\$ 1,666.66 \$ \$ 1,320.38 \$	\$ 1,666.66 \$ 1,628.88	\$         1,666.66         \$           \$         1,308.04         \$	1,488.63	\$         1,666.67         5           \$         1,905.48         5				1,666.67 \$	1,666.67 \$	5 1,666.67 1,597.15	\$         1,666.67         \$           \$         1,324.70         \$	20,000.01
					100 m 100	Trips to Veter	Veterans Clinics and Hospital	Hospitals					
Clemont	Jul	Aug	Sep 12	Oct	Nov		Jan	Feb	Mar	Apr	May	Jun	Total
Gainesville	2	2	0	9	2	2	5 4	4 4	2	<b>7</b>	0	-1	29
Orlando Summerfiled	132	114	110	113	121	120	113	89	116 6	100	122	105	1,355
Tavares	21	12	13	16	4 99	18	2 80	9	6	00	2	4	115
TOTAL	165	140	139	148	143	157	145	115	137	101	126	114	1,630
							Co-Pays						
	Jul	Aug	Sep	Oct	Nov	Dec	Paratransit Co-pays collected	cted Feb	Mar	Abr	Mav	Jun	Total
CTD	2,375.00	2,297.00	2,377.00		2,024.00	2,205.40	2,279.10	2,293.60	1,839.00	•		1,673.00	21,617.10
ADA	\$ 2,992.75	3,153.00	2,846.90	3,35	2,834.39	2,5/8.50	3,693.05 2,901.25	2,523.70	2,019.45 \$		s	\$ 1,223.90 \$ \$ 1,943.50 \$	26,116.74 27,879.65
Other TOTAL	8,078.75		\$ 7,680.90 \$	1	\$ 7,658.14	\$ 7,755.40 \$			5,183.90			\$ - \$ \$ 4,840.40 \$	8.00 75,621.49
CTD	3 304 00	1 00 279 2	3 413 00	00 100 5	2 173 00		Co-pays Expect	to Pay	2 750 00			00 220 5	00 664 66
FDOT	4,080.00	\$ 4,472.00	\$ 3,264.00	4,682.00	3,936.00	\$ 3,555.00 \$	\$ 3,810.00 \$	3,528.00 \$	2,115.00 \$			1,742.00	35,184.00
ADA		4,420.00	69 6	4,378.00	20.00		4,392.00	3,848.00				\$ 3,878.00 \$	38,162.00
TOTAL	11,690.00	\$ 12,165.00	10,658.00	12,407.00	11,629.00	11,325.00	5 11,546.00 \$	10,845.00 \$	5,865.00 \$			8,686.00	106,816.00
DIFF. SHORTAGE	\$ 3,611.25	3,431.00	\$ 3,611.25 \$ 3,431.00 \$ 2,977.10 \$ 3,266.25 \$	3,266.25	3,970.86	\$ 3,569.60 \$	\$ 2,672.60 \$	3,169.15 \$	681.10 \$			\$ 3,845.60 \$	31,194.51
	"Due to COVID-15	9, no fare's (co-p.	ays) were collecter	d in April or May	2020.		No Shows						
	Jul	Aug	Sep	Oct	Nov	Dec	Jan	Feb	Mar	Apr	May	Jun	Total
# No Shows	220	253	226	257	280	309	315	292	338	139	126	185	2,940
Suspensions	0	0	0	0	0	0	0	0	0	0	00	0	0
						Hards	Hardship Åpplications	S					
	Jul	Aug	Sep	Oct	Nov	Dec	Jan	Feb	Mar	Apr	May	Jun	Total
Approved	4 0	18	6	<b>6</b> C	4	+ 0	o c	13	9	ω,	m +	9 +	88
necilied	7	2	- 0	0	0	0	0	6	12			L	RZ.

## Lake County Connection Accident Report FY 19-20

Month / Year	Person Only	Vehicle Only	Person and Vehicle
July-19	1	2	
August-19		3	
September-19			
October-19		1	
November-19		3	
December-19		3	
January-20		2	
February-20		1	
March-20			
April-20			
May-20		1	······································
June-20	1	2	
Total	2	18	· 0

### Preventable Accidents

### **Non Preventable Accidents**

Month / Year	Person Only	Vehicle Only	Person and Vehicle
July-19		1	
August-19	1		· · · · · · · · · · · · · · · · · · ·
September-19	1		
October-19		2	
November-19	2	1	
December-19		1	
January-20	. 1		
February-20			
March-20		1	
April-20	1		
May-20	1		
June-20	1		
Total	8	6	0

### LAKE COUNTY COMMUNITY TRANSPORTATION COORDINATOR

				May 1, 20	19 through	April 30, 2	020						
TRIPS	JUL	AUG	SEP	OCT	NOV	DEC	JAN	FEB	MAR	APR	MAY	JUN	TOTAL
Total Reservations	9,325	9,710	8,373	10,114	9,054	9,005	9,464	9,270	7,740	4,762	5,091	5,581	97,489
Passenger Cancellations	(985)	(946)	(855)	(1,084)	(1,040)	(1,008)	(1,138)	(1,138)	(1,131)	(581)	(602)	(688)	(11,196)
Passenger No Shows	(283)	(318)	(298)	(257)	(280)	(309)	(315)	(292)	(338)	(139)	(126)	(185)	(3,140)
TOTAL COMPLETED TRIPS	8,057	8,446	7,220	8,773	7,734	7,688	8,011	7,840	6,271	4,042	4,363	4,708	83,153

NO SHOWS BY FUNDING	JUL	AUG	SEP	ОСТ	NOV	DEC	JAN	FEB	MAR	APR	MAY	JUN	TOTAL
ADA	91	116	95	91	105	132	113	77	88	50	54	90	1,102
CTD	105	111	91	87	81	88	68	99	100	63	41	59	993
Med Waiver	11	4	5	8	5	6	15	10	7	1			72
Med Waiver - CDC Plus	-		49	-		1.41	2	1.4	4	-	-4		55
MFCS (Meal Sites)	39	52	28	40	32	44	46	38	31		-	141	350
FDOT 5311	37	35	30	31	57	39	71	68	108	25	31	36	568
Other		1.200			-	÷				-			-
TOTAL	283	318	298	257	280	309	315	292	338	139	126	185	3,140

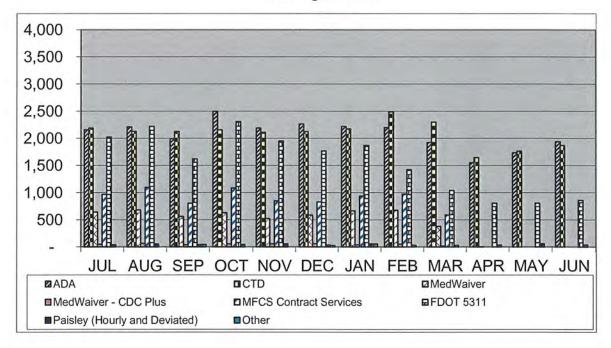
FUNDING SOURCE	JUL	AUG	SEP	OCT	NOV	DEC	JAN	FEB	MAR	APR	MAY	JUN	TOTAL
ADA	2,155	2,210	1,991	2,496	2,189	2,263	2,219	2,197	1,924	1,550	1,733	1,939	24,866
CTD	2,187	2,127	2,124	2,157	2,110	2,123	2.174	2,487	2,299	1,645	1,765	1,871	25,069
MedWaiver	640	678	560	630	522	584	663	675	377	4		-	5,333
MedWaiver - CDC Plus	46	64	37	57	58	60	39	52	16			-	429
MFCS Contract Services	967	1,097	804	1,083	849	828	935	972	587		10		8,122
FDOT 5311	2,024	2,218	1,618	2,306	1,950	1,767	1,870	1,424	1,040	807	807	860	18,691
Paisley (Hourly and Deviated)	38	52	42	44	.56	36	56	33	28	36	58	38	517
Other			44			27	55	- K 1	- A-1				126
TOTAL ACTUAL COUNTY TRIPS	8,057	8,446	7,220	8,773	7,734	7,688	8,011	7,840	6,271	4,042	4,363	4,708	83,153

PASSENGER TYPES	JUL	AUG	SEP	ОСТ	NOV	DEC	JAN	FEB	MAR	APR	MAY	JUN	TOTAL
Elderly - Low Income	2,149	2,095	1,759	1,058	1,852	1,743	1,841	1,787	1,419	944	1,001	1,176	18,824
Elderly - Disabled	391	529	443	563	510	611	562	622	609	632	628	623	6,723
Elderly - Low Income & Disabled	588	606	535	359	533	518	505	536	359	212	275	282	5,308
Elderly - Other	1,809	1,992	1,692	1,307	1,780	1,724	1,749	1,705	1,404	836	836	924	17,758
Children - Low Income				-			4		1.14.1			-	
Children - Disabled		÷	17	20	13	13	16	18	6			-	103
Children - Low Income & Disabled			1.0	-	(A.			-		-		-	1
Children - Other			1	12	2	2							17
Other - Low Income	1,101	1,149	907	2,141	878	843	963	914	706	426	491	560	11,079
Other Disabled	526	522	458	508	514	563	595	599	514	254	301	315	5,669
Other Low Income & Disabled	359	362	325	657	329	394	415	403	271	167	187	179	4,048
Other Other	1,134	1,191	1,083	2,148	1,323	1,277	1,365	1,256	983	571	644	649	13,624
TOTAL	8,057	8,446	7,220	8,773	7,734	7,688	8,011	7,840	6,271	4,042	4,363	4,708	83,153

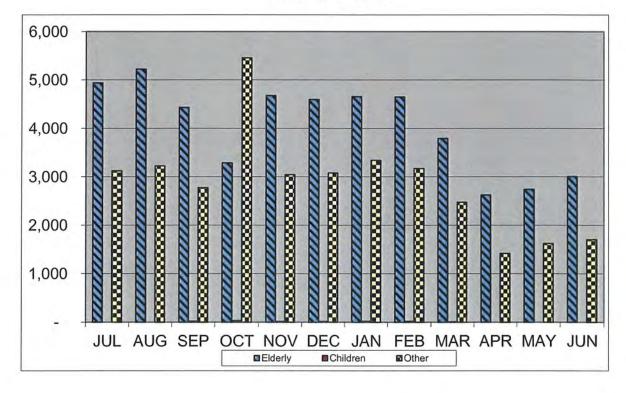
TRIP PURPOSE	JUL	AUG	SEP	OCT	NOV	DEC	JAN	FEB	MAR	APR	MAY	JUN	TOTAL
MEDICAL	4,788	4,682	4,068	4,814	4,541	4,375	4,371	4,167	3,839	3,350	3,504	3,687	50,186
EMPLOYMENT	548	708	622	820	659	642	742	745	607	314	364	458	7,229
EDUCATION/TRAINING	987	1,093	963	1,245	927	972	1,094	1,171	670	72	102	126	9,422
NUTRITIONAL	1,107	1,343	1,008	1,323	1,109	1,080	1,097	1,155	832	239	244	281	10,818
OTHER	627	620	559	571	498	619	707	602	323	67	149	156	5,498
TOTAL	8,057	8,446	7,220	8,773	7,734	7,688	8,011	7,840	6,271	4,042	4,363	4,708	83,153

OTHER DATA	JUL	AUG	SEP	ОСТ	NOV	DEC	JAN	FEB	MAR	APR	MAY	JUN	TOTAL
Unduplicated Trips	597	607	629	635	618	623	624	588	519	282	342	356	6,420
Unmet Trip Requests		-	4		1.1	4		(m)					
Number of Roadcalls	11	5	3	2	5	6	3	3	1	2	2	÷	43
Total Vehicle Revenue Miles	87,862	92,285	78,782	93,451	81,516	80,054	82,520	80,039	66,759	46,569	50,426	56,752	897,015
Total Vehicle Miles	110,497	113,555	96,056	113,407	98,924	97,023	98,893	96,151	81,265	60,670	62,983	69,490	1,098,914
Number of Accidents	4	4		3	6	4	3	1	1	1	2	4	33
Number of Vehicles	41	41	41	41	41	41	41	45	45	45	45	45	35
Number of Ambulatory Trips	5,438	5,679	4,874	6,050	5,142	5,154	5,564	5,483	4,121	2,206	2,383	2,663	54,757
Number of Wheelchair Trips	2,581	2,715	2,304	2,679	2,436	2,498	2,391	2,324	2,122	1,800	1,922	2,007	27,779
Number of Stretcher Trips				-				14.5			A		- 2
Number of Full-time Drivers	30	30	30	26	24	22	25	23	25	22	22	26	27
Number of Driver Hours	7,131	6,056	5,953	6,911	6,140	6,156	6,178	6,025	5,256	4,535	4,583	4,734	69,657
Number of Reservationists	3	3	3	2	2	3	3	3	3	3	3	3	3
Number of Dispatchers	3	3	3	2	2	2	2	3	3	3	3	3	3
Number of Schedulers	1	1	1	1	1	1	1	1	1	1	1	1	1
Number of Maintenance Personnel	5	5	5	6	6	6	6	6	6	6	6	5	5
Number of Operations	5	5	6	6	6	6	6	. 6	6	6	6	6	6
Number of Administration Support	1	1	1	1	1	1	1	1	1	1	1	1	1
Number of Management	4	5	5	5	5	5	5	5	5	5	5	5	5
Number of Escorts	1,919	1,933	1,639	1,941	1,813	1,877	1,820	1,869	1,528	1,361	1,456	1,520	20,676

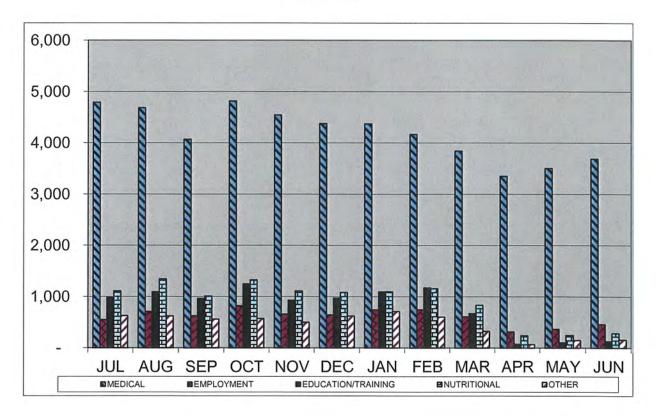
### Community Transportation Coordinator Monthly Report FY 18-19 Funding Source



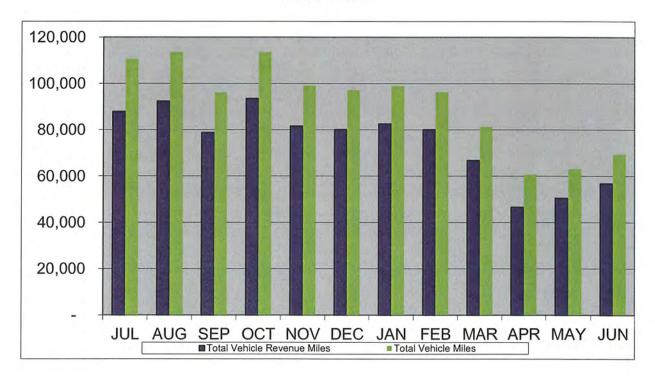
### **Passenger Types**



### Community Transportation Coordinator Monthly Report FY 18-19 Trip Purposes



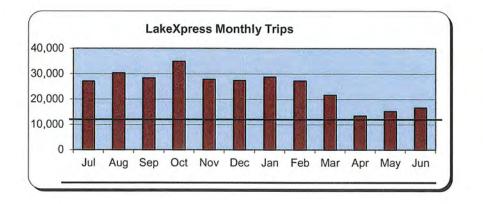
### **Vehicle Miles**

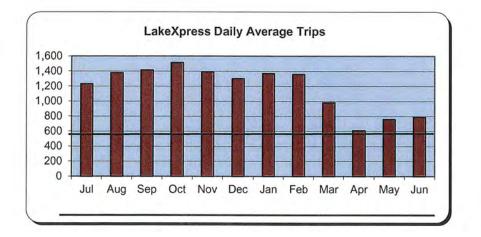


# LakeXpress Daily Averages for FY 19-20

MONTH	TOTAL TRIPS	DAILY TRIP AVERAGE	FARE BOX
Jul-19	27,038	1,229.00	\$ 10,586.87
Aug-19	30,308	1,377.64	\$ 11,543.17
Sep-19	28,284	1,414.20	\$ 10,321.18
Oct-19	34,842	1,514.87	\$ 11,813.36
Nov-19	27,759	1,388.00	\$ 10,875.72
Dec-19	27,318	1,301.00	\$ 10,640.72
Jan-20	28,733	1,368.24	\$ 11,646.00
Feb-20	27,185	1,359.25	\$ 10,490.59
Mar-20	21,553	979.68	\$ 7,840.15
Apr-20	13,396	608.91	\$ -
May-20	15,178	758.90	\$ Text
Jun-20	16,546	787.90	\$ 8,392.14
Total	298,140	1,415.31	\$ 104,149.90

### LakeXpress Monthly Reports for FY 19-20





# LAKE COUNTY TRANSIT MANAGEMENT DENIED / UNMET TRIPS FY 19-20

Trip Date	Client Nam	Trip Purpose	Reason Trip was Denied	Date Trip was Denied	
No trips have been denied.				· · · · · · · · · · · · · · · · · · ·	
	· · · · · · · · · · · · · · · · · · ·				
		inter a sure			
			-		
			an a		
		L			
	والمحافظة والمحافظ				
	-	14 mar 14 mar 14 mar 1 mar 14 mar			

•

### Lake County Transit Report Comparison Summary for June 2019 and June 2020

Description	Jun-19	Jun-20
Completed Trips	7,815	4,708
Total Vehicle Miles	102,421	69,490
Total Revenue Vehicle Miles	83,131	56,752
Total Revenue Hours	5,886	4,076
Vehicles Operated in Maximum Service	26	26
Accidents/Incidents (Preventative and Non-Preventative)	1-Preventative; 2-Non-Preventative	3-Preventative; 1-Non-Preventative
On Time Performance - Standard 95%	85%	83%
Call Hold Times	Average hold time is 1.26 minutes	Average hold time is 1.40 minutes
Invoice Amount	\$220,421.25	\$205,410.04
Cost per mile	\$2.15	\$3.62
Cost per trip	\$28.21	\$43.63
Compliments	7	1
Complaints	1-Valid	1-Valid Complaints