

### Transportation Improvement Program

FISCAL YEARS 2008/09-2012/13

Approved – May 28, 2008 Amended – August 27, 2008 Amended – September 24, 2008 Amended – February 25, 2009

Prepared by the
Lake~Sumter Metropolitan Planning Organization
1616 South 14th Street
Leesburg, FL 34748

This report was financed in part by the Federal Highway Administration, Federal Transit Administration,
Florida Department of Transportation and local participating governments.

### LAKE-SUMTER METROPOLITAN PLANNING ORGANIZATION TRANSPORTATION IMPROVEMENT PROGRAM (TIP) FISCAL YEARS 2008/09 - 2012/13

### **TABLE OF CONTENTS**

	PAGE #
RESOLUTIONS	
2009-5 with Exhibit A, Federal Economic Stimulus List of Projects 2008-25	1- 7-
2008-19 with Exhibit A, FDOT Transmittal and Comments dated July 29, 2008 2008-16	9-1 14-1
MEMBERS LIST	1
PURPOSE	1'
FINANCIAL PLAN	1'
PROJECT SELECTION	1
CONSISTENCY WITH OTHER PLANS	1
PROJECT PRIORITY STATEMENT	1
IMPLEMENTED PROJECTS	1
PUBLIC INVOLVEMENT	1
CERTIFICATION	1
SUMMARY OF SIGNIFICANT PROJECTS	2
ABBREVIATIONS AND ACRONYMS	21-2
2008/09-2012/13 WORK PROGRAM	25-3
LAKE COUNTY 2008-2012 TRANSPORTATION CONSTRUCTION PROGRAM	APPENDIX A
SUMTER COUNTY 2007-2011 CAPITAL IMPROVEMENTS PROGRAM	APPENDIX I

### LAKE~SUMTER METROPOLITAN PLANNING ORGANIZATION

### RESOLUTION 2009 - 5

RESOLUTION OF THE LAKE~SUMTER METROPOLITAN PLANNING ORGANIZATION (MPO) AMENDING THE FY 2008/09 – 2012/13 TRANSPORTATION IMPROVEMENT PROGRAM (TIP) ADDING PROJECTS TO BE FUNDED THROUGH THE FEDERAL ECONOMIC STIMULUS / ECONOMIC RECOVERY ACT AND AUTHORIZING TRANSMITTAL OF THE AMENDMENTS TO APPROPRIATE AGENCIES

WHEREAS, the Lake~Sumter Metropolitan Planning Organization (MPO) is the duly designated and constituted body responsible for carrying out the urban transportation planning and programming process for Lake-Sumter Planning Area; and

WHEREAS, Florida Statutes 339.175; 23 U.S.C. 134; and 49 U.S.C. require that the urbanized area, as a condition to receipt of federal capital or operating assistance, has a continuing, cooperative, and comprehensive transportation planning process that results in plans and programs consistent with comprehensively planned development of the urbanized area; and

WHEREAS, 23 C.F.R 450.114 provides that the Lake~Sumter MPO shall annually endorse the plans and programs required by 23 C.F.R. 450.114 through 450.118, among which is the Transportation Improvement Program (TIP); and

WHEREAS, on May 28, 2008, the Lake~Sumter MPO adopted the FY 2008/09 - 2012/13 TIP based on funded projects in the Florida Department of Transportation (FDOT) five-year Work Program; and

WHEREAS, on August 27, 2008, the Lake~Sumter MPO amended the FY 2008/09 - 2012/13 TIP to account for refined financial information from FDOT; and

WHEREAS, on September 24, 2008, the Lake~Sumter MPO amended the FY 2008/09 – 2012/13 TIP by adding as an Appendix Lake County's FY 2008/09-2012/13 Transportation Construction Program and Sumter County's FY 2008/09-2012/13 Capitol Improvement Plan; and

WHEREAS, the Congress of the United States has passed and President Barack Obama has signed the Federal Economic Stimulus / Economic Recovery Act, providing federal funding to states and local governments for shovel-ready federalized projects including transportation projects; and

WHEREAS, the federal act apportions federal transportation dollars to the State of Florida to be dispersed to state and local projects through the MPO process; and

WHEREAS, transportation projects funded through the federal act must be included in the affected MPO's Transportation Improvement Program (TIP).

### NOW, THEREFORE, BE IT RESOLVED by the Lake~Sumter MPO that the:

- FY 2008/09-2012/13 TIP is amended to add the list of projects contained in Exhibit A attached to this resolution.
- 2. The Chairman of the Lake~Sumter MPO is hereby authorized and directed to submit the amended FY 2008/09 2012/13 TIP to the:
  - a. Federal Transit Administration (FTA);
  - b. State, Regional, and Areawide A-95 Clearinghouses;
  - Federal Highway Administration (FHWA) through the Florida Department of Transportation (FDOT);
  - d. Federal Aviation Administration (FAA);
  - e. Environmental Protection Agency (EPA);
  - f. Department of Community Affairs (DCA);
  - g. Florida Energy Office; and
  - h. Members of Legislature representing the Lake-Sumter MPO.

DULY PASSED AND ADOPTED this 25 day of February , 2009.

Lake~Sumter Metropolitan Planning Organization

Ray Goodgame, Chairman

This /27th day of (February, 2009

Approved as to Form and Legality:

Sanford A. Minkoff, Attorney



RANK	DESCRIPTION	REQUESTED FUNDING PHASE	COST ESTIMATE	COUNTY	NOTES
1	SR 50, FROM E OF GRAND HWY TO W OF HANCOCK RD	DESIGN BUILD	\$10,995,000	LAKE	STATE ROAD; FM NO. 238429-7
2	SR 25 (US 27), FROM 1000' N OF LAKE LOUISA RD TO N OF CLUSTER OAK DR	DESIGN BUILD	\$41,312,416	LAKE	STATE ROAD; STRATEGIC INTERMODAL SYSTEM (SIS); FM NO. 238423-1
3	SR 25 (US 27), FROM BOGGY MARSH RD TO LAKE LOUISA RD	DESIGN BUILD	\$60,445,638	LAKE	STATE ROAD; STRATEGIC INTERMODAL SYSTEM (SIS); FM NO. 238422-1
4	SR 35 (US 301), FROM N OF CR 232 TO N OF NE 110TH RD	CONSTRUCTION, CEI	\$23,140,000	SUMTER	STATE ROAD; FM NO. 411257-3
5	FLORIDA TURNPIKE, LEESBURG MAINLINE TOLL PLAZA, OPEN ROAD TOLLING "LITE"	DESIGN BUILD	\$12,400,000	LAKE	STATE ROAD; STRATEGIC INTERMODAL SYSTEM (SIS); TOLL FACILITY
6	FLORIDA CENTRAL RAILROAD, BRIDGE OVER DORA CANAL, SW OF MARINA LN, TAVARES	DESIGN BUILD	\$1,320,000	LAKE	RAIL; BRIDGE REPLACEMENT; SEE ATTACHMENT FOR DETAIL
7	FLORIDA CENTRAL RAILROAD, CONTINUOUS WELD, PLYMOUTH TO EUSTIS	CONSTRUCTION	\$13,200,000	LAKE	RAIL; CONTINUOUS WELD; SEE ATTACHMENT FOR DETAIL
8	FLORIDA CENTRAL RAILROAD, AT-GRADE RAILROAD CROSSINGS, AT RUBY ST, SINCLAIR AVE, JOANNA AVE, AND OTHER DOWNTOWN CROSSINGS, TAVARES	DESIGN BUILD	\$1,100,000	LAKE	RAIL; SEE ATTACHMENT FOR DETAIL
9	PICCIOLA ROAD BRIDGE, W OF MULHOLLAND DR, FRUITLAND PARK	CONSTRUCTION	\$3,200,000	LAKE	LOCAL ROAD; BRIDGE
10	LOIS DRIVE BRIDGE, W OF TAMMI DR, TAVARES	CONSTRUCTION	\$2,600,000	LAKE	LOCAL ROAD; BRIDGE
11	LAKESHORE DRIVE BRIDGE, W OF HAMMOCK RIDGE RD, CLERMONT	CONSTRUCTION	\$2,800,000	LAKE	LOCAL ROAD; BRIDGE
12	C-476W, FROM HERNANDO COUNTY LINE TO SW 22 WY	DESIGN BUILD	\$3,029,000	SUMTER	LOCAL ROAD; RESURFACING; FEDERAL AID ELIGIBLE; FM NO. 424353-1-58-01



RANK	DESCRIPTION	REQUESTED FUNDING PHASE	COST ESTIMATE	COUNTY	NOTES
13	C-48E, FROM SR 471 TO E OF OSCEOLA AVE	DESIGN BUILD	\$1,683,000	SUMTER	LOCAL ROAD; RESURFACING; FEDERAL AID ELIGIBLE; FM NO. 424352-1-58-01
14	LAKESHORE DR, FROM PRESTON COVE RD TO KINGFISHER DR	CONSTRUCTION	\$19,029.39	LAKE	LOCAL ROAD; RESURFACING; FEDERAL AID ELIGIBLE
15	CR 466A (MILLER STREET), FROM CUTOFF RD TO US 27/441	CONSTRUCTION	\$177,436.44	LAKE	LOCAL ROAD; RESURFACING; FEDERAL AID ELIGIBLE
16	CR 19A, FROM DODSON CUTOFF TO AZALEA DR	CONSTRUCTION	\$18,836.94	LAKE	LOCAL ROAD; RESURFACING; FEDERAL AID ELIGIBLE
17	CR 448, FROM LAKE INDUSTRIAL BLVD TO GRAND OAK LN	CONSTRUCTION	\$264,416.94	LAKE	LOCAL ROAD; RESURFACING; FEDERAL AID ELIGIBLE
18	CR 42, FROM HOLMES VIEW DR TO W FOURTH ST	CONSTRUCTION	\$782,622.82	LAKE	LOCAL ROAD; RESURFACING; FEDERAL AID ELIGIBLE
19	EAGLES NEST RD, FROM US 27/441 TO RIDGE RD	CONSTRUCTION	\$241,164.82	LAKE	LOCAL ROAD; RESURFACING; FEDERAL AID ELIGIBLE
20	GOOSE PRAIRIE RD, FROM EMERALDA ISLAND RD TO CR 452	CONSTRUCTION	\$204,560.92	LAKE	LOCAL ROAD; RESURFACING; FEDERAL AID ELIGIBLE
21	LAKE GRIFFIN RD, LEMON ST TO GRAYS AIRPORT RD	CONSTRUCTION	\$266,528.34	LAKE	LOCAL ROAD; RESURFACING; FEDERAL AID ELIGIBLE
22	CR 455, FROM SR 19 TO CR 561	CONSTRUCTION	\$428,213.39	LAKE	LOCAL ROAD; RESURFACING; FEDERAL AID ELIGIBLE
23	CR 474, FROM SR 33 TO US 27	CONSTRUCTION	\$2,865,742.72	LAKE	LOCAL ROAD; RESURFACING; FEDERAL AID ELIGIBLE
24	CR 48, FROM CR 33 TO COUNTY LINE (END OF MAINTENANCE)	CONSTRUCTION	\$716,418.76	LAKE	LOCAL ROAD; RESURFACING; FEDERAL AID ELIGIBLE
25	SLEEPY HOLLOW RD, FROM SUNNY SIDE DR TO PARK HILL AVE	CONSTRUCTION	\$41,911.92	LAKE	LOCAL ROAD; RESURFACING; FEDERAL AID ELIGIBLE



RANK	DESCRIPTION	REQUESTED FUNDING PHASE	COST ESTIMATE	COUNTY	NOTES
26	CR 44, FROM SHADY ACRES RD TO E TREASURE ISLAND AVE	CONSTRUCTION	\$229,121.96	LAKE	LOCAL ROAD; RESURFACING; FEDERAL AID ELIGIBLE
27	CR 452, FROM BOB WHITE TO S EM-EN-EL GROVE	CONSTRUCTION	\$5,372.08	LAKE	LOCAL ROAD; RESURFACING; FEDERAL AID ELIGIBLE
28	TAVARES MARINA/SEAPLANE BASIN, WOOTON PARK (LAKE DORA)	CONSTRUCTION	\$250,000	LAKE	AIRPORT; FUEL STATION; SEE ATTACHMENT FOR DETAIL
29	UMATILLA MUNICIPAL AIRPORT, FIRE LINES/FIRE PROTECTION	CONSTRUCTION	\$450,000	LAKE	AIRPORT
30	LAKE PANASOFFKEE PEDESTRIAN TRAIL, C-470 FROM CR 459 TO CR 485 & CR 459 FROM C-470 TO LAKE PANASOFFKEE REC CENTER & CR 485 FROM C-470 TO LAKE PANASOFFKEE ELEMENTARY SCHOOL	DESIGN BUILD	\$675,000	SUMTER	BICYCLE PEDESTRIAN; SAFE ROUTES TO SCHOOL
31	BUSHNELL MULTIMODAL, SIDEWALKS, BIKE PATHS, DOWNTOWN BUSHNELL	CONSTRUCTION	\$2,684,110	SUMTER	BICYCLE PEDESTRIAN; SEE ATTACHMENTS FOR DETAIL
32	SUMTER COUNTY, C-ROAD RESTRIPING	CONSTRUCTION	\$3,300,000	SUMTER	LOCAL ROAD; FEDERAL AID ELIGIBLE
33	DOWNTOWN EUSTIS STORMWATER - SR 19 (BAY ST & GROVE ST) AND E ORANGE AVE	CONSTRUCTION	\$1,259,574	LAKE	STORMWATER
34	PARATRANSIT VEHICLES	CAPITAL	\$1,190,000	LAKE	TRANSIT; 14 VEHICLES; 5311 ARRA
35	PARATRANSIT - MAINTENANCE FACILITY LEASE	O & M	\$120,000	LAKE	TRANSIT; MAINTENANCE; 5307
36	VAN POOL VEHICLES	CAPITAL	\$300,000	LAKE	TRANSIT; 10 VEHICLES; 5307



RANK	DESCRIPTION	TION REQUESTED FUNDING COST PHASE ESTIM		COUNTY	NOTES
37	VAN POOL - MAINTENANCE	O & M	\$249,000	LAKE	TRANSIT; MAINTENANCE; 5307
38	TRANSIT VEHICLES (LAKEXPRESS)	S (LAKEXPRESS) CAPITAL \$840,000 LAKE		LAKE	TRANSIT; 3 VEHICLES; 5307
39	TRANSIT SHELTERS (LAKEXPRESS)	NSIT SHELTERS (LAKEXPRESS) CAPITAL \$200,000 LAKE		LAKE	TRANSIT; 10 SHELTERS; 5307
40	TRANSIT FAREBOXES (LAKEXPRESS)	CAPITAL	\$150,000	LAKE	TRANSIT; 10 FAREBOXES
41	TRANSIT MDT, AVL, APC, SOFTWARE (LAKEXPRESS)	CAPITAL	\$362,942	LAKE	TRANSIT

### LAKE-SUMTER METROPOLITAN PLANNING ORGANIZATION

### RESOLUTION 2008 - 25

RESOLUTION OF THE LAKE-SUMITER METROPOLITAN PLANNING ORGANIZATION (MPO) AMENDING THE FY 2008/09 - 2012/13 TRANSPORTATION IMPROVEMENT PROGRAM (TIP) ADDING AS AN APPENDIX LAKE COUNTY'S NEWLY ADOPTED FY 2008/09-2012/13 TRANSPORTATION CONSTRUCTION PROGRAM (TCP) AND SUMITER COUNTY'S NEWLY ADOPTED FY 2008/09-2012/13 CAPITOL IMPROVEMENT PLAN (CIP)

WHEREAS, the Lake Sunter Metropolitan Planning Organization (MPO) is the duly designated and constituted body responsible for carrying out the urban transportation planning and programming process for Lake Sumter Planning Area and

WHEREAS, Florida Statutes 339,175; 23 U.S.C. 134; and 49 U.S.C. require that the arbanized area, as a condition to receipt of federal capital or operating assistance, has a continuing cooperative, and comprehensive transportation planning process that results in plans and programs consistent with comprehensively planned development of the urbanized area; and

WHEREAS, 23 C.F.R 450.114 provides that the Lake-Sunter MPO shall annually endorse the plans and programs required by 23 C.F.R. 450.114 through 450.118, among which is the Transportation Improvement Program (TIP); and

WHEREAS, on May 28, 2008, the Fake Suniter MPO adopted the FY 2008-09 - 2012/13 FIP based on funded projects in the Florida Department of Transportation (FDO?) five-year Work Program; and

WHEREAS, the Take County Board of County Commissioner adopted August 19, 2008, the IY 2008/09/2012/13 Transportation Construction Program as a five-year strategic planning document of finding committed transportation projects and phases; and

WHEREAS, the Sumter County Board of County Commissioner adopted September 23, 2008, the UY 2008 09 2012 13 Capital Improvement Plan as a five-year strategic planning document of finding-committed transportation projects and phases.

### NOW, THEREFORE, BE IT RESOLVED by the fake. Sumter MPO that the:

- FY 2008/09-2012 13 TIP is amended to add Take County's 2008/09-2012/13.
   Transportation Construction Program as an appendix.
- FY 2008/09-2012 13 FIP is amended to add Sunter County's 2008/09-2012 13 Capitol Improvement Plan as an appendix.
- The Chairman of the Lake, Sumter MPO is hereby authorized and directed to submit the amended FY (2008-09) (2012) 13. TIP to the:

- Federal Transit Administration (FTA);
- State, Regional, and Argawide A-95 Clearinghouses;
- Federal Highway Administration (FHWA) through the Florida Department of Transportation (FDOT);
- d. Federal Aviation Administration (FAA);
- e. Environmental Protection Agency (EPA):
- Department of Community Affairs (DCA);
- 2. Florida Energy Office; and
- Members of Legislature representing the Lake-Sumter MPO.

DULY PASSED AND ADOPTED This 24 Holay of Septender . 2008.

Lake Sunter Metropolitan Planning Organization

FCP Welton G Cadwell, Chairman

Approved as to Form and Legality:

Sanford A. Minkoff, Attorney

C GT

### EAKE-SUMTER METROPOLITAN PLANNING ORGANIZATION

### RESOLUTION 2008 - 19

RESOLUTION OF THE LAKE~SUMTER METROPOLITAN PLANNING ORGANIZATION (MPO) AMENDING THE FY 2008/09 = 2012/13 TRANSPORTATION IMPROVEMENT PROGRAM (TIP) TO ACCOUNT FOR REFINED FINANCIAL INFORMATION FROM THE FLORIDA DEPARTMENT OF TRANSPORTATION AS LISTED ON EXHIBIT A ATTACHED HERETO AND MADE A PART HEREOF

WHEREAS, the Lake Sumter Metropolitan Planning Organization (MPO) is the duly designated and constituted body responsible for carrying out the urban transportation planning and programming process for Lake Sunter Planning Area; and

WHEREAS, Florida Statutes 339,175; 23 U.S.U. 134, and 49 U.S.C. require that the urbanized area, as a condition to receipt of federal capital or operating assistance, has a continuing cooperative, and comprehensive transportation planning process that results in plans and programs consistent with comprehensively planned development of the urbanized area; and

WHEREAS, 23 C.F.R 450.114 provides that the Eake-Sumter MPO shall annually endorse the plans and programs required by 23 C.F.R. 450.114 through 450.118, among which is the Transportation Improvement Program (TIP); and

WHEREAS, on May 28, 2008, the Lake-Summer MPO adopted the LY 2008 (69 - 26) 2/13. TIP based on funded projects in the Florida Department of Transportation (FDOT) Eve-year Work Program; and

WHEREAS, FDOT has provided refined financial information necessitating amendments to the MPO's FY 2008 (9) - 2012.13 TIP regarding the attached Exhibit A.

### NOW, THEREFORE, BE IT RESOLVED by the Take. Sumter MPO that the:

- FY 2008 09 2012 T3 TIP is amended to adjust federal financial information listed in attached Exhibit A.
- The Chairman of the Take: Sumter MPO is hereby authorized and directed to submit the amended FY 2008/09 | 2012/13 TIP to the:
  - Foderal Transit Administration (FTA);
  - b. State, Regional, and Areawide A-95 Clearinghouses:
  - federal Highway Administration (FHWA) through the Florida Department of Transportation (FDOT);
  - d. Federal Aviation Administration (FAA);
  - Environmental Protection Agency (4:PA);
  - Department of Community Affairs (DCA);
  - g. Horida Energy Office; and
  - Members of Legislature representing the Lake-Sumter MPO.

# DULY PASSED AND ADOPTED this 27 Holay of Daggert . . 2008

Lake, Sumter Metropolitan Planning Organization

Welton G. Cadwell, Chairman

Approved as to Form and Legality:

Sauford A. Minkoff, Attorney





### Florida Department of Transportation

CHARLE CIOST GOVERNOR July 29, 2008 in the State (all the State Control of the State State

STEPRANIE CROPETOUSOS SECRETARY

Mr. T.J. Fish, Executive Director Lake-Sumter MPO 1616 South 14<sup>th</sup> Street Tayares, FL 34748

Dear Mr. Fish:

270041 ...... 1 1201

RE: Lake-Sumter Metropolitan Planning Organization (L-SMPO)

Transportation Improvement Program (TIP), FY2008/2009 to FY20012/2013

Transmittal and Comments Letter

We have received and reviewed the L-SMPO TIP for Fiscal Year 2009 to Fiscal Year 2013 as adopted by your Board on May 28, 2008 (transmitted in early July). Via this letter, we are forwarding the required copies to various State and Federal recipients, as well as providing comments on needed revisions. Many of the revisions are a result of funding changes between the District Tentative Work Program (provided to you in March), as compared to what now appears in the District 5 Adopted Work Program. Also included in these comments are numerous changes resulting from FY 2008 project funding, which is now rolling forward into the new fiscal year.

Also, I have already supplied you with a hard copy of the new FDOT FY 09 thru 13 Adopted Work Program, which can be referred to in verifying the specifies for these changes. Please revise your TIP document accordingly, and schedule the approval of the amendment by a voice vote of the MPO Board, as soon as possible

TIP		•
PAGE#	FM #	AMEND TO ADD, DELETE, OR CHANGE AMOUNTS
Pg 13	238422-1	Add 98k, Pt. and 829k, ROW in FY 08/09 (Fed.)
Pg 13	238394-2	Add 8.034k, ROW in FY 08/09 and 9.572, CST in FY 09/10 (Fed.)
Pg 13	238394-3	Add 460k, in 08/09, 120k in 09/10, 2,914k in 10/11, 9,869 in 11/12
		and 9.036k in 12/13 - All in ROW Phase, and State Funding
Pg 13	238395-4	Add 508k, ROW (Fed.) and Delete 39k, ROW (State) both in 08/09
. :		Also add 7,273k, ROW (State) in 69/10.
Pg 13	238395-5	Change 10,259k to 13,953k, ROW in 08/09 (State) Delete 139k
Pg 13	238429-3	Change 7,551k to 15,145k, ROW (State) in 08/09 and
		Change 6151k to 11,178k, ROW (State) in 09/10.
Pg 13	238429-4	Change to 2272k, ROW and 40,221k CST in 08/09 and add 1,601k,
		CST in 10/11 (State)
Pg 13	411257-4	. Change 3,992k, to 7,824k, ROW (Fed.) in 08/09
Pg 13	424381-1	Delete 7,500k SR 50 TRIP "Reserve" from TIP (State)
)	<del>_</del>	· · · · · · · · · · · · · · · · · · ·

Pg l≉	417380-1	: Add 45k, PE in 08/09 (Fed.)
Pg )4	419561-1	Add 308k, CST in 08/09 (Fed.)
Pg 15	419591-1	Add 4,229k, CST in 08/09 (Fed.)
Pg 15	417176-1	Reduce CST from 2.985k to 2,685k, CST in 08/09 (State)
Pg 15	424353-1	Change 740k to 1,215k, CST in 10/11 (State)
Pg 16	421773-1	Reduce CST from 832k to 417k in 08/09 (State)
Pg 17	424444-1	Add Leesburg/Wildwood Trail - 264k, PE in 08/09 (Fed.)
Pg 16	422162-1	Add I-75 Guardrail (Roll-Forwad) 1.168k CST in 08:69 (Fed.)
	1	
,	1	· · · · · · · · · · · · · · · · · · ·
:		
<u></u>		Reil/Transit/Aviation Projects
Pg ?	411665-3	SR 44 CSX Overpass Design/Build Roll-forward-345k State and
	<u> </u>	4.010 Fed, in 08/09 (ROW/CST)
Pg?	411665-4	US 301 CSX Overpass Design/Build Roll-forward = 346k State and
	i	90k Fed. (PE/CST)
Pg?	418743-1	CSX Rail (Wildwood Siding) - Add 1.657k Fed. and 1.657k Local in
	!	± 08/09 (both CST)
Pg 18	. 420636-1	Sec. 5303 Change 55k to 57, PLN funds in 08/09 and move 55k
L		Pl.N funds in FY 09 thru FY 13 to Fed. category (delete State)
Pg 18	414331-1	Change 1.574k, to 4,004k (Fed) and 393k to 1,001 (Local) CAP funds
	: ::	in 08/09
, Pg 18	404535-1	Sec. 5311 - Delete 215k (State) and add 251k (Fed & Local.) OPS
!		funds in 08/09 and similarly shift all FY 10 thru 12 funding from State
		to Fed. eategory
Pg 18	404538-1	Sec. 5311 - Delete 399k (State) and add 445k (Fed.& Local) OPS
:	:	funds in 08/09 and similarly shift all FY 10 thru 12 funding from State
L		to Fed. category
Pg 18	422647-1	Lake Block Grant - Delete 410k OPS funding from Fed. in 08/09
Pg 18	422648-1	Lake Block Grant - Delete (all years) 410k OPS funding from Fed
)	10111011	category
Pg 18	424119-1 &	Lake Transit Ops Assistance - Delete 485k and 251k (State) and add
:	424120-3	485k and 251k. (Fed) in FY 12/13
Pg 18	424580-1	Add Sumter JARC - Ops Assistance - 100k (Fed) and (Local)
Pg 18	413360-1	Add new Sumter Sect. 5310 - (CAP Purchase, 3 small bases) -153k
<u>.</u>	: 	(Fed) with 19k (State) & 19k (Local) in 08/09
, Рд 18	413360-1	Add new Sumter 5310 - (CAP Purchase, 4 small bases - 256k (Fed)
D. 19	413360.1	with 32k (State) & 32k (Local) in 08/09
Pg 18	413360-1	Add new Lake 5310 Funds CAP Purchase, 2 small buses 125k
	·	(Fed) with 16k (State) and 16k (Local) in 98/09

Thank you for your assistance, and please call me at 407-482-7878 should you have any questions. Sincerely,

David Marsh

FDOT MPO/County Liaison

cc: Yvonne Arens, CO Policy Planning – 6 copies to MS 28

Iman Ameen, CO - 1 copy to MS 21

Ltd Coven, CO Transit Planning/Commuter Assistance - 1 copy to MS 26

James Jobe, CO Federal Aid Program Mgr. -- 1 copy to MS 07

Lisa Bacot, CO Transportation Disadvantaged Director - 1 copy to MS 49

Dori Debord, Turnpike Planning Mgr. 1 Copy to PO Box 613069, Ococe, FL 34761

Karl Mikyska, FHWA, - 1 copy to MS 29

Diane Poitras - D-5 PT

Jim Wikstrom -- D-5 Aviation

Bob Gleason + D-5 EMO ( \*\*\*)

Tom Moscoso - D-5 Special Projects ⊘44

Joyce Harley - D-5 Federal Aid - 2007

Amir Asparnik D-5 Project Mgmt. 11. 12

H:planning/mpo/lake/tip.09to13.transmit.cmts

### LAKE-SUMTER METROPOLITAN PLANNING ORGANIZATION

### **RESOLUTION 2008-16**

RESOLUTION OF THE LAKE-SUMTER METROPOLITAN PLANNING ORGANIZATION (MPO) ADOPTING THE FY 2008/09-20012/13 TRANSPORTATION IMPROVEMENT PROGRAM (TIP) TO INCLUDE PROJECTS THAT WERE NOT COMPLETED OR COMMITTED IN THE PREVIOUS STATE FISCAL YEAR; AND THEREFORE, MUST BE INCLUDED IN THE MPO FY 2008/09 TIP FOR FEDERAL PURPOSES AND IN THE STATE IMPLEMENTATION PLAN (SIP)

WHEREAS, the Lake-Sumter Metropolitan Planning Organization (MPO) is the duly designated and constituted body responsible for carrying out the urban transportation planning and programming process for Lake-Sumter Planning Area; and

WHEREAS, Florida Statutes 339.175; 23 U.S.C. 134; and 49 U.S.C. require that the urbanized area, as a condition to the receipt of federal capital or operating assistance, has a continuing, cooperative, and comprehensive transportation planning process that results in plans and programs consistent with the comprehensively planned development of the urbanized area; and

**WHEREAS,** 23 C.F.R 450.114 provides that the Lake-Sumter MPO shall annually endorse the plans and programs required by 23 C.F.R. 450.114 through 450.118, among which is the Transportation Improvement Program (TIP); and

WHEREAS, the Lake-Sumter MPO is adopting the FY 2008/09 – 20012/13 TIP including projects that were not completed or committed in the previous state fiscal year; and therefore, must be included in the Lake-Sumter MPO FY 2008/09 adopted TIP for Federal purpose and in the State Implementation Plan (SIP);

### **NOW, THEREFORE, BE IT RESOLVED** by the Lake-Sumter MPO that the:

- 1. FY 2008/09-20012/13 TIP is consistent with the area's transportation plan and SIP;
- 2. FY 2008/09-20012/13 TIP is hereby endorsed and amended;
- 3. Federally-aided projects listed in the FY 2008/09-20012/13 TIP will be initiated within the urbanized area; and
- 4. Chairman of the Lake-Sumter MPO is hereby authorized and directed to submit the FY 2008/09-20012/13 TIP to the:

- a. Federal Transit Administration (FTA);
  b. State, Regional, and Areawide A-95 Clearinghouses;
  c. Federal Highway Administration (FHWA) through the Florida Department of Transportation (FDOT);
  d. Federal Aviation Administration (FAA);
- Environmental Protection Agency (EPA);
- Department of Community Affairs (DCA);
- Florida Energy Office; and
- h. Members of Legislature representing the Lake-Sumter MPO.

PASSED AND ADOPTED this \_\_\_\_\_\_\_ day of \_\_\_\_

2008.

Lake-Sumter Metropolitan Planning Organization

Welton Cadwell, Chairman

Approved as to Form and Legality:

Sanford A. Minkoff, County Attorney

### LAKE~SUMTER METROPOLITAN PLANNING ORGANIZATION 2008 MEMBERS

Commissioner Welton Cadwell, Chairman Lake County Board of County Commissioners

Councilmember Ray Goodgame, Chairman-Elect City of Clermont

Commissioner Michael Francis, 1st Vice-Chairman/Treasurer Sumter County Board of County Commissioners

> Commissioner James Rotella, 2nd Vice-Chairman City of Eustis

> > Mayor Pro-Tem Mary Marquard

Commissioner Jennifer Hill

Lake County Board of County Commissioners

City of Mascotte

Commissioner Elaine Renick Mayor David Yeager

Lake County Board of County Commissioners

City of Minneola

Commissioner Linda Stewart Town Councilman Joe Wynkoop

Lake County Board of County Commissioners

Town of Montverde

Commissioner Debbie Stivender

Lake County Board of County Commissioners

Councilmember James Yatsuk

City of Mount Dora

Commissioner Judy Tice

Town of Astatula

Councilmember Norb Thomas
City of Tavares

Commissioner Sharon Kelly
City of Fruitland Park
City of Umatilla
Council Member Holly Curley
City of Umatilla

Council Member Allen Sherrod
City of Groveland
Mayor Ed Wolf
City of Wildwood, Ex-Officio

Councilor Bonnie Nebel

Town of Howey-in-the-Hills

Ben Biscan
Florida Central Railroad, Ex-Officio

Commissioner Ty Miller

Town of Lady Lake

Board Member Larry Metz

Lake County Schools, Ex-Officio

Commissioner Sanna Henderson
City of Leesburg

Board Member Haydn Evans
Sumter County Schools, Ex-Officio

### THE TRANSPORTATION IMPROVEMENT PROGRAM

Figure 1: Lake~Sumter Region

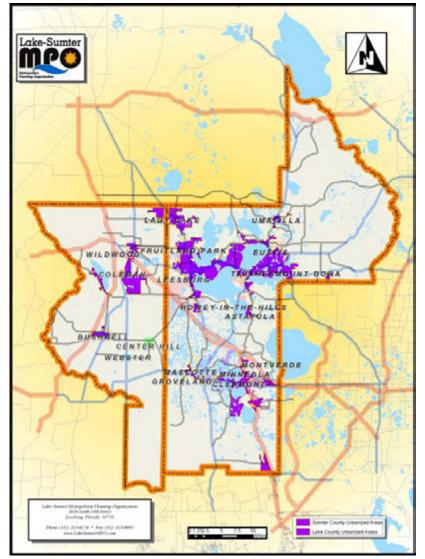
### **PURPOSE**

The purpose of the Transportation Improvement Program (TIP) is to provide a staged, multi-year, intermodal program of transportation projects, consistent with the Lake~Sumter MPO 2025 Long Range Transportation plan (LRTP). The TIP is required of all metropolitan areas, under Section 134 of Title 23, United States Code (USC), as amended by the Safe, Accountable, Flexible, Efficient Transportation Equity Act: A Legacy for Users (SAFETEA-LU) of 2005. The TIP includes improvement projects for the highway, transit, bicycle/pedestrian and rail systems.

The Lake~Sumter MPO 2008/09-2012/13 TIP contains all transportation projects within the Lake and Sumter County metropolitan areas designated for funding from Title 23 and Title 49 funding sources and all regionally significant transportation projects requiring federal action, regardless of funding source.

### FINANCIAL PLAN

The Lake~Sumter MPO 2008/09-2012/13 TIP, financially constrained for each of the five years, was developed in cooperation with FDOT, Lake County and Sumter County. The projects within the TIP are financially feasible and the federally funded projects identified in the TIP can be implemented using current and proposed revenue sources, based on FDOT's Five-Year Work Program and locally dedicated transportation revenues.



### PROJECT SELECTION

Consistent with federal requirements in 23 CFR 450.332(a), and Title 23, Section 134 USC, as amended by SAFETEA-LU, the projects selected for the Lake~Sumter MPO 2008/09-2012/13 TIP were taken from the MPO's List of Priority Projects (LOPP), adopted in August 2007, which were drawn from the Lake~Sumter MPO 2025 LRTP, adopted in December 2005.

For information purposes, the Lake County Public Works 5-year Transportation Construction Program (TCP) and Sumter County 5-Year Capital Improvement Program are included in the appendix. When a project within the MPO planning area has been identified as a potential project, the MPO requests that FDOT and the Federal Highway Administration (FHWA) actively pursue appropriate funding.

The FDOT shall give priority to those projects that are:

- 1. Designed to maximize safe and efficient travel;
- 2. Identified in approved local government comprehensive plans to receive local matching funds in accordance with the provisions of Section 335.20, F.S. or to be funded pursuant to the provisions of Section 339.12, F.S.;
- 3. Within transportation corridors protected by local government action;
- 4. Used in the operation of, or in conjunction with, public transportation facilities; and
- 5. Located within the boundaries of a local government which has made a responsible effort to fund improvements needed to accommodate local traffic.

\* \* It should be noted that the Lake~Sumter MPO has entered into an interlocal agreement with Sumter County for transportation planning services and the MPO intends to include Sumter County, in its entirety, in its 2035 Transportation Plan update. Because of this interlocal agreement, and in anticipation of the inclusion of Sumter County in the 2035 Transportation Plan, the TIP and LOPP now include projects from Sumter County that are not included in the adopted 2025 LRTP.

### **CONSISTENCY WITH OTHER PLANS**

All projects included in the Lake~Sumter MPO 2008/09-2012/13 TIP have been drawn from the Lake~Sumter MPO 2025 LRTP. The projects are consistent with the FDOT Five-Year Adopted Work Program and the Lake County Transit Development Plan (TDP).

### PROJECT PRIORITY STATEMENT

The Lake~Sumter MPO adopted its List of Priority Projects (LOPP) in August 2007. The LOPP was submitted to FDOT for use in developing the new outer year of the Five-Year Work Program, Fiscal Year 2012/13.

### **IMPLEMENTED PROJECTS**

FDOT produces an annual listing of projects for which federal funds have been obligated in the previous year. This list has been published and made available for public review through FDOT.

### PUBLIC INVOLVEMENT

Annually, the Lake~Sumter MPO develops its TIP in accordance with all applicable State and Federal laws governing public involvement. This includes 23 CFR 450.324(c) and 23 CFR 450.324(n)(1 & 2). Specific procedures for use of public involvement in the annual development of the TIP have been clearly defined in the MPO's recently adopted *Public Involvement Process (PIP)*. Prior to adoption of the final TIP, the Lake~Sumter MPO sought public comment on the draft TIP by making the document available on our website (<a href="https://www.LakeSumterMPO.com">www.LakeSumterMPO.com</a>). In addition, all Lake~Sumter MPO meetings are held in accordance with Florida's open meetings law (the Sunshine Law), and an opportunity is provided for public comment. The draft TIP was on the agenda of the April 2008 Lake~Sumter MPO Board meeting.

### **CERTIFICATION**

The Lake~Sumter MPO participates in an annual self-certification of its planning process with representatives from the Florida Department of Transportation, District 5. The last annual self-certification with FDOT occurred during January 2008.

### SUMMARY OF SIGNIFICANT PROJECTS

There are several projects of significance within the Lake~Sumter MPO 2008/09-2012/13 TIP, including improvements to the Strategic Intermodal System (SIS): I-75, Florida Turnpike, and US 27. Sections of I-75 in Sumter County are programmed through the Right-of-Way (ROW) phase. Sections of the Florida Turnpike are programmed for safety improvements (resurfacing, guardrail, signing and pavement markings). The I-75 interchange with the Florida Turnpike has design funding programmed, as well. Several sections of US 27, in South Lake County, are programmed through ROW and Construction.

In addition, improvements are programmed for regionally significant corridors, including US 301, in Sumter County, US 441, through North Lake County and SR 50, in South Lake County. ROW funding has also been programmed for the Wekiva Parkway/SR-46 By-Pass project in East Lake County.

### ABBREVIATIONS AND ACRONYMS

### Funding Codes:

FED Federal Funding

STA State Funding

LOC Local Funding

PRV Private Funding

### **Project Phase Abbreviations:**

**ADM** Administration

CAP Capital

CST Construction – highway project phase

ENV Environmental Mitigation – FDOT highway project phase pertaining to filing permits with the St. Johns Water management District and the Florida

Department of Environmental Protection regarding the acquisition of environmentally sensitive land for highway improvements

INC Incentive funds paid to contractors by FDOT for early project completion

MNT Maintenance

MISC Miscellaneous

**OPS** Operations

PD&E Project Development and Environment Study – project phase scheduled prior to preliminary engineering for Highway projects

PE Preliminary Engineering (design) – highway project phase

PLN Planning

ROW Right-of-Way Acquisition

RRU Relocation of Railroad Utilities

### **Agency and Committee Abbreviations**

### **BPAC Bicycle/Pedestrian Advisory Committee**

CAC Citizens' Advisory Committee

FAA Federal Aviation Administration – provides up to 75% of total project cost for new airport facilities under existing Airport

**Development Aid Program** 

FDOT Florida Department of Transportation

FHWA Federal Highway Administration

FTA Federal Transit Administration

MPO Metropolitan Planning Organization

TAC Technical Advisory committee

TDCB Transportation Disadvantaged Coordinating Board

### Miscellaneous Abbreviations

CFR Code of Federal Regulations

CMS Congestion Management System – projects that improve the traffic flow on existing roadways without adding lanes to the roadways. May include

such projects as intersection improvements, adding turn lanes, etc.

CR County Road

DEIS Draft Environmental Impact Statement

FEIS Final Environmental Impact Statement

HOV High-Occupancy Vehicle – special lanes on a limited access freeway set aside for vehicles with two or more occupants during morning and

afternoon peak travel times

ISTEA Intermodal Surface Transportation Efficiency Act of 1991

MIS Major Investment Study – a study that identifies potential highway and transit improvements for a major transportation corridor

SAFETEA-LU Safe Accountable Flexible Efficient Transportation Equity Act: A Legacy for Users (Reauthorization of TEA-21)

SR State Road

TD Transportation Disadvantaged – those person requiring special transportation services due to physical, mental, or economic disadvantages

TEA-21 Transportation Equity Act for the 21<sup>st</sup> Century (Reauthorization of ISTEA)

TIP Transportation Improvement Program

US US Route

# LAKE-SUMTER MPO TRANSPORTATION IMPROVEMENT PROGRAM

2008/09-2012/13 WORK PROGRAM



# LAKE – SUMTER METROPOLITAN PLANNING ORGANIZATION 2008/09 - 2012/13 TRANSPORTATION IMPROVEMENT PROGRAM 78BLE 1 TRANSPORTATION PLANNING

									FUNDING	SOURC	CES BY YEAR (\$00	0's)		
	NUMB OR	TO 4 3 TO 4 TO 1 TO 1	DDO USOT		DD O TOOT	FED	STA LOC PRV	FED	STA LOC PRV	FED	STA LOC P	RV FED	STA LOC PRV	FED STA LOC P
	NAME OR	FM NUMBER	PROJECT	WORK	PROJECT									(
COUNTY	DESIGNATION	**DOT	SEGMENT	DESCRIPTION	PHASE		2008/09		2009/10		2010/11		2011/12	2012/13
LSMPO	LAKE~SUMTER MPO	4179561	PL FUNDS	TRANSPORTATION PLANNING	PLN	467		472						(       /
LSMPO	LAKE~SUMTER MPO	4179571	PL FUNDS	TRANSPORTATION PLANNING	PLN					476		481		485



### LAKE - SUMTER METROPOLITAN PLANNING ORGANIZATION 2008/09 - 2012/13 TRANSPORTATION IMPROVEMENT PROGRAM 74BLE 2

forms Somette				ROADWAY CAPACITY											
											CES BY YEAR (\$000's				
	NAME OR	FM NUMBER	PROJECT	WORK	PROJECT	FED STA	LOC PRV	FED ST	A LOC PRV	FED	STA LOC PRV	FED STA	LOC PRV	FED	STA LOC PRY
COUNTY	DESIGNATION	**DOT	SEGMENT	DESCRIPTION	PHASE	2008	/09		009/10		2010/11	2011/1	12		2012/13
LAKE	SR 25/500 (US 27/441)	2383944	FROM N OF GRIFFIN RD TO MARTIN LUTHER KING	WIDEN/RESURFACE EXIST LANES	ROW	290		1733 27	06	14798	2696	13905 2663			
LAKE	SR 25/500 (US 27/441)	2383954	FROM MARTIN LUTHER KING TO LAKE ELLA RD	ADD LANES & RECONSTRUCT	ROW	508 6355		134							
LAKE	SR 25/500 (US 27/441)	2383955	FROM LAKE ELLA RD TO AVENIDA CENTRAL	ADD LANES & RECONSTRUCT	ROW	13953		69	17						
SUMTER	SR 25/500 (US 27/441)	2383957	FROM BUENOS AIRES TO MARION CO LINE	ADD LANES & RECONSTRUCT	PE									750	5
					ENV						35				
LAKE	SR 25 (US 27)	2384221	FROM BOGGY MARSH RD TO LAKE LOUISA RD	ADD LANES & RECONSTRUCT	PE	98		370							
					ROW	829									
LAKE	SR 25 (US 27)	2384231	FROM 1000'N LAKE LOUISA TO N OF CLUSTER OAK DR	ADD LANES & REHABILITATE PVMNT	CST			370			860				
SUMTER	SR 35 (US 301)	4112573	N OF OR COO TO N OF ME 440 PR	ADD LANES & REHABILITATE PVMNT	ADM	2072					860				
SUMTER	SR 35 (US 301)	4112573	N OF CR 232 TO N OF NE 110 RD	ADD LANES & REHABILITATE PVMNT	ROW	5713		73	14						
SUMTER	SR 35 (US 301)	4112574	FROM N OF CR 204 TO MARION CO LINE	ADD LANES & RECONSTRUCT	ADM	2990		13			1371	1371			1371
SOWITER	3K 33 (U3 3U1)	4112574	PROW IN OF CR 204 TO WARTON CO LINE	ADD LANES & RECONSTRUCT	CST	2930		138			13/1	322			1371
					ROW	7824 9		130	55			522			
LAKE	SR 46	2382751	FROM SR 500 (US 441) TO SEMINOLE CO LINE	PD&E/EMO STUDY	ROW						45000				
SUMTER	SR 48	2404182	FROM E OF 1-75 RAMPS TO CR 475 (MAIN ST)	ADD LANES & REHABILITATE PVMNT	ENV	14					43000				
SUMTER	SR 48	2404182	FROM E OF 1-75 RAMPS TO CR 475 (MAIN ST)	ADD LANES & REHABILITATE PVMNT		14									
					ROW							1237		1280	
LAKE	SR 50	2384293	FROM W OF BLOXHAM BLVD TO W OF HANCOCK RD	ADD LANES & RECONSTRUCT	ROW	4524 16789		162	02						$\longrightarrow$
LAKE	SR 50	2384294	FROM W OF HANCOCK ROAD TO EAST OF TURNPIKE RAMPS	ADD LANES & RECONSTRUCT	CST	40221	504				3202				
					ROW	2272						1237		1280	
LAKE/SUMTER	SR 91 (FLORIDA TURNPIKE)	4233751	WIDEN FROM SR 50 TO 1-75 (MP 272 TO MP 309)	PD&E/EMO STUDY	PDE										3700
SUMTER	SR 93 (I-75)	2426262	FROM HERNANDO CO LINE TO SR 470	ADD LANES & REHABILITATE PVMNT	ROW					2840		5319		4457	
SUMTER	SR 93 (I-75)	2426263	FROM SR 470 TO SR91(FLORIDA TURNPIKE)	ADD LANES & REHABILITATE PVMNT	ROW					2786		3756		2376	
SUMTER	SR 93 (1-75)	4150271	AT CR 466 - INTERCHANGE DESIGN PLANS REVIEW	TRANSPORTATION PLANNING	PE	37				2,00				2570	
	SR 500 (US 441)	2383942	FROM PERKINS ST TO N OF GRIFFIN RD	ADD LANES & RECONSTRUCT	CST	3/		14593 45				27			
LAKE	SK 500 (US 441)	2383942	FROM PERKINS ST. TO IN OF GRIFFIN RD	ADD LANES & RECONSTRUCT				14593 45	00			21			_
					ROW	8034									
LAKE	SR 500 (US 441)	2383943	FROM PERKINS ST TO SR 44	ADD LANES & RECONSTRUCT	ROW	3377		100	98		12061	9869			9036



# LAKE – SUMTER METROPOLITAN PLANNING ORGANIZATION 2008/09 - 2012/13 TRANSPORTATION IMPROVEMENT PROGRAM TABLE 2 (CONTINUED) ROADWAY CAPACITY

								FUNDING SOURCES BY YEAR (\$000's)									
				manu.		FED	STA I	OC PRV	FED						STA LOC PRV	FED STA LOC	
COUNTY	NAME OR DESIGNATION	FM NUMBER **DOT	PROJECT SEGMENT	WORK DESCRIPTION	PROJECT PHASE		2008/09			2009/10			2010/11			2012/13	
000.111	DAMAGE CONTROL OF THE PROPERTY	201	1744/41444/4 K	REALIGN & SIGNALIZE,			2000/03			2003/10		2010/1			2011/12	201213	
LAKE	CR 42		42 INTERSECTION WITH SR19	WIDEN TO 2 LANES, CURB AND GUTTER	CST					250							
					ROW		1	550		250							
LAKE	CR 44		CR 44 FROM CR 473 TO WEDGEFIELD DRIVE C- 6343	WIDEN TO 30', RESURFACE AND IMPROVE INTERSECTIONS	DSN		3	614									
LAKE	CR 44		INTERSECTION WITH HICK'S DITCH ROAD	CONSTRUCT TURN LANES	CST		;	550									
LAKE	CR 44		INTERSECTION WITH APIARY ROAD	CONSTRUCT TURN LANES	CST			75									
LAKE	CR 44		INTERSECTION WITH FISH CAMP ROAD C-6549	CONSTRUCT TURN LANES	DSN			75									
LAIKE	CIC 44		INTERSECTION WITHTISH CANN ROAD 0-0347	CONSTRUCT TORIX EARES	DOIN			75									
LAKE	CR 44		INTERSECTION WITH FOREST DRIVE(MID-FLA LAKES)	CONSTRURCT TURN LANES AND SIGNALIZE	CST		8	390									
			SR 44 (FORMERLY C-44B) FROM US-441 TO	COUNTY PARTICIPATION WITH													
LAKE	SR 44 (FORMERLY C-44B)		C-44 (ORANGE AVENUE C-6068)	FDOT TO CONSTRUCT 4-LANE ROAD	CST											2000	
	·		SR 44 INTERSECTION WITH C-44 (LEG A)	REALIGN, CONSTRUCT TURN LANES ON C-44,													
LAKE	SR 44		#3 IN C-44 CORRIDOR STUDY - SHORT TERM IMPROVEMENTS	C-44 (LEG A), AND SHADY ACRES ROAD C-5124	DSN			50									
			CR 48 (PART) FROM C-470/C-33/C-48 TO	WIDEN TO 4 LANE													
LAKE	CR 48		1,320' EAST OF US-27	ADDITIONAL FUNDING SOURCE NEEDS TO BE IDENTIFIED	ROW		1	000		250							
				WIDEN TO 4 LANE WITH													
			CR 466 FROM SUMTER COUNTY TO US-27/441	PAVED SHOULDERS AND IMPROVE INTERSECTION	ROW/												
LAKE	CR 466	4168621	& LEMON STREET C-7405	\$4M COST SHARE WITH THE VILLAGES, SUMTER COUNTY TO ROLLING ACRES ROAD, \$5M TRIP FUNDS FROM FDOT	CST		5000 8	000 4000		2000							
			CR 466A (MILLER STREET) FROM	WIDEN TO 4 LANE WITH PAVED SHOULDERS													
LAKE	CR 466A		SUMTER COUNTY TO US-27/441	AND IMPROVE INTERSECTION	ROW											1250	
			CR 470 FROM	WIDEN TO 4 LANE													
LAKE	CR 470		SUMTER COUNTY TO C-33/C-48	COST SPLIT 50/50 WITH IMF BD 4, ADDITIONAL FUNDING SOURCE NEEDS TO BE IDENTIFIED	ROW					250							
			CR 561 FROM CR 455 TO COUNTRY CLUB DRIVE C-3147														
LAKE	CR 561		INTERLOCAL WITH TOWN OF ASTATULA FOR PD&E	PROJECT DEVELOPMENT AND ENVIRONMENTAL STUDY			4	400									
LAKE	CR 561		CR 561 INTERSECTION WITH US-27	CONSTRUCT RIGHT AND DUAL LEFT TURN LANES COST SHARED WITH IMF BD 5	DSN								150				
LANE	CK 301		CK 301 HVIERSECTION WITH U3-27	EXTEND RIGHT TURN LANE ON C-51.	DOIN								150				
				WIDEN TO 3 LANE ON LOG HOUSE ROAD,													
			CR 561 INTERSECTION WITH C-565B AND	CONSTRUCT SIDE WALK													
LAKE	CR 561		LOG HOUSE ROAD C-0835	COST SPLIT 50/50 WITH IMF BD 6 ON C-565B	PE			30									
LAKE	CR 561		CR 561 INTERSECTION WITH US-27	CONSTRUCT RIGHT AND DUAL LEFT TURN LANES  COST SHARED WITH IMF BD 4	DSN								150				
LANL	CR 301		HARTWOOD MARSH ROAD C-0854 PH.I FROM	COST SHARED WITH THE DU 4	DOIN								130				
			US-27 TO HANCOCK ROAD C-1254	WIDEN TO 4 LANE, IMPROVE INTERSECTION AT US-27													
LAKE	HARTWOOD-MARSH	4196651	*FDOT \$3M CIGP FOR US27 TO ORANGE COUNTY LINE	\$3 MILLION TO BE RECEIVED IN FDOT 08/09 FISCAL YEAR	CST		3000 5	855									
			LIADTWOOD MADCU DOAD O OOF A DULU FROM														
LAKE	HARTWOOD-MARSH		HARTWOOD MARSH ROAD C-0854 PH.II FROM HANCOCK ROAD C-1254 TO ORANGE COUNTY	WIDEN TO 4 LANE	ROW										400		
LAINE	TIAKI WOOD-WAKSII		ORANGE AVENUE C-6068	WIDER TO T LARE											400		
LAKE	ORANGE AVENUE		INTERSECTION WITH ESTES ROAD C-5876	CONSTRUCT TURN LANES	CST			550									



# LAKE – SUMTER METROPOLITAN PLANNING ORGANIZATION 2008/09 - 2012/13 TRANSPORTATION IMPROVEMENT PROGRAM 78BLE 3 OPERATIONS AND MANAGEMENT

										FUNDING	SOURC	ES BY YEAR (\$000's					
						FFD S	ra I o	C PRV	FED STA			STA LOC PRV		LOC PR	/ FED	STA 1	OC PRV
	NAME OR	FM NUMBER	PROJECT	WORK	PROJECT						11.0				100		
COUNTY	DESIGNATION	**DOT	SEGMENT	DESCRIPTION	PHASE		2008/09		2009/10	)		2010/11	2011/.	12		2012/13	
LAKE	SR 19 / PITTMAN WORK CENTER	4173801	AT CENTER ENTRANCE	TRAFFIC OPS IMPROVEMENT	CST				982								
					PE	45											
LAKE	SR 25 (US 27)	4150001	AT CORLEY ISLAND RD NORTHWARD	ADD LEFT TURN LANE(S)	CST	1	92										
LAKE	CR 44	4224191	AT CR 19A	ADD LEFT TURN LANE(S)	CST				346								
LAKE	CR 44	4224201	AT SHELLY DRIVE	ADD LEFT TURN LANE(S)	CST				353								
LAKE	MT HOMER ROAD	4239671	AT DAVID WALKER DRIVE	TRAFFIC SIGNALS	PE	3	80										
					CST							260					
LAKE	LAKE	4130193	TRAFFIC ENGINEERING CONTRACTS	TRAFFIC SIGNALS	OPS	1	71		175			180					
SUMTER	SUMTER	4130198	TRAFFIC ENGINEERING CONTRACTS	TRAFFIC SIGNALS	OPS	3	32		33			34	31			32	



# LAKE – SUMTER METROPOLITAN PLANNING ORGANIZATION 2008/09 - 2012/13 TRANSPORTATION IMPROVEMENT PROGRAM 778LE 4A SAFETY - RESURFACING

						FUNDING SOURCES BY YEAR (\$000'S) FED STA LOC PRV FED STA LOC P										
	NAME OR	FM NUMBER	PROJECT	WORK	PROJECT	FED	STA LOC PRV	FED STA	LOC PRV	FED	STA LOC PRV	FED STA	LOC PRV	FED STA LOC PRV		
COUNTY20	DESIGNATION	**DOT	SEGMENT	DESCRIPTION	PHASE		2008/09	2009	/10		2010/11	2011/	12	2012/13		
LAKE	SR 19	4219761	FROM N LITTLE LAKE HARRIS BRIDGE TO N OF CR 561	RESURFACING	CST			3752								
LAKE	SR 19	4219791	FROM CR 445 TO MARION CO LINE	RESURFACING	CST	7132										
LAKE	SR 25 (US 27)	4195911	FROM CR 33 TO SUNSHINE AVE	RESURFACING	CST	11433										
LAKE	SR 25 (US 27)	4219811	FROM MARQUAX RD TO HIGHLAND AVE	RESURFACING	CST		8477									
SUMTER	SR 25/500 (US 27/441)	4219891	FROM N OF NE 136 AVE TO MARION CO LINE	RESURFACING	CST			1653								
LAKE	SR 33	4219741	FROM E OF WRIGHT ST TO BLUFF LAKE RD	RESURFACING	CST			3328								
SUMTER	SR 35 (US 301)	4171761	FROM HERNANDO COUNTY LINE TO 0.289 MI S OF CR48/476	RESURFACING	CST		2685									
SUMTER	SR 35 (US 301)	4195931	FROM S OF SR 91 (FLORIDA TURNPIKE) TO N OF NE 110 RD	RESURFACING	CST			8427 11								
LAKE	SR 40	4219781	FROM THIRD ST TO VOLUSIA CO LINE	RESURFACING	CST	954										
SUMTER	SR 44	4219881	FROM WEST OF 1-75 TO EAST OF PARKWOOD OAKS/VILLAGE DR	RESURFACING	CST						7217					
LAKE	SR 46	4219771	E OF CR 46A MP 11.200 TO BEGIN BRIDGE #110071	RESURFACING	CST		2123									
LAKE	SR 50	4219751	FROM E OF GRAND HIGHWAY TO W OF HANCOCK RD	RESURFACING	CST			2525								
LAKE	SR 50	4233461	FROM SUMTER CO LINE TO CR 33 (BLUFF LAKE RD)	RESURFACING	PE		5									
					CST			3462								
LAKE	SR 50	4233471	FROM E OF LAKE VILLAGE TO E OF GRAND HWY	RESURFACING	PE		7									
					CST			4240								
LAKE	SR 91 (FLORIDA TURNPIKE)	4231981	SB ONLY (MP 281.8 TO MP 297.8)	RESURFACING	PE						815					
					CST							17958				
SUMTER	SR 93 (I-75)	4235661	FROM END OF PANASOFKEE CREEK BRGS TO SR 91 (FL TURNPIKE)	RESURFACING	PE	50										
					CST					11259						
SUMTER	SR 471	4219861	FROM SR 50/SR 471 INTERSECT TO N OF CR 478A	RESURFACING	CST	3699										
SUMTER	CR 48E	4243521	FROM SR 471 TO EAST OF OSCEOLA	RESURFACING	CST	,,,,,,					1102					
SUMTER	CR 476W	4243531	FROM HERNANDO COUNTY LINE TO SW 22 WAY	RESURFACING	CST						1215					



# LAKE – SUMTER METROPOLITAN PLANNING ORGANIZATION 2008/09 - 2012/13 TRANSPORTATION IMPROVEMENT PROGRAM TABLE 4B SAFETY - LIGHTING

							FUNDING	G SOURCES BY YEAR (\$000's		
	NAME OR	EM NUMBER	PROJECT	WORK	PROJECT	FED STA LOC PRV	FED STA LOC PRV	FED STA LOC PRV	FED STA LOC PRV	FED STA LOC PRV
COUNTY	DESIGNATION	**DOT	SEGMENT	DESCRIPTION	PHASE	2008/09	2009/10	2010/11	2011/12	2012/13
LAKE	LIGHTING AGREEMENTS	4136151	DDR FUNDS	LIGHTING	MNT	89	91			
SUMTER	LIGHTING AGREEMENTS	4136152	DDR FUNDS	LIGHTING	MNT	19	19			



### LAKE-SUMTER METROPOLITAN PLANNING ORGANIZATION 2008/09 - 2012/13 TRANSPORTATION IMPROVEMENT PROGRAM

TABLE 4C SAFETY - GUARDRAIL

								FUNDING	G SOURCES BY YEAR (\$000's)				
						FED STA	LOC PRV	FED STA LOC PRV	FED STA LOC PRV	FED STA LOC	PRV	FED STA	LOC PRV
	NAME OR	FM NUMBER	PROJECT	WORK	PROJECT								
COUNTY	DESIGNATION	**DOT	SEGMENT	DESCRIPTION	PHASE	2008/09				2011/12			2/13
SUMTER	SR 91 (FLORIDA TURNPIKE)	4193251	SUMTER COUNTY	CANAL GUARDRAIL	PE							160	
LAKE	SR 91 (FLORIDA TURNPIKE)	4193301	FROM SUMTER COUNTY TO ORANGE COUNTY	CANAL GUARDRAIL	PE					230			
					CST							4580	,
LAKE	1-75	4221621	I-75 GUARDRAIL (ROLL FORWARD)	GUARDRAIL	CST	1168				230			



### LAKE - SUMTER METROPOLITAN PLANNING ORGANIZATION 2008/09 - 2012/13 TRANSPORTATION IMPROVEMENT PROGRAM

TABLE 4D SAFETY - SIGNING & PAVEMENT MARKINGS

								FUNDIN	G SOURCES BY YEAR (\$000's				
						FED STA	LOC PRV	FED STA LOC PRV	FED STA LOC PRV	FED STA LOC PI	V FED	STA LOC	PRV
	NAME OR	FM NUMBER	PROJECT	WORK	PROJECT								
COUNTY	DESIGNATION	**DOT	SEGMENT	DESCRIPTION	PHASE	2008/09		2009/10	2010/11	2011/12		2012/13	
LAKE	SR 44	4215031	FROM .507MI W/MARSHALL RD TO VOLUSIA COUNTY LINE	SIGNING/PAVEMENT MARKINGS	CST			2813					
LAKE	SR 46	4217731	FROM US 441 TO CR 46A	SIGNING/PAVEMENT MARKINGS	CST	417							
SUMTER	SR 91 (FLORIDA TURNPIKE)	4195722	THERMOPLASTIC FROM MP 299 - MP 309 (NB&SB)	SIGNING/PAVEMENT MARKINGS	PE	1							
					CST	426							
SUMTER	SR 471	4232201	FROM PASCO COUNTY LINE TO SR 50	SIGNING/PAVEMENT MARKINGS	CST				1188				
COMITEIX	31(471	7202201	TROWN ASSOCIATION FIRE TO SK SO	STORTINO/T AVENUENT MARKINGS	001				1100				_



### LAKE~SUMTER METROPOLITAN PLANNING ORGANIZATION 2008/09 - 2012/13 TRANSPORTATION IMPROVEMENT PROGRAM TABLE 5A MAINTENANCE BRIDGES

									FUNDI	NG SOU	JRCES BY YE	AR (\$000	)'s)		
						FED	STA LOC PRV	FED	STA LOC PRV	FE	D STA	LOC P	RV FED	STA LOC PRV	FED STA LOC PRV
	NAME OR	FM NUMBER	PROJECT	WORK	PROJECT		· · · · · · · · · · · · · · · · · · ·								
COUNTY	DESIGNATION	**DOT	SEGMENT	DESCRIPTION	PHASE		2008/09		2009/10		2010/11			2011/12	2012/13
SUMTER	CR 311 FRONTAGE RD	2421181	I-75 OVER JUMPER CK BR#184059	BRIDGE REPLACEMENT	PE	300									
001111211	OK OTTTROUTHOUTHOUTH	2121101	1 /o over som er or brill 1000/	SIGNOCIALI ENGLINEIV	-	000				_					
					ROW			178		18	6				
					CCT								1545		
					CSI								1545		



# LAKE – SUMTER METROPOLITAN PLANNING ORGANIZATION 2008/09 - 2012/13 TRANSPORTATION IMPROVEMENT PROGRAM TABLE 5B MAINTENANCE DRAINAGE

							FUNDING	SOURCES BY YEAR (\$000's)		
						FED STA LOC PRV	FED STA LOC PRV	FED STA LOC PRV	FED STA LOC PRV	FED STA LOC PR
	NAME OR	FM NUMBER	PROJECT	WORK	PROJECT					
COUNTY	DESIGNATION	**DOT	SEGMENT	DESCRIPTION	PHASE	2008/09	2009/10	2010/11	2011/12	2012/13
SUMTER	SR 35 US 301	4220491	FROM NORTH OF JOHNSON ST TO US 301	DRAINAGE IMPROVEMENTS	CST		1725			



### LAKE - SUMTER METROPOLITAN PLANNING ORGANIZATION 2008/09 - 2012/13 TRANSPORTATION IMPROVEMENT PROGRAM

TABLE 5C MAINTENANCE LANDSCAPING

							FUNDING	G SOURCES BY YEAR (\$000's		
	NUMBER OF	TO A SULT OF THE PER	PRO WOOD	WORK	DD O TOOT	FED STA LOC PRV	FED STA LOC PRV	FED STA LOC PRV	FED STA LOC PRV	FED STA LOC PRV
	NAME OR	FM NUMBER	PROJECT	WORK	PROJECT					
COUNTY	DESIGNATION	**DOT	SEGMENT	DESCRIPTION	PHASE	2008/09	2009/10	2010/11	2011/12	2012/13
LAKE	SR 25 (US 27)	4226361	AT US 192 INTERCHANGE	LANDSCAPING	CST	993				
LAKE	SR 50	4226341	FROM GREEN VALLEY BLVD TO MAX HOOKS RD	LANDSCAPING	CST	296				
LAKE	SR 500 (US 441)	4226371	AT SR 19 INTERCHANGE AND SR 46 INTERCHANGE	LANDSCAPING	CST	881				



### LAKE – SUMTER METROPOLITAN PLANNING ORGANIZATION 2008/09 - 2012/13 TRANSPORTATION IMPROVEMENT PROGRAM 778JE 5D

MAINTENANCE - ROUTINE MAINTENANCE

								FUNDING	SOURCES BY YEAR (\$000's	)			
						FED STA LOC	PRV	FED STA LOC PRV	FED STA LOC PRV	FED STA LOC PE	V FED	STA L	OC PRV
	NAME OR	FM NUMBER	PROJECT		ROJECT								
COUNTY	DESIGNATION	**DOT	SEGMENT	DESCRIPTION PH	IASE	2008/09		2009/10	2010/11	2011/12		2012/13	
LAKE	VEGETATION AND AESTHETICS	2447543	AREA WIDE	ROUTINE MAINTENANCE MN	NT	1350		1350	1443	1443		1443	
LAKE	THERMOPLASTIC AND RPM'S	4157831	AREAWIDE	ROUTINE MAINTENANCE MN	NT	150							
LAKE	LADY LAKE	4171991	MEMORANDUM OF AGREEMENT	ROUTINE MAINTENANCE MN	NT	25		26	26	28			
LAKE	LAKE PRIMARY	4181061	IN-HOUSE	ROUTINE MAINTENANCE MN	NT	2950		3150	3250	3360		3460	
SUMTER	SUMTER PRIMARY	4181111	IN-HOUSE	ROUTINE MAINTENANCE MN	NT	450		500	550	600		700	
LAKE	CITY OF LEESBURG MOA	4231131	MEMORANDUM OF AGREEMENT	ROUTINE MAINTENANCE MN	NT	10		10	11	11			
LAKE	PIPE DESILT & REPAIR	4235001	VARIOUS LOCATIONS	ROUTINE MAINTENANCE MN	NT	301							
LAKE	MOA W/ MASCOTTE	4237901	MEMORANDUM OF AGREEMENT	ROUTINE MAINTENANCE MN	NT	1		1	1	1		1	
LAKE	PAVEMENT MARKINGS & RPM'S	4238341	PERFORMANCE BASED	ROUTINE MAINTENANCE MN'	NT	1000						/ 1	



### LAKE - SUMTER METROPOLITAN PLANNING ORGANIZATION 2008/09 - 2012/13 TRANSPORTATION IMPROVEMENT PROGRAM

TABLE 5E MAINTENANCE - MISCELLANEOUS MAINTENANCE

							FUNDIN	G SOURCES BY YEAR (\$000's		
						FED STA LOC PRV	FED STA LOC PRV	FED STA LOC PRV	FED STA LOC PRV	FED STA LOC PRV
	NAME OR	FM NUMBER	PROJECT	WORK	PROJECT					
COUNTY	DESIGNATION	**DOT	SEGMENT2	DESCRIPTION	PHASE	2008/09		2010/11		2012/13
LAKE	CR 42	4169881	FROM MARION CO LINE TO MAGGIE JONES ROAD	PAVE SHOULDERS	CST	1349				
LAKE	LEESBURG OPERATIONS BLDG	4223432	MINOR RENOVATIONS/REPAIRS	FIXED CAPITAL OUTLAY	CST	25				



# LAKE – SUMTER METROPOLITAN PLANNING ORGANIZATION 2008/09 - 2012/13 TRANSPORTATION IMPROVEMENT PROGRAM 78BLE 6 BICYCLE/PEDESTRIAN & TRAILS

										FUNDING	G SOUR	CES BY YEAR	\$000's)			
						FED	STA	LOC PRV	FED	STA LOC PRV	FED	STA LO	PRV FEI	STA LOC PRV	FED STA LOC	PRV
CONTRACTOR	NAME OR	FM NUMBER		WORK	PROJECT		2000	100		2009/10					2012/12	
COUNTY	DESIGNATION	**DOT	SEGMENT	DESCRIPTION	PHASE		2008	/09		2009/10		2010/11		2011/12	2012/13	_
LAKE	GARDENIA TRAIL II	4161111	FROM MLK BOULEVARD TO LAKE ELLA RD	BIKE PATH/TRAIL	PE				170							
LAKE	GARDENIA TRAIL III	4154321	FROM LAKE ELLA RD TO MARION CO RD AT CR 25	BIKE PATH/TRAIL	PE	136										/
LAKE	LAKE CENTER DR	4234581	FROM N OF LAKE CENTER DR TO W OF EUDORA RD	SIDEWALK	CST						133					
LAKE	SOUTH LAKE TRAIL I	4225701	FROM CLERMONT TRAIL TO GROVELAND PARK	BIKE PATH/TRAIL	PE	670										
LAKE	TAV-LEE TRAIL PH II	4154311	FROM SR500/CANAL STREET TO LAKES BLVD	BIKE PATH/TRAIL	PE	136										
LAKE	TITCOMB STREET (SR2S)	4224211	FROM GOLFLINKS AVENUE TO WOODWARD AVENUE	SIDEWALK	CST				300							
LAKE	WASHINGTON STREET	4233851	FROM FAHNSTOCK STREET TO ABRAMS ROAD	SIDEWALK	CST						371					
SUMTER	LEESBURG/WILDWOOD TRAIL	4244441	LEESBRG/WILDWOOD TRAIL	BIKE PATH/TRAIL	PE	264					371					
		•					•									



LAKE - SUMTER METROPOLITAN PLANNING ORGANIZATION
2008/09 - 2012/13
TRANSPORTATION IMPROVEMENT PROGRAM
TABLE 7
TRANSIT & TRANSPORTATION DISADVANTAGED

											FUNDIN	G SOUR	CES BY Y	EAR (\$000	's)			
	NAME OR	FM NUMBER	PROJECT	WORK	PROJECT	FED	STA	LOC PRV	FED	STA	LOC PRV	FED	STA	LOC PF	V FED	STA LOC PRV	FED	STA LOC PRY
COUNTY	DESIGNATION	**DOT	PROJECT SEGMENT	DESCRIPTION	PHASE		2008						2010/1	1		2011/12		2012/13
LSMPO	LAKE SUMTER MPO	4206361	SECTION 5303	PTO STUDIES	PLN		63	6		6	6		61	6			55	
LSMPO	LAKE SUMTER MPO	4224411	SECTION 5303	PTO STUDIES	PLN											61 6		61 6
LAKE	LAKE COUNTY	4143311	SECTION 5307 CAPITAL FIXED ROUTE GRANT TO PURCHASE BUSES	CAPITAL FOR FIXED ROUTE	CAP	4004		1001	1067		266	1099		274	1132	283	1166	291
SUMTER	SUMTER COUNTY	4045351	SECTION 5311 GRANT OPERATING ASSISTANCE	OPERATING/ADMIN. ASSISTANCE	OPS	251		466		226	226			237		249 249	237	
LAKE	LAKE COUNTY	4045381	SECTION 5311 GRANT OPERATING ASSISTANCE	OPERATING/ADMIN. ASSISTANCE	OPS	445		844		419	419			440		462 462	440	
LAKE	LAKE COUNTY	4226471	BLOCK GRANT OPERATING ASSISTANCE FIXED ROUTE	OPERATING FOR FIXED ROUTE	OPS		345	345										
LAKE	LAKE COUNTY	4226481	BLOCK GRANT OPERATING ASSISTANCE FIXED ROUTE	OPERATING FOR FIXED ROUTE	OPS					348	348		358	358		369 369		
LAKE	LAKE COUNTY	4241251	BLOCK GRANT FIXED ROUTE OPERATING COSTS	OPERATING FOR FIXED ROUTE	OPS													387 387
LAKE	LAKE COUNTY	4241201	OPERATING ASSISTANCE	OPERATING/ADMIN. ASSISTANCE	OPS												486	485
SUMTER	SUMTER COUNTY	4241191	TRANSIT OPERATING ASSISTANCE	OPERATING/ADMIN. ASSISTANCE	OPS												251	261
LAKE	LAKE COUNTY	4143301	CAPITAL GRANT DESIGN AND CONSTRUCT MOBILITY CENTER	CONST/EXPAND TERMINAL FACILITY	CAP												7000	1400
SUMTER	SUMTER COUNTY	4245801	JARC	OPS ASSISTANCE	OPS	100		100									7000	
SUMTER	SUMTER COUNTY	4133601	SECT.5310	CAP PURCHASE 3 SMALL BUSES	CAP	153	19	19										
SUMTER	SUMTER COUNTY	4133601	SECT.5310	CAP PURCHASE 4 SMALL BUSES	CAP	256	32	32										
LAKE	LAKE COUNTY	4133601	SECT.5310	CAP PURCHASE 2 SMALL BUSES	CAP	125	16	16										



### LAKE - SUMTER METROPOLITAN PLANNING ORGANIZATION 2008/09 - 2012/13 TRANSPORTATION IMPROVEMENT PROGRAM

### TABLE 8 RAIL

										FUNDIN	G SOUR	CES BY YEAR (\$000's	2				
						FED	STA	LOC PRV	FED ST	LOC PRV	FED	STA LOC PRV	FED STA	LOC P	RV FED	STA	LOC PRV
	NAME OR	FM NUMBER		WORK	PROJECT												
COUNTY	DESIGNATION	**DOT	SEGMENT	DESCRIPTION	PHASE		2008/0	19	2	009/10		2010/11	2011.	/12		2012/13	
SUMTER	SR 35 (US 301)	4116654	FROM LION ST N OF CR 232 CSXRR IMPROVEMENT	RAIL CAPACITY PROJECT	PE		346										
					CST	90	345										
SUMTER	SR 44	4116653	CSX RR IMPROVEMENT	RAIL SAFETY PROJECT	PE		90										
					CST	4010	344										
					ROW		345										
SUMTER	SR 44	4187431	WILDWOOD SIDING	RAIL CAPACITY PROJECT	CST	1657		1657									



### LAKE – SUMTER METROPOLITAN PLANNING ORGANIZATION 2008/09 - 2012/13 TRANSPORTATION IMPROVEMENT PROGRAM TABLE 9 AIRPORTS

				AIRPURTS												
									FUNDIN	G SOURC	ES BY YEAR (\$000's	)				
						FED STA	LOC PRV	FED STA	LOC PRV	FED	STA LOC PRV	FED STA	LOC PRY	V FED	STA I	OC PRV
COMPUNIT	NAME OR	FM NUMBER	PROJECT	WORK	PROJECT	2008										
COUNTY	DESIGNATION	**DOT	SEGMENT	DESCRIPTION	PHASE	2008	09	2009.	/10		2010/11	2011/1	Z	4	2012/13	_
LAKE	LEESBURG INTERNATIONAL	4094401	AIRPORT SAFETY IMPROVEMENT PROJECT	AVIATION SAFETY PROJECT	CAP			43	10			578	144		361	90
LAKE	LEESBURG INTERNATIONAL	4094411	CONSTRUCT NEW HANGAR	AVIATION REVENUE/OPERATIONAL	CAP						450 450			4		
LAKE	LEESBURG INTERNATIONAL	4144381	ADD 20,000 GALLON FUEL TANK	AVIATION REVENUE/OPERATIONAL	CAP	200	50							4		
LAKE	LEESBURG INTERNATIONAL	4144391	CAPACITY PROJ - CONSTRUCT GENERAL AVIATION APRON	AVIATION CAPACITY PROJECT	CAP						640 160					
LAKE	LEESBURG INTERNATIONAL	4144401	TERMINAL BUILDING DESIGN	AVIATION REVENUE/OPERATIONAL	CAP							160	40			
LAKE	LEESBURG INTERNATIONAL	4144402	TERMINAL BUILDING CONSTRUCTION	AVIATION REVENUE/OPERATIONAL	CAP										500 5	500
LAKE	LEESBURG INTERNATIONAL	4184721	OVERLAY RUNWAY 3-21& TAXI WAY B, K, & J DESIGN	AVIATION PRESERVATION PROJECT	CAP	180	45									
LAKE	LEESBURG INTERNATIONAL	4184722	OVERLAY RUNWAY 3-21 & TW B, K, & J CONSTRUCT	AVIATION PRESERVATION PROJECT	CAP			500	125		700 175					
LAKE	UMATILLA MUNICIPAL	4094801	AIRPORT SAFETY PRIORITY IMPROVEMENT PROJECTS	AVIATION SAFETY PROJECT	CAP						240 60	247	61	4	446	111
LAKE	UMATILLA MUNICIPAL	4163361	RELOCATE AIRPORT ACCESS ROAD-SKYLINE DR	AVIATION REVENUE/OPERATIONAL	CAP	320	80							4	1 1	/
LAKE	UMATILLA MUNICIPAL	4163371	T-HANGAR SITE DEVELOPMENT	AVIATION REVENUE/OPERATIONAL	CAP	320	80									
LAKE	UMATILLA MUNICIPAL	4163381	AIRCRAFT STORAGE HANGARS	AVIATION REVENUE/OPERATIONAL	CAP			250	250							
LAKE	UMATILLA MUNICIPAL	4208311	T-HANGAR CONSTRUCTION	AVIATION REVENUE/OPERATIONAL	CAP						150 150					

# LAKE COUNTY TRANSPORTATION CONSTRUCTION PROGRAM

2009-2013

**APPENDIX A** 



# 2009-2013 Transportation Construction Program

Prepared By The Department of Public Works Funding and Production Division



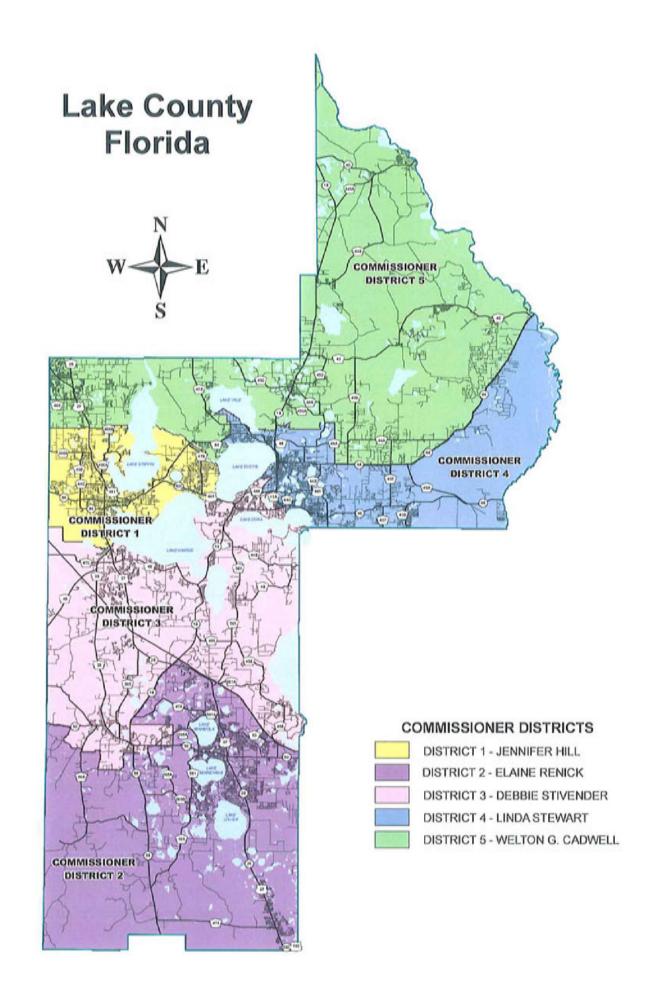
### Lake County Board of County Commissioners Transportation Construction Program Fiscal Year 2009 through 2013

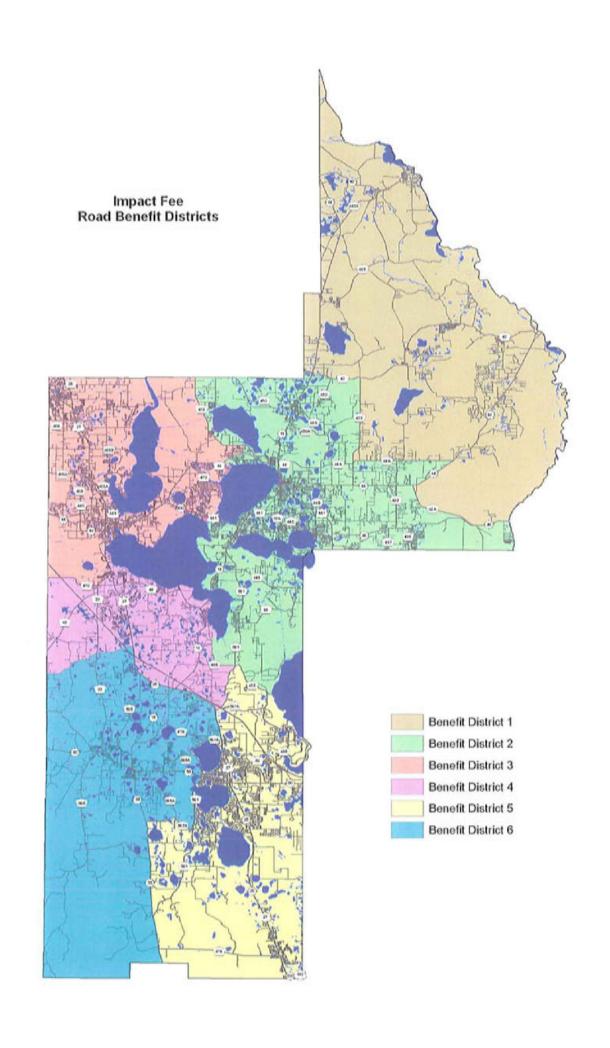
### **Table of Contents**

General Fund - Local Agency Program Projects (Fund 0010)	Page 1
Road Impact Fees Benefit District 1 (Fund 1151)	Page 2
Road Impact Fees Benefit District 2 (Fund 1152)	Page 3
Road Impact Fees Benefit District 3 (Fund 1153)	Page 7
Road Impact Fees Benefit District 4 (Fund 1154)	Page 10
Road Impact Fees Benefit District 5 (Fund 1155)	Page 12
Road Impact Fees Benefit District 6 (Fund 1156)	Page 16
Renewal Sales Tax Capital Projects - Roads - Transportation Improvements (Fund 30	30) Page 18
Renewal Sales Tax Capital Projects - Resurfacing & Sidewalks/Trails (Fund 3030)	Page 19

### Legend

BD	Benefit District
COR	Corridor Study
CST	Construction
DSN	Design
FDOT	Florida Department of Transportation
FE	Final Engineering
IMF	Road Impact Fee Fund
IST	Infrastructure Sales Tax Fund
LAND	Land
LF	Linear Feet
PD&E	Project Development & Environment Study
PE	Preliminary Engineering
PER	Permitting
PR PD&E	Preliminary Project Development & Environment Study
	Right-of-Way
RSF	Resurfacing
	Study
	Surveying





FUNDING SOURCE: GENERAL FUND

### Local Agency Program and County Incentive Grant Projects to be reimbursed by the Florida Department of Transportation \* in thousands

Project Name	Scope of Work	Cost	Estimate	2009 *	2010 *	2011 *	2012 *	in thousand 2013 *
	Construct paved	cost to res	1,350,000 does not include roadway, ost has not been med for funding	1,350 DSN CST				
44 Intersection with C- 19A INTO7034-CD4	Construct turn lanes, FM #422419 Construction costs to be reimbursed in FDOT FY 2010 **	\$	347,000	347 CST		**		
44 Intersection with Construct turn la FM #422420 Construction costs to	Construction costs to be reimbursed in FDOT FY	\$	354,000	354 CST		**		
Mount Homer Road Co 4956 Intersection with David Walker Drive C- 4756 INTO7008-CD3&4	Construct westbound left turn lane and install signal, FM #423967	\$	260,000		260 DSN			
Section 1 from multi-use trail Clermont Trail to #422570 Groveland Park SP308024-CD2&3	Construct 15 foot multi-use trail, FM #422570	\$	670,000	670 DSN				
		\$	2,981,000	2 724	262	0	0	0
	Projected Expenditure Budgeted Amount	25		2,721 2,721	260 260	0	0	0
	Balance			0	0	0	0	0

FUNDING SOURCE: ROAD IMPACT FEES BENEFIT DISTRICT 1

Project Name	Type of Work	Co	st Estimate	2009 *	2010 *	2011 *	2012 *	2013 *
<b>42</b> Intersection with SR-19 INTO3012-CD5	Realign intersection and signalize ~ 1,490 LF	\$	2,050,000	2,050 ROW CST				
445 from SR-19 to Deer Road East C- 9080A W&R05002-CD5	Widen to 30' ~ 7,920 LF	\$	563,000				563 CST	
Total Cost Estimate		\$	2,613,000					
Balance Carried Forwa	rd (from previous year)			1,898	72	300	534	208
Projected New Revenu	ie			224	228	233	238	242
Projected Expenditures				2,050	0	0	563	0
Projected Available Re	venue			72	300	534	208	451

FUNDING SOURCE: ROAD IMPACT FEES BENEFIT DISTRICT 2

Project Name	Type of Work	Cos	st Estimate	2009 *	2010 *	2011 *	2012 *	2013 *
19A from SR-19/US- 441 Ramps to Old 441 5DY06042-CD2&3	Results of PD&E (completed in 2008) ~ 7,650 LF	\$	620,000		620 DSN			
437 from Orange County to C-44A SDY08025-CD485	Project Development & Environment Study, possible realignment	\$	400,000			400 PD&E		
437 Intersection with Wolf Branch Road C- 4583 INTO8024-CD4	Improve intersection and signalize	\$	976,000	976 DSN ROW CST				
441 Old (Alfred Street) from SR-19 to Dora Avenue C-4554 (C-19A) spyo4039-cp3 Interlocal with City of Tavares	Results of PD&E (completed in 2008) ~ 5,850 LF	\$	4,900,000	1,000 DSN ROW	3,900 CST			
441 Old (Heim Road) from Bay Road C-4260 to North McDonald Street 5DY06044-CD384	Results of PD&E (completed in 2008) ~ 14,705 LF	\$	500,000			500 DSN		
441 Old Intersection with Lakeshore Drive C-452 W&R03007-CD4	Improve intersection	\$	1,020,000			60 ROW	960 CST	

FUNDING SOURCE: ROAD IMPACT FEES BENEFIT DISTRICT 2

Project Name	Type of Work	Cost Estimate	2009 *	2010 *	2011 *	2012 *	2013 *
441 Old Intersection with C-46	Improve intersection	\$ 450,0	00 450 DSN CST				
452 Intersection with Apiary Road C-6745 INTOBOOG-CD485	Construct turn lanes	\$ 305,0	00 305 CST				
452 Intersection with South Fish Camp Road C-6549 & Fish Camp Road C-6847	Construct turn lanes	\$ 305,0	00 305 CST				
561 from CR-455 to Country Club Drive C- 3147 spro7019-cp3 Interlocal with Town of Astatula	Project Development & Environment Study	\$ 400,0	00 400 PD&E				
Bates Avenue C-5771 from Eustis City Limits to Estes Road C-5876 w&R98019-CD4	Widen to 24', drainage imp., construct sidewalk on south side, construct turn lanes at int. ~ 7,310 LF	\$ 2,650,0	00 2,650 ROW CST				
Britt Road C-4981 from Wolf Branch Road C-4583 to SR-44 W&R04002-CD4	Rebuild to curb & gutter urban design, landscaping ~ 13,909 LF	\$ 700,0	000	350 ROW	350 ROW		

FUNDING SOURCE: ROAD IMPACT FEES BENEFIT DISTRICT 2

Project Name	Type of Work	(	Cost Estimate	2009 *	2010 *	2011 *	2012 *	2013 *
Buckhill Road, North C-2739 from Lakeshore Blvd to Bald Eagle Drive c2P97026-CD3 Developer's Agreement	Pave ~ 1,320 LF	\$	100,000  Credits Only Cost shared with IMF BD 4	100 CST				
David Walker Drive C- 4756 from Mt. Homer Road C-4956 to Kurt Street W&R08026-CD3&4	Widen to 30', curb & gutter, sidewalk, int. imp., signalize at Kurt Street ~ 4,000 LF	\$	150,000			150 DSN		
Kurt Street from US-441 to West Golflinks Avenue (Eustis) waro6019-CD4	Widen to 3-lane, curb & gutter, sidewalk, drainage imp. at Mt. Homer Road ~ 4,780 LF	\$	250,000		250 ROW			
Round Lake Road C- 4183 Extension from Wolf Branch Road C- 4583 to SR-44 SDY08027-CD4	Project Development & Environment Study to construct new road ~ 13,611 LF	\$	350,000			350 PD&E		
SR-19 Corridor Study spy08028-cps Interlocal with City of Umatilla	Corridor Study of SR- 19 intersections (CR- 450E, CR-450W, CR- 450A, Mills Street C- 7264)		150,000  MPO seeking FDOT participation for CST	150 COR				
SR-44 (formerly C-44B) from US-441 to C-44 (Orange Avenue C- 6068) SP308053-CD4	County participation with FDOT to construct 4-lane road	\$	2,000,000					2,000 CST

FUNDING SOURCE: ROAD IMPACT FEES BENEFIT DISTRICT 2

Project Name	Type of Work	Cost Estimate	2009 *	2010 *	2011 *	2012 *	2013 *
Woodlea Road C- 3840 from Lane Park Road C-3637 to SR-19 W&R04017-CD3	Widen to 24', curb & gutter from SR-19 to Park, construct sidewalk on n. side, bike path ~ 9,505 LF	\$ 500,000	500 ROW				
Total Cost Estimate		\$ 16,726,000					
Balance Carried Forward	d (from previous year)		7,390	3,256	111	315	1,409
	(adjusts for payback from IST fund	ds in 2009, \$376,219 balance)	2,702	1,975	2,014	2,054	2,096
Projected Expenditures			6,836	5,120	1,810	960	2,000
Projected Available Rev	enue		3,256	111	315	1,409	1,505

FUNDING SOURCE: ROAD IMPACT FEES BENEFIT DISTRICT 3

Project Name	Type of Work	Cost Estimate	2009 *	2010 *	2011 *	2012 *	2013 *
25A (Dixie Avenue) from Fruitland Street to Miller Street/C-466A waro4003-co1	Improve drainage, construct sidewalk, install signal at Berckman Street ~ 2,600 LF	\$ 250,000				250 ROW	
25A (Dixie Avenue) from C-466A to US-441 w&R04003-CD1	Widen to 24', construct sidewalk, and intersection improvements ~ 2,100 LF	\$ 250,000				250 ROW	
44 Intersection with C- 44 (Leg A) INTO6043-CD1 #3 in C-44 Corridor Study - Short term improvements	Realign, construct turn lanes on C-44, C- 44 (Leg A) & Shady Acres Road C-5124	\$ 50,000	50 DSN				
44A (Griffin Road C- 4909) Intersection with Beecher St INTO6009-CD1 Interlocal with City of Leesburg	Construct turn lane	\$ 50,000					50 DSN
466 from Sumter County to US-27/441 & Lemon Street C-7405 S0Y03008-CD1	5	\$ 12,000,000  Estimate does not include cost share with The Villages for the segment extending from Sumter County to Rolling Acres Road or SBM TRIP Funds to be received from FDOT	12,000 ROW CST				
466A (Miller Street) from Sumter County to US-27/441 spr03008-cp1	Widen to 4-lane with paved shoulders and improve intersection ~ 16,170 LF	\$ 1,250,000			1,250 ROW		
		-					

FUNDING SOURCE: ROAD IMPACT FEES BENEFIT DISTRICT 3

Project Name	Type of Work	Cos	t Estimate	2009 *	2010 *	2011 *	2012 *	2013 *
470 from Sumter County to C-33/C-48 SDY01003-CD3	Widen to 4-lane ~ 20,815 LF	4, Ad	400,000  ared with IMF BD ditional funding urce needed	250 ROW	150 ROW			
473 from 5-lane section to C-44 sproso29-cp1	Project Development and Environment Study ~ 14,060 LF	\$	200,000				200 PD&E	
473 Intersection with Treadway School Road C-5335 INTO6007-CD1	Improve intersection	\$	550,000			550 CST		
Edwards Road C- 7009 from US-27/441 to Gray's Airport Road C-7310 c2P97045-CD5	Extend and pave ~ 8,350 LF	\$	325,000	75 ROW	250 CST "part"			
Lake Ella Road C- 6604 from April Hills Boulevard to US-27/441 NRD02006-CD185	Realign & improve intersection, add turn lanes, and signalize at US-27 ~ 2,885 LF	\$	3,300,000	300 ROW	1,300 CST	1,700 CST		
Lake Ella Road C- 6604 from Sumter County to April Hills Boulevard S0708030-CD185	Corridor Study of the roadway network	\$	300,000				300 COR	

FUNDING SOURCE: ROAD IMPACT FEES BENEFIT DISTRICT 3

Project Name	Type of Work	Cost Estimate	2009 *	2010 *	2011 *	2012 *	2013 *
Lake Griffin Road C- 7611 from Lemon Street C-7405 to end SDY08031-CD5	Corridor Study of the roadway network	\$ 300,000				300 COR	
Northwest Lake County Corridor SDY08047-CD185	Corridor Study for a north-south roadway west side of Fruitland Park, Lady Lake & Leesburg	\$ 500,000  MPO seeking FDOT participation					500 COR
Radio Road C-5433 from Treadway School Road C-5335 to Jackson Road C-5432 w&R98029-CD1	Widen to 2-lane divided, sidewalk, and signal at Treadway School Road, ~ 2,384 LF	\$ 100,000	100 ROW				
Radio Road C-5433 from US-441 to Treadway School Road C-5335 w8R98029-CD1	Widen to 2-lane divided ~ 7,750 LF	\$ 1,200,000			1,200 ROW		
Rolling Acres Road C- 6903 from CR-466 to Griffin Avenue C-7807 spyn8048-cps Interlocal with Town of Lady Lake	Project Development and Environment Study ~ 7,950 LF	\$ 100,000			100 PD&E		
Total Cost Estimate		\$ 21,125,000					
Balance Carried Forward Projected New Revenue Projected Expenditures	(from previous year)		10,262 3,135 12,775	622 3,198 1,700	2,120 3,262 4,800	581 3,327 1,300	2,608 3,393 550
Projected Available Reve BCC Approved 08/19/2008	nue	Pag	e 9 of 19	2,120	581 CIP 200	2,608 9-2013 FINAL 0819	5,452 908 BCC.xls:LLC:9,

FUNDING SOURCE: ROAD IMPACT FEES BENEFIT DISTRICT 4

\* in thousands

Project Name	Type of Work	Co	st Estimate	2009 *	2010 *	2011 *	2012 *	2013 *
470 from Sumter County to C-33/C-48 spr01003-cp3	Widen to 4-lane ~ 20,815 LF		400,000 t shared with IMF BD Additional funding source needed	250 ROW	150 ROW			
<b>48 (Part)</b> from C- 470/C-33/C-48 to 1,320' E of US-27 <i>soyo1003-co3</i>	Widen to 4-lane ~ 6,910 LF	\$	400,000  Additional funding source needed	250 ROW	150 ROW			
561 Intersection with US-27 INTO8032-CD2	Construct right and dual left turn lanes	\$	150,000 Cost shared with IMF BD 5			150 DSN ROW		
Buckhill Road, North C-2739 from Lakeshore Blvd to Bald Eagle Drive czpg7026-cp3 Developer's Agreement		\$	100,000  Credits Only Cost shared with IMF BD 2	100 CST				
Revels Road, East C- 2837 & Lakeshore Blvd from SR-19 to Central Ave www.oso33-co3 Interlocal with Town of Howey	int. improvements at E Revels Road	\$	100,000	100 DSN				
Number Two Road C- 3024 from CR-48 to SR- 19 W&R08034-CD3		\$	1,000,000	200 PE DSN				800 CST "part"

Total Cost Estimate \$ 2,150,000

FUNDING SOURCE: ROAD IMPACT FEES BENEFIT DISTRICT 4

Project Name	Type of Work	Cost Estimate	2009 *	2010 *	2011 *	2012 *	2013 *
Balance Carried Forwa	ard (from previous year)		1,000	347	299	406	668
Projected New Reven	ue		247	252	257	262	267
Projected Expenditure	25		900	300	150	0	800
Projected Available Re	evenue		347	299	406	668	135

FUNDING SOURCE: ROAD IMPACT FEES BENEFIT DISTRICT 5

Project Name	Type of Work	(	Cost Estimate	2009 *	2010 *	2011 *	2012 *	2013 *
455 Ext (Hartle Road C-1362) from Hartwood Marsh Rd C- 0854 to SR-50 NRD04040-CD2	Construct new 2-lane road, acquire ROW for 4-lane ~ 13,600 LF	\$	1,085,000				585 DSN	500 ROW
455 Intersection with Ridgewood Avenue C-1864 INTO4036-CD3	Construct round-a- bout per PD&E Study	\$	150,000		150 DSN ROW			
50 (Washington St C- 1643) from US-27 to Grassy Lk Rd C-1846 spy07009-cp2 Interlocal with City of Minneola	Preliminary engineering study	\$	60,000	60 PE				
50 Intersection with C- 455 INT97033-CD2&3	Improve intersection	\$	100,000			100 DSN		
50 Intersection with Winter Road C-1464 INTO6027-CD3	Construct turn lane	\$	170,000			170 DSN CST		
561 Intersection with US-27 INTO8032-CD2	Construct right and dual left turn lanes	\$	150,000 Cost shared with IMF BO 4			150 DSN ROW		

FUNDING SOURCE: ROAD IMPACT FEES BENEFIT DISTRICT 5

Project Name	Type of Work	Cost Estimate	2009 *	2010 *	2011 *	2012 *	2013 *
Fosgate Road C-1860 Extension from US-27 to Grassy Lake Road C- 1846 NRD08049-CD2	Construct new 2-lane road	\$ 850,000  Developer funding required above and beyond Road Impact Fees		650 DSN ROW "part"	200 ROW "part"		
Hancock Road C- 1254 from Hartwood Marsh Road C-0854 to SR-50 W&R05042-CD2	Project Development and Environmental Study ~ 16,990 LF	\$ 450,000					450 PD&E
Hancock Road C- 1254 Ext from US- 27/Lk Louisa Rd C-0847 to Hartwood Marsh Rd C-0854 NRD05043-CD2	Construct new 2-lane road ~ 6,905 LF	\$ 750,000				750 ROW	
Hancock Road, North C-1354 Extension from C-50 to Fosgate Road W&R08042-CD2	Construct new 4-lane road ~ 5,280 LF	\$ 800,000  Developer funding required above and beyond Road Impact Fees	150 DSN ROW "part"	650 ROW "part"			
Hartwood Marsh Road C-0854 Ph. I from US-27 to Hancock Road C-1254 W8R01010-CD2	Widen to 4-lane, improve intersection at US-27 ~ 3,775 LF	\$ 6,750,000  County Incentive Grant Program Project, \$3 million to be received in FDOT 08/09 fiscal year, estimate does not include these funds		3,000 ROW CST	3,750 CST		
Hartwood Marsh Road C-0854 Ph. II from Hancock Road C- 1254 to Orange County WBR01010-CD2	Widen to 4-lane ~ 21,205 LF	\$ 1,550,000	50 ROW			1,500 ROW	

FUNDING SOURCE: ROAD IMPACT FEES BENEFIT DISTRICT 5

Project Name	Type of Work	Cost Estimate	2009 *	2010 *	2011 *	2012 *	2013 *
Hooks Street Ext. Ph.  IV from US-27 to Hooks St Ph III & Grand Hwy NRD06004-CD2 Developer's Agreement	road and widen to 3-	\$ 3,863,500 Estimate does not include developer share	3,864 ROW DSN CST				
Hooks Street Ext. Ph. V from Hancock Road C- 1254 to Jahna Road NRD08043-CD2 Developer's Agreement	Construct new 4-lane	\$ 1,500,000  Estimate indicates partial funding				1,500 CST "part"	
Hooks Street Ext. Ph. VI from Jahna Road to Hartle Road C-1362 NRD08044 Developer's Agreement		\$ 1,500,000  Estimate indicates partial funding				1,500 CST "part"	
<b>Lakeshore Drive C- 1040</b> Bridge #114077 <i>SP306020-CD2</i>	Widen, replace bridge, reconstruct bridge approaches	\$ 70,000	70 DSN				
Lakeshore Drive C- 1040 Intersection with Harder Road C-1039 INTO4046-CD2	Improve intersection and signalize	\$ 500,000		500 CST			
Oswalt Road C-0840 from Lakeshore Drive C- 1040 to Reagan's Run subdivision w&R08035-CD2	Widen to 24', resurface, traffic calming devices ~ 4,570 LF	\$ 50,000			50 DSN		

FUNDING SOURCE: ROAD IMPACT FEES BENEFIT DISTRICT 5

Project Name	Type of Work		Cost Estimate	2009 *	2010 *	2011 *	2012 *	2013 *
SR-50 Reverse Frontage Road from CR-455 to Auto Plex Road spyn8054-cp2	Corridor Study	\$	50,000  To be constructed at developer's expense					50 COR
Total Cost Estimate		\$	20,398,500					
Balance Carried Forward	(from previous year)			2,534	2	38	705	58
Projected New Revenue				1,661	4,987	5,087	5,188	5,292
Projected Expenditures				4,194	4,950	4,420	5,835	1,000
Projected Available Revenue				2	38	705	58	4,351

FUNDING SOURCE: ROAD IMPACT FEES BENEFIT DISTRICT 6

Project Name	Type of Work	Cost	Estimate	2009 *	2010 *	2011 *	2012 *	2013 *
33 from SR-50 to Simon Brown Road C-2013 SDY08036-CD2	Project Development & Environment Study	\$	400,000	400 PD&E				
478 (Cherry Lake Road C-1829) from SR- 19 to E. Apshawa Road C- 2038 & Jalarmy Road C-1838 W&R05018-CD2	Widen and resurface, improve intersection & drainage, construct sidewalk "part" ~ 33,980 LF	\$	400,000	400 ROW				
565 (Villa City Road C-2215) from Bible Camp Road C-1615 to Simon Brown Road C- 2013 w&ROSO37-CD3	Widen to 30', resurface ~ 13,910 LF	\$	100,000	100 DSN				
565A from SR-50 to Lake Minneola Shores C- 1733 (C-561) w&R05030-CD2&3	Widen to 30', resurface ~ 14,500 LF	\$	1,550,000	100 DSN ROW	1,450 CST			
565A (Montevista Road C-1225) from C- 565B (Pine Island Road C-0926) to SR-50 W&R08038-CD2&3	Widen to 30', resurface ~ 24,540 LF	\$	150,000		150 DSN			
Apshawa Road, East C-2038 from Cherry Lake Road C-1829 to US 27 W&R06021-CD3	Widen to 30', curb & gutter "part", resurface, realign int. at US-27, signalize ~ 9,540 LF	\$	650,000	650 ROW				

FUNDING SOURCE: ROAD IMPACT FEES BENEFIT DISTRICT 6

Project Name	Type of Work	Cos	st Estimate	2009 *	2010 *	2011 *	2012 *	2013 *
Bible Camp Road C- 1615 from CR-565 to SR-19 W&ROBO51-CO3	Widen to 24', resurface, construct turn lanes at CR-565 and SR-19 ~ 4,716	\$	1,177,280	250 PE DSN	927 CST			
Mascotte-Empire Road C-1310 from Mt. Pleasant Road C-1412 to Pearl Street W8R08008-CD3	Widen to 24', resurface ~ 5,660 LF	\$	766,000	200 DSN	566 CST			
Mt. Pleasant Road C- 1412 from Mascotte- Empire Road C-1310 to SR-50 W8R08051-CD3	Widen to 30', resurface ~ 9,115 LF	\$	250,000	250 DSN				
SR-50 from CR-565 to SR-33 <i>SDY08052-CD3</i>	Corridor Study through the City of Groveland	\$	500,000			500 COR		
Sunset Avenue and South Sunset Avenue from Mascotte city limit to C-33 (Mascotte) SDY07015-CD3	Widen and resurface ~ 5,820 LF	\$	1,300,000	300 PE DSN	1,000 CST			
Total Cost Estimate		\$	7,243,280					
Balance Carried Forward Projected New Revenue Projected Expenditures	(from previous year)			6,413 654 2,650	4,417 667 4,093	991 680 500	1,171 694 0	1,865 708 0
Projected Available Reve BCC Approved 08/19/2008		Page	4,417 17 of 19	991	1,171 CIP 200	1,865 09-2013 FINAL 081	2,573 908 BCC.xls:LLC:9/3	

#### **Transportation Improvements**

### LAKE COUNTY DEPARTMENT OF PUBLIC WORKS 5 - YEAR TRANSPORTATION IMPROVEMENT PLAN FISCAL YEAR 2009 THRU 2013

FUNDING SOURCE: RENEWAL SALES TAX CAPITAL PROJECTS - ROADS

Project Name	Type of Work	Cos	st Estimate	2009 *	2010 *	2011 *	2012 *	2013 *
439 from SR-44 to C- 44A	Widen to 30', resurface	\$	250,000	250 PE				
44A W&R04029-CD5	~ 8,200 LF							
<b>445</b> Bridge #114047 <i>sp:08039-cos</i>	Rehabilitate bridge	\$	300,000			50 FE	250 CST	
<b>448</b> from C-561 to	Widen to 30',	\$	2,601,000				2,601 CST	
Apopka Beauclair Canal Bridge #114087 w&R06015-CD3	resurface ~ 13,910 LF		2,001,000				2,002 00.	
455 Howey Heights Curve REB98031-CD3	Realign	\$	570,000		570 ROW CST			
Picciola Bridge #114004 SP303003-CD1	Widen to 30', resurface ~ 24,540 LF	\$	3,020,000	20 ROW	1,800 CST	1,200 CST		
Total Cost Estimate		\$	6,741,000					
Balance Carried Forward	(from previous year)			508	309	30	913	237
Projected New Revenue			009, \$376,219 balance)	71	2,091	2,133	2,175	2,219
Projected Expenditures				270	2,370	1,250	2,851	0
Projected Available Reve BCC Approved 08/19/2008	enue		Page	309 <b>18 of 19</b>	30	913 CIP 20	237 009-2013 FINAL 0819	2,456 908 BCC.xls:LLC:9

#### LAKE COUNTY DEPARTMENT OF PUBLIC WORKS 5 - YEAR RESURFACING PLAN FISCAL YEAR 2009 THRU 2013

FUNDING SOURCE: RENEWAL SALES TAX CAPITAL PROJECTS - ROADS

\* in thousands

Project Name	Type of Work	Cost Est	imate	2009 *	2010 *	2011 *	2012 *	2013 *
Countywide Resurfacing Program	Resurface roads throughout Lake County	\$ 2	2,302,000	2,302 RSF				
Countywide Sidewalk and Trail Program	Construct sidewalk and trails throughout Lake County	\$ 1 Includes \$: Carry Forwal		1,400 CST				

Total Cost Estimate \$ 3,702,000

50% of the total estimated funds collected will be used for resurfacing and 10% will be used for sidewalks and trails. The remaining 40% collected will be used for road construction.

# SUMTER COUNTY CAPITAL IMPROVEMENT PROGRAM

2008-2012

**APPENDIX B** 

### SUMTER COUNTY TRANSPORTATION COMPONENT OF THE CAPITAL IMPROVEMENT PLAN PUBLIC WORKS CAPITAL REVENUE AND EXPENSE PLAN

#### **LEGEND**

PD&E: PRELIMINAR)

PE: DESIGN, PERMITTING AND SURVEY

ROW: RIGHT OF WAY ACQUISITION, LEGAL FEES ETC.

**CEI:** CONSTRUCTION ENGINEERING INSPECTION AND STAKING

**CONST**: CONSTRUCTION

**ST:** SECONDARY GAS TAX

**CTT: CITIZENS TRANSPORTATION TRUST** 

TRIP: TRANSPORTATION OF REGIONAL INCENTIVE PROGRAM (FDOT GRANT PROGRAM)

**SCOP:** SMALL COUNTIES OUTREACH PROGRAM (FDOT GRANT PROGRAM)

OFS: OTHER FUNDING SOURCE: (POSITIVE CASH FLOW FROM FDOT, DEVELOPERS, ETC.)

APPROVED BY THE SUMTER COUNTY BOARD OF COUNTY COMISSIONERS 9/23/2008

		LI	MITS					FISCAL YEAR (1,000's)								
NO.	PROJECT NAME	FROM	то	PROJECT DESCRIPTION	CAPACITY IMPROVEMENT	FUNDING SOURCE	PHASE	PRIOR YEARS	2008-09	2009-10	2010-11	2011-12	20012-13	FUTURE	TOTAL	COMMENTS
							PD&E								\$0	
							PE	\$81							\$81	
	CR - 622	CR 622	CR 622	CONSTRUCT 20' RDWY	NO	ST	ROW								\$0	PROJ. INCEPTION FY 03-04
	F&G	0.1. 0.2.2	U. U	00110111001 20 110111		0.	CEI	\$30							\$30	COMPLETED FY 2006-07
							CONST	\$290		_			_		\$290	1
							TOTAL:	\$401	\$0	\$0	\$0	\$0	\$0	\$0	\$401	
							PD&E	<b>0400</b>							\$0	4
							PE ROW	\$100							\$100	4
	CR - 631 C	C-476B	DEAD END	CONSTRUCT 20' RDWY	NO	ST	CEI	\$54							\$0 \$54	COMPLETED FY 2006-07
							CONST	\$501							\$501	+
							TOTAL:	\$655	\$0	\$0	\$0	\$0	\$0	\$0	\$655	+
							PD&E	ψυσσ	ΨΟ	ΨΟ	ΨΟ	ΨΟ	ΨΟ	ΨΟ	\$0	1
							PE	\$75	<del>                                     </del>						\$75	†
				RECONSTRUCT AND			ROW	Ψίο							\$0	PROJ. INCEPTION FY 04-05
	CR - 788	SR 471	EAST TO END	WIDEN FROM 13' to 20'	NO	ST	CEI	\$34							\$34	COMPLETED FY 2007-08
							CONST	\$224							\$224	†
							TOTAL:	\$333	\$0	\$0	\$0	\$0	\$0	\$0	\$333	†
							PD&E								\$0	
							PE	\$180							\$180	
				RECONSTRUCT AND			ROW	\$377							\$377	7
		WIDEN FROM 20' to 24'	NO	ST / SCOP	CEI	\$20							\$20	COMPLETED FY 07-08		
			WIBEITT (CIM 20 to 24			CONST	\$583							\$583		
							OFS	-\$307							-\$307	<u> </u>
							TOTAL:	\$853	\$0	\$0	\$0	\$0	\$0	\$0	\$853	
							PD&E		\$0						\$0	1
				RESURFACE AND			PE		\$146						\$146	4
	0.405	OD 474	OFNITED IIII I	REHABILITATION ADD	NO	OT / 000D	ROW		0.10	***					\$0	TENTATIVE - 2008 SCOP
1	C-48E	SR 471	CENTER HILL	PAVED SHOULDERS - DECISION TO ADD PAVED	NO	ST / SCOP	CEI		\$13	\$60					\$73	SUBMISSION - AWAITING FDOT GRANT DECISION R&R \$ SHOWN
				SHOULDERS PENDING			CONST OFS		\$200	\$1,264 <b>\$</b> 0					\$1,464 <b>\$0</b>	GRANT DECISION RAR \$ SHOWN
				ON OCCUPENT LINE			TOTAL:	ΦO	<b>\$250</b>		eo.	®O.	<b>Ф</b> О	¢0		+
							PD&E	\$0	\$359 \$0	\$1,324	\$0	\$0	\$0	\$0	\$1,683 \$0	+
				WIDEN FROM 22' TO 24'			PE		\$263						\$263	1
				RESURFACE AND			ROW		Ψ200						\$0	TENTATIVE - 2008 SCOP
2	C-476 W	CR 616	WITHLACOOCHEE	REHABILITATION -	NO	ST / SCOP	CEI		\$11	\$121					\$132	SUBMISSION - AWAITING FDOT
			RIVER	PENDING DECISION TO			CONST		\$200	\$2,434					\$2,634	GRANT DECISION R&R \$ SHOWN
				ADD PAVED SHOULDERS			OFS			\$0					\$0	1
							TOTAL:	\$0	\$474	\$2,555	\$0	\$0	\$0	\$0	\$3,029	<u> </u>
							PD&E								\$0	
							PE	\$622	\$34	\$1,200					\$1,856	PROJECT INCEPTION FY 05-06
			S/O SR 44 (PHASE				ROW	\$295	\$200	\$200	\$153				\$848	APPROVED AS A TRIP CORRIDOR
3	C - 468	FLA TURNPIKE	1)	WIDEN 2 LN TO 4 LN	YES	ST/TRIP	CEI							\$1,950	\$1,950	(\$12,500k CURRENT ESTIMATE
			<b>'</b>				CONST							\$13,000	\$13,000	FOR CONSTRUCTION
						OFS							<b>.</b>	\$0	4	
	<u> </u>				<u> </u>		TOTAL:	\$917	\$234	\$1,400	\$153	\$0	\$0	\$14,950	\$17,654	
		TOTAL CO	NSTITUTIONAL GAS	TAX / 80% PORTION (ST) PR	OJECTS:			\$3,159	\$1,067	\$5,279	\$153	\$0	\$0	\$14,950	\$24,608	

		LII	MITS							F	ISCAL YE	AR (1,000's	s)			
NO.	PROJECT NAME	FROM	то	PROJECT DESCRIPTION	CAPACITY IMPROVEMENT	FUNDING SOURCE	PHASE	PRIOR YEARS	2008-09	2009-10	2010-11	2011-12	20012-13	FUTURE	TOTAL	COMMENTS
							PD&E								\$0	
							PE	\$81							\$81	]
	HUEY	WILDWOOD CITY	CR 139	RE-ALIGNMENT	NO	СТТ	ROW								\$0	COMPLETE FY 07-08
	STREET	LIMITS	0.1.100	TE TEIONWEITT	110	011	CEI								\$0	
							CONST	\$300							\$300	4
							TOTAL:	\$381	\$0	\$0	\$0	\$0	\$0	\$0	\$381	
							PD&E PE	\$15							\$0 \$15	COMPLETE DENDING DOOG
							ROW	φισ							\$0	COMPLETE PENDING BOCC APPROVAL OF FINAL PAYMENT
	C - 48	OVER THE WITHLA	ACOOCHEE RIVER	CRITICAL BRIDGE REPAIRS	NO	СТТ	CEI	\$15							\$15	9/23/2008. COOPERATIVE
							CONST	\$107							\$107	PROJECT WITH CITRUS COUNTY
							OFS	\$0							\$0	50-50 SPLIT.
							TOTAL:	\$137	\$0	\$0	\$0	\$0	\$0	\$0	\$137	1
							PD&E								\$0	
							PE	\$6							\$6	<u> </u>
	C - 470 E	AT CR 417		DRAINAGE IMPROVEMENT	NO	CTT	ROW								\$0	COMPLETED FY 07-08
		•		510 m v (62 mm 116 v 2 m 2 m 2 m		0	CEI	\$4							\$4	
							CONST	\$23							\$23	1
							TOTAL:	\$33	\$0	\$0	\$0	\$0	\$0	\$0	\$33	
							PD&E PE	\$50							\$50 \$0	4
	C 466A						ROW								\$0 \$0	UNDERWAY / BOCC Approved
1	C-466A Phase III US 301	Add Lanes	YES	CTT	CEI								\$0 \$0	02/12/2008		
						CONST								\$0	02/12/2000	
							TOTAL:	\$50	\$0	\$0	\$0	\$0	\$0	\$0	\$50	†
							PD&E	Ψου	ΨÜ	Ψΰ	•	Ψ.	Ψ.	Ψΰ	\$0	2006 SCOP PROJECT DESIGN
							PE	\$325							\$325	UNDERWAY FDOT MAXIMUM
				WIDEN AND RESURFACE			ROW	\$68							\$68	CONTRIBUTION 75% OF
2	CR - 475	SR 44	C - 466	TO 24'; ADD 4 FOOT PAVED	YES	CTT	CEI	\$25	\$25						\$50	ESTIMATED PROJECT COST WITH
				SHOULDERS			CONST	\$1,000	\$1,029						\$2,029	A MAXIMUM CAP OF 110% OF
							OFS	<b>\$</b> 0							\$0	ESTIMATE: 75% OF ESTIMATE = APPROMINATELY \$596,000.
							TOTAL:	\$1,418	\$1,054	\$0	\$0	\$0	\$0	\$0	\$2,472	AFFROMINATELT \$590,000.
							PD&E								\$0	4
	C 470 F		LAKE COUNTY	RESURFACE AND			PE	\$225							\$225	2007 SCOP PROJECT RFP
3	C - 470 E (PHASE 1)	I-75	LAKE COUNTY LINE	REHABILITATION - NO SHOULDER	NO	CTT	ROW CEI		\$123						\$0 \$123	UNDERWAY FOR DESIGN FDOT MAXIMUM CONTRIBUTION
	(, , , , , , , , , , , , , , , , , , ,			CONSTRUCTION			CONST	\$0	\$2,830						\$2.830	\$2,535,612
				<del>-</del>			TOTAL:	\$225	\$2,030	\$0	\$0	\$0	\$0	\$0	\$3,178	1
							PD&E	\$200	\$439	ΨΟ	ΨΟ	ΨΟ	ΨΟ	ΨΟ	\$639	
							PE	7-00	+ .00	\$250	\$250				\$500	FUTURE TRIP CORRIDOR
	C - 470	1 75	LAKE COUNTY	WIDEN OLN TO 4 / CLN	VEC	CTT/CT/TCIC	ROW				\$500	\$1,000	\$1,000	\$1,000	\$3,500	APPLY FOR TRIP DESIGNATION
4	(PHASE 2)	I-75	LINE	WIDEN 2 LN TO 4 / 6 LN	YES	CTT/ST/TRIP	CEI								\$0	2008 - DRI CONCURRENCY
							CONST								\$0	FUNDING IN DEVELOPMENT
							TOTAL:	\$200	\$439	\$250	\$750	\$1,000	\$1,000	\$1,000	\$4,639	
							PD&E								\$0	<u> </u>
							PE	\$51	\$49						\$100	1
5	CR 528	CR 526A	SR 471	IMPROVED 2 LN	YES	CTT	ROW		\$0						\$0	UNDER DESIGN
	(Phase 1)	(Phase 1)				CEI		\$32						\$32	4	
							CONST	<b>0</b> E4	\$530	<b>6</b> 0	<b>6</b> 0	<b>6</b> 0	<b>#</b> 0	<b>6</b> 0	\$530	4
	I						TOTAL:	\$51	\$611	\$0	\$0	\$0	\$0	\$0	\$662	]

		LIN	MITS							F	ISCAL YE	AR (1,000'	s)			
NO.	PROJECT NAME	FROM	то	PROJECT DESCRIPTION	CAPACITY IMPROVEMENT	FUNDING SOURCE	PHASE	PRIOR YEARS	2008-09	2009-10	2010-11	2011-12	20012-13	FUTURE	TOTAL	COMMENTS
							PD&E		\$200	\$150					\$350	
							PE								\$0	
6	C 462	CR 209	C 466A	Add Lanes	YES	СТТ	ROW								\$0	
	0 402	OK 200	0 40074	Add Edillos	120	011	CEI								\$0	
							CONST								\$0	
							TOTAL:	\$0	\$200	\$150	\$0	\$0	\$0	\$0	\$350	
							PD&E PE				\$52	\$170			\$222 \$0	
							ROW								\$0	†
7	CR 501	C 470	C 468	Add Lanes	YES	CTT	CEI								\$0	†
							CONST								\$0	†
							TOTAL:	\$0	\$0	\$0	\$52	\$170	\$0	\$0	\$222	†
			•	RESURFACE AND RE-			PD&E		\$0						\$0	
				STRIPE TO FACILITATE 3 LANE SECTION (TWO			PE		\$150						\$150	
	MORSE	C-466 TO APPROXI	IMATELY 350 FEET	THROUGH W/ TURN LANES AS NEEDED). ADD N.B. TO		077	ROW		\$0						\$0	SCOPE OF WORK TO INCLUDE
8	BLVD. (PHASE 1)	NORTH OF RIO GR	ANDE AVENUE	AND MODIFY SIGNAL AT RIO GRANDE AVENUE AND	NO	CTT	CEI		\$89						\$89	PAVEMENT REPAIRS WHERE BASE FAILURES ARE PRESENT
							CONST		\$890						\$890	
				SAN MARINO DRIVE.			TOTAL:	\$0	\$1,129	\$0	\$0	\$0	\$0	\$0	\$1,129	
							PD&E								\$0	
							PE	\$2		\$100					\$102	
9	CR 528	US 301	CR 526A	IMPROVED 2 LN	YES	CTT	ROW			\$200					\$200	
	(Phase 2)						CEI			\$42					\$42	<del> </del>
							CONST TOTAL:	\$2	\$0	\$675 \$1,017	\$0	\$0	\$0	\$0	\$675 \$1,019	1
							PD&E	ΨΖ	\$221	φ1,017	ψU	ΦΟ	φυ	φυ	\$221	
							PE		ΨZZ1						\$0	†
40	0.400	TUDNIDUZE	110 204	A dd 1 a a a a	VEC	CTT	ROW								\$0	†
10	C 468	TURNPIKE	US 301	Add Lanes	YES	CTT	CEI								\$0	
							CONST								\$0	
							TOTAL:	\$0	\$221	\$0	\$0	\$0	\$0	\$0	\$221	
							PD&E		\$405						\$405	
			LAKE COUNTY				PE				-				\$0	
11	C 48	BUSHNELL	LAKE COUNTY LINE	Add Lanes	YES	CTT	ROW CEI								\$0 \$0	
			LINE				CONST								\$0	†
							TOTAL:	\$0	\$405	\$0	\$0	\$0	\$0	\$0	\$405	†
							PD&E	Ψ0	Ψ100	\$0	70	<b>-</b>	Ψ0	Ψ0	\$0	
	морог	EDOM ADDDOVINA		RESURFACE AND RE-			PE		\$122						\$122	SOORE OF WORK TO INOU ISS
12		FROM APPROXIMATELY 350 FEET NORTH OF RIO GRANDE AVENUE TO		STRIPE TO FACILITATE 3  LANE SECTION (TWO	NO	СТТ	ROW			\$0					\$0	SCOPE OF WORK TO INCLUDE PAVEMENT REPAIRS WHERE BASE
12		EL CAMINO REAL		THROUGH W/ TURN LANES	INO	011	CEI		\$8	\$73					\$81	FAILURES ARE PRESENT
			AMINO REAL CIRCLE	AS NEEDED).			CONST		\$370	\$530					\$900	
							TOTAL:	\$0	\$500	\$603	\$0	\$0	\$0	\$0	\$1,103	
TOTAL (CTT) PROJECTS:										\$2,020	\$802	\$1,170	\$1,000	\$1,000	\$16,000	

		LII	MITS	PROJECT	LEVEL OF	REVENUE	PROJECT			FI	SCAL YE	AR (1,00	0's)			
NO.	PROJECT NAME *	FROM	то	DESCRIPTION	SERVICE IMPROVEMENT	SOURCE	PHASE	PRIOR YEARS	2008-09	2009-10	2010-11	2011-12	2012-13	FUTURE	TOTAL	COMMENTS
							PD&E								\$0	
							PE								\$0	
	C-466	US 301	Lake County	4 Loning	Yes	DISTRICT 1 IMPACT	ROW	\$535							\$535	
	C-400	05 301	Line	4 Laning	res	FEES	CEI								\$0	COMPLETED
						1 220	CONST								\$0	
							TOTAL:	\$535	\$0	\$0	\$0	\$0	\$0	\$0	\$535	
							PD&E								\$0	
						DISTRICT 1	PE								\$0	
	C-466A Phase I	Buena Vista	Lake County	4 Laning	Yes	IMPACT	ROW	\$2							\$2	
		Boulevard	Line	g	. 55	FEES	CEI								\$0	COMPLETED
							CONST	\$10,598							\$10,598	
							TOTAL:	\$10,600	\$0	\$0	\$0	\$0	\$0	\$0	\$10,600	
		ĺ		ĺ			PD&E								\$0	
		ĺ		l		DISTRICT 1	PE								\$0	
	Tatonka Terrace	At (	C-466	New Traffic	No	IMPACT	ROW								\$0	
				Signal		FEES	CEI								\$0	COMPLETED
							CONST	\$196							\$196	
							TOTAL:	\$196	\$0	\$0	\$0	\$0	\$0	\$0	\$196	
							PD&E								\$0	
		D			Yes	DISTRICT 1	PE	<b>#</b> 00	<b>#</b> 500						\$0	
1	C-466A Phase II	Buena Vista Boulevard	CR 139	4 Laning		IMPACT	ROW	\$20	\$500						\$520	
		Doulevalu				FEES	CEI		\$1,000	\$9,042					\$0 \$10,042	
							TOTAL:	\$20	\$1,500	\$9,042	\$0	\$0	\$0	\$0	\$10,042	
							PD&E	\$20	φ1,500	φ9,042	ΦU	φυ	φU	φυ	\$10,562	
							PE								\$0	
						DISTRICT 1										100 FOOT TYPICAL
2	CR 139	SR 44 A	C - 466A	4 Laning	Yes	IMPACT	ROW	\$1,005	\$1,000						\$2,005	APPROVED BY THE BOCC
				, and the second		FEES	CEI								\$0	
							CONST			\$8,781					\$8,781	
							TOTAL:	\$1,005	\$1,000	\$8,781	\$0	\$0	\$0	\$0	\$10,786	
							PD&E								\$0	
				Improved roadway		DISTRICT 1	PE								\$0	
3	C - 462	US 301	C - 466A	number of lanes	Yes	IMPACT	ROW				\$1,800				\$1,800	
•	- :- <u>-</u>			to be		FEES	CEI								\$0	
		ĺ		determined			CONST					\$5,939			\$5,939	
							TOTAL:	\$0	\$0	\$0	\$1,800	\$5,939	\$0	\$0	\$7,739	
							PD&E								\$0	
		l		ĺ		DISTRICT 1	PE								\$0	
4	C - 468		IGE WITH THE	ĺ		IMPACT	ROW	\$170	\$50						\$220	
		FLORIDA	TURNPIKE	ĺ		FEES	CEI								\$0	
							CONST	0.470	0=0	<b>#</b> 2	0.0	0.0	\$12,150	0.0	\$12,150	
		ļ	1				TOTAL:	\$170	\$50	\$0	\$0	\$0	\$12,150	\$0	\$12,370	
							PD&E							\$829	\$829	
		ĺ	C - 466/475	Interchange &	DIS	DISTRICT 1	PE		1					\$1,609	\$1,609	
5	C - 466 (Phase 4)	CR 245	with I-75	Roadway Improvements	Yes	IMPACT	ROW		1					£4.050	\$0	
	5 400 (1 Hase 4)		Interchange	to C-466 / 475		FEES	CEI							\$1,058 \$7,994	\$1,058	
	I	I	I	I	<b>I</b> .		CONST	l	ļ	l			i l	\$7,994	\$7,994	

	NO. PROJECT NAME *	LIN	MITS	PROJECT	LEVEL OF	REVENUE	PROJECT			FI	SCAL YE	AR (1,000	)'s)			
NO.	PROJECT NAME *	FROM	то	DESCRIPTION	SERVICE IMPROVEMENT	SOURCE	PHASE	PRIOR YEARS	2008-09	2009-10	2010-11	2011-12	2012-13	FUTURE	TOTAL	COMMENTS
							TOTAL:	\$0	\$0	\$0	\$0	\$0	\$0	\$11,490	\$11,490	
							PD&E							\$530	\$530	
				DIOTRIOT 4	PE							\$1,610	\$1,610			
6	C - 466 (Phase 5)	US 301	Phase 4	Improvements	Yes	DISTRICT 1 IMPACT	ROW								\$0	
ľ	C - 400 (Filase 3)	03 301	r nase 4	to C-466	163	FEES	CEI							\$876	\$876	
							CONST							\$8,600	\$8,600	
<u> </u>							TOTAL:	\$0	\$0	\$0	\$0	\$0	\$0	\$11,616	\$11,616	
	TOTAL DISTRICT 1 (IMPACT FEE) PROJECTS:					\$12,526	\$2,550	\$17,823	\$1,800	\$5,939	\$12,150	\$23,106	\$75,894			

<sup>\*</sup>Projects in this category are funded by a private developer for purposes of concurrency. Sumter County does not have a direct financial obligation for costs of construction. They are subject to impact fee reimbursement or credit as set forth in agreements between the Board of Sumter County Commissioners and the Developer. Project timing is estimated.

		LIN	MITS	PROJECT	LEVEL OF	REVENUE	PROJECT			FI	SCAL YE	AR (1,00	0's)			
NO.	PROJECT NAME *	FROM	то	DESCRIPTION	SERVICE IMPROVEMENT	SOURCE		PRIOR YEARS	2008-09	2009-10	2010-11	2011-12	2012-13	FUTURE	TOTAL	COMMENTS
							PD&E								\$0	
							PE								\$0	
							ROW								\$0	COMPLETED District 2
						DISTRICT 2	CEI								\$0	Impact Fee
1	C-48W	CR 616	I-75	4 Laning	Yes	IMPACT	CONST	-\$2,766							-\$2,766	reimbursement of ST for C
, i	0.4011	OK 010	173	4 Lanning	103	FEES	DIST 2 REVENUE \$1,000'S	\$407.000	\$74.000	\$74.740	\$75.487	\$76.242	\$77.005	\$77.775	\$862	48 W roadway improvement project. Final Project Cost
							REIMB. BALANCE:	-\$2,359	-\$2,285	-\$2,210	-\$2,135	-\$2,058	-\$1,981	-\$1,904		\$2,765,808
	TOTAL DISTRICT 2 (IMPACT FEE) PROJECTS:							-\$2,359	-\$2,285	-\$2,210	-\$2,135	-\$2,058	-\$1,981	-\$1,904		

		LIN	MITS	DDO IECT	LEVEL OF	DEVENUE	PROJECT			FI	SCAL YE	AR (1,00	0's)				
NO.	PROJECT NAME *	FROM	то	PROJECT DESCRIPTION	SERVICE IMPROVEMENT	REVENUE SOURCE		PRIOR YEARS	2008-09	2009-10	2010-11	2011-12	2012-13	FUTURE	TOTAL	COMMENTS	
							PD&E								\$0		
							PE								\$0		
	US 301	Lyon Street	CR 214	4 Laning	Yes		ROW	\$23							\$23	COMPLETED	
	00 301	Lyon oncer	OK Z14	4 Lanning	103		CEI								E TOTAL  \$0 \$0 \$0 \$23 \$0 \$0 \$0 \$0 \$0 \$0 \$0 \$0 \$0 \$0 \$0 \$0 \$0	COMI LETED	
							CONST									COMPLETED  COMPLETED	
							TOTAL:	\$23	\$0	\$0	\$0	\$0	\$0	\$0			
							PD&E										
							PE										
	US 301	CR 214	N/O C-466	4 Laning	Yes		ROW	\$33							\$33	COMPLETED	
	00 301	OK Z14	14/0 0-400	4 Lanning	103		CEI										
							CONST										
							TOTAL:	\$33	\$0	\$0	\$0	\$0	\$0	\$0	\$33		
							PD&E								\$0		
							PE	\$40	\$10						\$50		
1 4	Impost Foo Undate				No	COUNTY	ROW								\$0		
1 '	Impact Fee Update				INO	WIDE	CEI								\$0		
				1				CONST								\$0	7
							TOTAL:	\$40	\$10	\$0	\$0	\$0	\$0	\$0	\$50		

		LIN	MITS	PROJECT	LEVEL OF	REVENUE	PROJECT			FI	SCAL YE	AR (1,000	)'s)			COMMENTS
NO.	PROJECT NAME *	FROM	то	DESCRIPTION	SERVICE IMPROVEMENT	SOURCE		PRIOR YEARS	2008-09	2009-10	2010-11	2011-12	2012-13	FUTURE	TOTAL	COMMENTS
							PD&E								\$0	
							PE								\$0	\$0 \$0 Possible Cooperative Funding project with the FDOT
١,	US 301	N/O CR 232	N/O NE 110	4 Laning	Yes	COUNTY	ROW								STURE	
	03 301	14/0 CK 232	STREET	4 Lanning	163	WIDE	CEI									
							CONST				\$5,000	\$12,000	\$6,252			
							TOTAL:	\$0	\$0	\$0	\$5,000	\$12,000	\$6,252	\$0		
							PD&E								\$0	
							PE								\$0	
						COUNTY	ROW								\$0	
						WIDE	CEI								\$0	
							CONST								\$0	
							TOTAL:	\$0	\$0	\$0	\$0	\$0	\$0	\$0	\$0	
	TOTAL COUNTYWIDE (IMPACT FEE) PROJECTS:							\$63	\$10	\$0	\$5,000	\$12,000	\$6,252	\$0		

REVENUE PROJECTIONS AND EXPENDITURES

#### **REVENUE PROJECTIONS**

	PROJECTED	PROJECTED	PROJECTED	PROJECTED	PROJECTED	PROJECTED 2012-	SIX (6) YEAR
REVENUE SOURCE	2007-2008	2008-2009	2009-2010	2010-2011	2011-2012	2013	PROJECTION
Repayment of Local Option Fuel Tax / Sale of Gov. Office Building	\$543,000						\$543,000
Ad Valorem	\$723,201	\$618,610	\$649,541	\$682,018	\$716,118	\$751,118	\$4,140,606
Ninth Cent	\$647,766	\$699,675	\$706,672	\$713,738	\$720,876	\$728,085	\$4,216,812
Local Option Fuel Tax	\$3,613,961	\$3,962,394	\$4,002,018	\$4,042,038	\$4,082,459	\$4,123,283	\$23,826,153
Constitutional Gas Tax/20% Portion	\$312,016	\$303,563	\$303,563	\$303,563	\$303,563	\$303,563	\$1,829,831
County Fuel Tax/7th Cent	\$706,089	\$692,068	\$692,068	\$692,068	\$692,068	\$692,068	\$4,166,429
COUNTY TRANSPORTATION TRUST (CTT)	6,546,033	6,276,310	6,353,862	6,433,425	6,515,084	6,598,117	38,722,831
Constitutional Con Toy/200/ Portion (CT)	Φ4 240 OCE	Ф4 202 2E0	£4.074.070	¢4 207 C24	£4.200.407	¢4 242 502	Ф7 COC 000
Constitutional Gas Tax/80% Portion (ST)	\$1,248,065	\$1,262,250	\$1,274,873	\$1,287,621	\$1,300,497	\$1,313,502	\$7,686,808 \$0
Subtotal:	\$7,794,098	\$7,538,560	\$7,628,735	\$7,721,046	\$7,815,581	\$7,911,619	\$46,409,639
ST & CTT FUNDS PROGRAMMED (95% of Estimated Revenue)	\$7,404,393	\$7,161,632	\$7,247,298	\$7,334,994	\$7,424,802	\$7,516,038	\$44,089,157
SCOP GRANT - C-475 from SR 44 to C-466	\$596,000						\$596,000
SCOP GRANT - C-48 from SR 471 to Center Hill		\$1,262,000					\$1,262,000
SCOP GRANT - C-476 from CR 616 to With. River		\$2,272,000					\$2,272,000
SCOP GRANT - C-470 from I-75 to Lake Co. Line.	\$225,000	\$2,311,000					\$2,536,000
CITRUS COUNTY C-48 BRIDGE		\$58,000					
Subtotal::	\$821,000	\$5,903,000	\$0	\$0	\$0	\$0	\$6,724,000
TOTAL REVENUE PROJECTION:	\$8,225,393	\$13,064,632	\$7,247,298	\$7,334,994	\$7,424,802	\$7,516,038	\$50,813,157

#### ST AND CTT EXPENDITURE PROJECTIONS

EXPENDITURE	PROJECTED 2008-2009	PROJECTED 2009-2010	PROJECTED 2010-2011	PROJECTED 2011-2012	PROJECTED 2012-2013	PROJECTED 2013- 2014
LAFENDITORE	2000-2003	2003-2010	2010-2011	2011-2012	2012-2013	2014
CASH BALANCE FORWARD	\$8,050	\$7,051	\$1,222	\$1,649	\$1,653	\$1,605
REVENUE PROJECTIONS	\$13,065	\$7,247	\$7,335	\$7,425	\$7,516	$\bigvee$
ST EXPENDATURES	(\$1,067)	(\$5,279)	(\$153)	\$0	\$0	$\sim$
CTT EXPENDATURES	(\$7,512)	(\$2,020)	(\$802)	(\$1,170)	(\$1,000)	$\bigg / \bigg /$
LESS STORMWATER FUNDING		(\$107)				$\bigg / \bigg /$
LESS PWD OPERATIONS	(\$5,400)	(\$5,670)	(\$5,954)	(\$6,251)	(\$6,564)	$\sim$
LESS PWD EQUIPMENT	-\$85					$\bigg / \bigg /$
BALANCE	: \$7,051	\$1,222	\$1,649	\$1,653	\$1,605	>><

#### REVENUE PROJECTIONS AND EXPENDITURES

	PRIOR YEARS	PROJECTED	PROJECTED	PROJECTED	PROJECTED	PROJECTED 2012-	FIVE (5) YEAR
REVENUE SOURCE - IMPACT FEES	PRIOR TEARS	2008-2009	2009-2010	2010-2011	2011-2012	2013	PROJECTION
Impact Fees-Countywide	\$3,650,000	\$3,650,000	\$3,650,000	\$3,650,000	\$3,650,000	\$3,650,000	21,900,000
Impact Fees Dist 1	\$12,290,000	\$6,050,000	\$6,110,500	\$6,171,605	\$6,233,321	\$6,295,654	43,151,080
Impact Fees Dist 2	\$487,000	\$74,000	\$74,740	\$75,487	\$76,242	\$77,005	787,469
Total Revenue	\$16,427,000	\$9,774,000	\$9,835,240	\$9,897,092	\$9,959,563	\$10,022,659	\$65,838,549

	PROJECTED	PROJECTED	PROJECTED	PROJECTED	PROJECTED	FIVE (5) YEAR
EXPENDITURE (DISTRICT 1 IMPACT FEES)	2008-2009	2009-2010	2010-2011	2011-2012	2012-2013	PROJECTION
CASH BALANCE FORWARD	\$14,534	\$14,298	\$17,858	\$6,146	\$10,517	$\searrow$
REVENUE	\$12,290	\$6,111	\$6,111	\$6,172	\$6,233	\$30,683
EXPENDITURE (FROM TIP SPREADSHEET)	-\$12,526	-\$2,550	-\$17,823	-\$1,800	-\$5,939	-\$34,699
BALANCE	\$14,298	\$17,858	\$6,146	\$10,517	\$10,812	\$48,819

EXPENDITURE (DISTRICT 2 IMPACT FEES)	PROJECTED 2008-2009	PROJECTED 2009-2010	PROJECTED 2010-2011	PROJECTED 2011-2012	PROJECTED 2012-2013	FIVE (5) YEAR PROJECTION
CASH BALANCE FORWARD						$\bigvee$
REVENUE	\$74	\$75	\$75	\$76	\$77	\$300
EXPENDITURE (FROM TIP SPREADSHEET)	\$0	<b>\$</b> 0	\$0	\$0	\$0	\$0
BALANCE	\$74	\$75	\$75	\$76	\$77	\$300

EXPENDITURE (COUNTYWIDE)	PROJECTED 2008-2009	PROJECTED 2009-2010	PROJECTED 2010-2011	PROJECTED 2011-2012	PROJECTED 2012-2013	FIVE (5) YEAR PROJECTION
CASH BALANCE FORWARD	\$5,369	\$9,010	\$12,660	\$11,310	\$2,960	$\bigvee$
REVENUE	\$3,650	\$3,650	\$3,650	\$3,650	\$3,650	\$14,600
EXPENDITURE (FROM TIP SPREADSHEET)	-\$10	\$0	-\$5,000	-\$12,000	-\$6,252	-\$17,010
BALANCE	\$9,010	\$12,660	\$11,310	\$2,960	\$358	\$35,938

COOPERATIVE PROJECTS WITH THE SOUTHWEST FLORIDA WATER MANAGEMENT DISTRICT

	SWFWMD COOPERATIVE	WATERSHED	511465										
NO.	PROJECT NUMBER		PHASE	PRIOR YEARS	2008-09	2009-10	2010-11	2011-12	2012-13	FUTURE	TOTAL	COMMENTS	
		Big Prairie and Gant Lake	PD&E								\$0	ODID FLINDS TO DE	
			PE		\$733.3						\$733		
1	L787		ROW								\$0	UTILIZED FOR L787	
		_	CEI								\$0	ONLY	
		Plans	CONST								\$0	ONLY  NO CBIR MONEY CAN BE USED ON THIS PROJECT - SWFWMD YET TO APPROVE INTERLOCAL AGREEMENT PER GENE ALTMAN W/ SWFWMD NO NE WATERSHED PLANS ARE TO BE FUNDED FOR 2009 - WILL	
			TOTAL:	\$0	\$733	\$0	\$0	\$0	\$0	\$0	\$733		
		Jumper Creek	PD&E								\$0	BE USED ON THIS PROJECT - SWFWMD YET TO APPROVE	
			PE		\$948.0						\$948		
2	L957	Waterchad	ROW								\$0		
1 -	L337	Management Plan	CEI								\$0		
		inanagomone i ian	CONST								\$0		
			TOTAL:	\$0	\$948.0	\$0	\$0	\$0	\$0	\$0	\$948		
			PD&E								\$0	4	
			PE				\$581				\$581		
3	N060	Watershed	ROW								\$0		
l ĭ		Management Plan	CEI								\$0	<u>-1</u>	
		Management Plan C									\$0		
			TOTAL:	\$0	\$0.0	\$0	\$581	\$0	\$0	\$0	\$581	REAPPLY IN 2010	