FISCAL YEARS 2004/05-2008/09 ADOPTED MAY 26, 2004



Prepared by the Lake-Sumter Metropolitan Planning Organization 123 N. Sinclair Avenue Tavares, FL 32778

This report was financed in part by the Federal Highway Administration, Federal Transit Administration, Florida Department of Transportation and participating local governments.

LAKE-SUMTER METROPOLITAN PLANNING ORGANIZATION MEMBERS

Commissioner Debbie Stivender, Chairman Lake County Board of County Commissioners

Commissioner Ben Perry, Vice-Chairman City of Leesburg

Commissioner Jennifer Hill Lake County Board of County Commissioners

Commissioner Robert Pool Lake County Board of County Commissioners

Commissioner Catherine Hanson Lake County Board of County Commissioners

Commissioner Welton Cadwell Lake County Board of County Commissioners

Commissioner Jim Roberts
Sumter County Board of County Commissioners

Councilmember Frank Caputo City of Clermont

Vice Mayor/Commissioner Frank Royce City of Eustis

Councilmember Ty Miller Town of Lady Lake

Mayor Randall Moye, Jr. City of Minneola

Mayor James Yatsuk City of Mount Dora

Vice Mayor Ted Wicks City of Tavares

MPO Member City of Astatula

Councilmember Sharon Kelly City of Fruitland Park

Councilmember Jim Korp City of Groveland

Mayor Pro Tempore Kenneth Green Town of Howey-in-the-Hills

Mayor Stanley Sloan City of Mascotte

MPO Member City of Montverde

TABLE OF CONTENTS

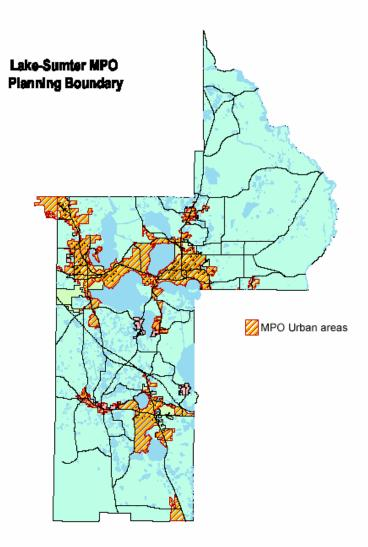
INTRODUCT	TION
PROJECT SI	ELECTION PROCESS
PRIORITY S	ELECTION PROCESS
AMENDMEN	TS TO THE TIP
2004/05-2008	3/09 WORK PROGRAM
1)	State Roads data sheet
2)	State Road Projects Map Local Roads data sheet
3)	Bike Paths, Trails & Sidewalks data sheet
4)	Local Roads, Bike Facilities & Sidewalks Project Map Bridges, Signals & Drainage data sheet
.,	Bridges & Signals Project Map
5)	Transit/TD Commission data sheet
6)	Airports data sheet
7)	Miscellaneous Maintenance data sheet
ABBREVIATI	ONS AND ACRONYMS
	FOR INFORMATION PURPOSES ONLY
LAKE COUN	TY TRANSPORTATION CONSTRUCTION PROGRAM 2004-2008

INTRODUCTION

To carry out the transportation planning process required of the Lake-Sumter Metropolitan Planning Organization, a transportation improvement program (TIP) must be developed for the designated boundary of the Metropolitan Planning Organization (MPO). The designated boundary is shown in the map on this page. In accordance with Title 23 United States Code, the TIP shall:

- Include a priority list of projects to be carried out in the first three years (expanded to 5 years by FDOT);
- Be financially constrained by year and include a financial plan that demonstrates which projects can be implemented using current revenue sources;
- Include all transportation projects proposed for funding under Title 23, U.S.C. including pedestrian walkways, bicycle facilities and transportation enhancement projects; and
- For monitoring progress, identify the criteria and process for prioritizing implementation of transportation plan elements, including intermodal tradeoffs.

The TIP may be modified at any time consistent with procedures established in Title 23 for its development and approval. After approval by the MPO and the Governor, the TIP shall be included without modification into the State TIP (STIP). The first year of the TIP shall constitute an "agreed to" list of projects for project selection purposes from which the implementing agency may proceed with projects.



PROJECT SELECTION PROCESS

The 2004/05-2008/09 Transportation Improvement Program (TIP) is based on the 2020 Long Range Transportation Plan (LRTP) for Lake County and the annual Project Priority Lists developed by Lake and Sumter Counties and submitted to the Florida Department of Transportation (FDOT) for developing its tentative 5-year work program. For information purposes, the Lake County Public Works 5-year Transportation Construction Program is included in a separate section. The Lake-Sumter Metropolitan Planning Organization (LSMPO) will be responsible for updating the 2020 Long Range Transportation Plan to the year 2025. Once the 2025 Plan is adopted, future TIP's will be developed from the 2025 Plan, local government comprehensive plans and other projects identified in accordance with the standard project selection process outlined below. When a project within the MPO planning area has been identified as a potential project, the MPO requests that FDOT and the Federal Highway Administration (FHWA) actively pursue appropriate funding.

The FDOT shall give priority to those projects that are:

- 1. Designed to maximize safe and efficient travel:
- 2. Identified in approved local government comprehensive plans to receive local matching funds in accordance with the provisions of Section 335.20, F.S. or to be funded pursuant to the provisions of Section 339.12, F.S.;
- 3. Within transportation corridors protected by local government action;
- 4. Used in the operation of, or in conjunction with, public transportation facilities; and
- 5. Located within the boundaries of a local government which has made a responsible effort to fund improvements needed to accommodate local traffic.

PRIORITY SELECTION PROCESS

The Transportation Improvement Program is derived from the existing 2020 Long-Range Transportation Plan. The MPO will update this Plan to a year 2025 Long Range Transportation Plan using the priority process described here. The LRTP will have two components, the *Needs Plan* and the *Cost Feasible Plan*. The Needs Plan will identify deficient roadway corridors based upon population, employment and land use projections. The Cost Feasible Plan will prioritize these deficient corridors into four categories based upon a proposed improvement's overall benefit to the highway network as well as available revenues. The Cost Feasible Plan will list the critical road projects that are financially feasible into generalized recommended priorities and eliminate any project that is socially, economically or environmentally undesirable.

MPO staff will evaluate all eligible priority projects based on FDOT and MPO policies. This evaluation will include an objective and technical review of each priority based on a road's level-of-service, physical condition, facility type, benefit to the highway network, construction cost an scheduled work program phase. In addition to the process above, the MPO's advisory committees will consider the following factors in the final determination:

- 1) The project supports the economic vitality of the metropolitan area, especially by enabling global competitiveness, productivity and efficiency;
- 2) Increases the safety and security of the transportation system for motorized and non-motorized users;
- 3) Increases the accessibility and mobility options available to people and freight;
- 4) Protects and enhances the environment, promotes energy conservation and improves the quality of life;
- 5) Enhances the integration and connectivity of the transportation system, across and between modes, for people and freight;
- 6) Promotes efficient system management and operation; and
- 7) Emphasizes the preservation of the existing transportation system.

After the Citizens Advisory Committee and the Technical Advisory Committee prepare their priority recommendations, the MPO Board will review the recommendations for the final MPO adopted Federal and State Priorities. This MPO recommended priority list will then be transmitted to FDOT for the development of the next FDOT Tentative Work Program for Lake and Sumter Counties.

AMENDMENTS TO THE TIP

The MPO may unilaterally add, remove or reschedule any locally funded TIP project that is not a level of service requirement. For all other projects, the federally approved TIP can be modified at any time when there is a joint agreement between the MPO and the FDOT. Modification of a current TIP may also require amendment to the FDOT's Adopted Work Program based on projects that require mid-year rescheduling.

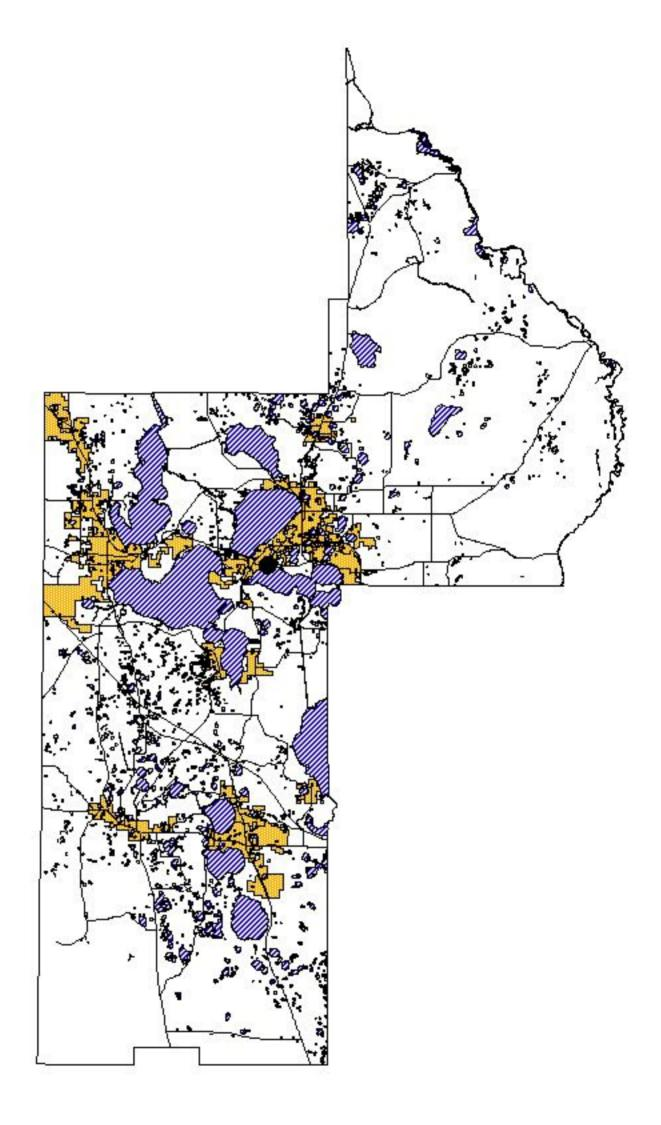
Upon MPO endorsement of the TIP modification, a copy of the modification is sent to the FDOT district office and the Florida Department of Community Affairs (DCA) for consistency review purposes. Therefore, the MPO may not remove or reschedule any local City, County or City/County funded level of service project from a current TIP to a subsequent TIP without an amendment. Action by the FDOT District Secretary is required for all joint TIP amendments that involve projects in the Department's Adopted Work Program that are to be advanced, deleted or rescheduled pursuant to the following provisions of Section 339.135 (7) paragraph c, F.S.:

- a) Any amendment that deletes any project or project phase;
- b) Any amendment that adds a project estimated to cost over \$150,000;
- c) Any amendment that advances or defers to another fiscal year, a right-of-way phase, a construction phase or a public transportation project phase estimated to cost over \$500,000, except an amendment advancing or deferring a phase for a period of 90 days or less; or
- d) Any amendment that advances or defers to another fiscal year, any preliminary engineering phase or design phase estimated to cost over \$150,000, except an amendment advancing or deferring a phase for a period of 90 days or less.


				STAT	E RO	ADS											
					2004			2005			2006			2007		2008	
	Project	Project	Work	Amount	/2005	Fund	Amount	/2006	Fund	Amount	/2007	Fund	Amount	/2008	Fund	/2009 Amount	Fund
County	Number	Segments	Description	000's	Phase	Code	000's	Phase		000's	Phase	Code	000's	Phase	Code	000's Phase	
LAKE-SUMTER MPO	Number	Segments	Description	0003	Filase	Code	0003	Filase	Code	0003	riiase	Code	0003	riiase	Code	000 S Filasi	Code
Lake and Sumter Co.	4166701	LAKE & SUMTER URBAN AREA	MPO PLANNING FUNDS	339	PI	GRANT											
Lake and Sumter Co.		SECTION 5303	PTO STUDIES		PLN	DS				+			1				
Lake and Carrier Co.	1100071	02011011 0000	1100105120		PLN	DU											
					PLN	LF											
SR 40																	
Lake	4106751	FROM MARION CO LINE	PD&E/EMO STUDY	100	PDE	DIH	800	PDE	DS								
		TO VOLUSIA CO LINE															
Lake	4116131	FROM MARION CO LINE	RESURFACING	2808	CST	XA											
		TO 195' W OF RIVER RD										İ					
SR 44 / CR 44B					ı							1					
Lake	4098701	FROM SR 500 US 441	ADD LANES & RECONSTRUCT							2500 F	PΕ	DDR					
		TO SR 44								25 F	PΕ	DIH					
SR 46					•												<u>.</u>
Lake	2382751	SR 500 US 441	PD&E/EMO STUDY	100	PDE	DIH	3000	PDE	DS								
		SEMINOLE CO LINE															
Lake	4135751	FROM CHURCH ST.	RESURFACING	162	CST	DIH											
		TO 500'E OF CR 46@PAVEMNT		3127	CST	DS											
SR 50																	
Lake	2384293	FROM W OF BLOXHAM BLVD	ADD LANES & RECONSTRUCT	3700		DDR										398 ROW	DIH
		TO W OF HANCOCK RD			PE	DIH										2567 ROW	DS
Lake	2384294	HANCOCK RD	ADD LANES & RECONSTRUCT	45	ENV	DS				105 F		DDR	161	ROW	DDR		
		ORANGE CO LINE								56 F	ROW	DIH					
Lake		TURNPIKE TO LAKE CO LINE	ADD LANES & RECONSTRUCT	640	ROW	GRANT											
SR 19																	
Lake	4119811	GROVE ST	RESURFACING		CST	DIH											
		GOLDEN GEM DRIVE		1921	CST	DS											
Lake	4155161	SR 19/48 TO LK HARRIS BRG	RESURFACING				486	CST	SN								
SR 25/US 27																	
Lake	2384211	FR N SR 530/POLK CO LINE	ADD LANES & RECONSTRUCT				1500		LF				750	CST	NHAC		
		TO N OF BOGGY MARSH RD					17763		NHAC								
Lake	2384221	FROM BOGGY MARSH ROAD	ADD LANES & RECONSTRUCT	899	ENV	NHAC		ROW	BNIR	7901 F	ROW	BNIR					
		TO LAKE LOUISA ROAD						ROW	DI								
Lake	2384231	FROM 1000' N LK LOUISA RD	ADD LANES & REHABILITATE PVMNT	105	ENV	NHAC		ROW	BNIR	16572 F	ROW	BNIR	1				
	200/5::	TO W BND RAM ON SR 50	100 1 1150 1 05001070107					ROW	DI			1		007			
Lake	2384241	FROM W BND RAMP @ SR 50	ADD LANES & RECONSTRUCT				2000		LF			1	750	CST	NHAC		
	4446	TO CR 561-A	DEGUES A GIVE				17352	CST	NHAC	1		1	 				
Lake	4116031	FROM SUNSHINE AVENUE	RESURFACING	8177	CST	XL						1					
Late	445000	TO SR 500	ADD LEFT TUDNIL AND					007	DII.				-				
Lake	4150001	SOUTHBOUND AT	ADD LEFT TURN LANE		1			CST	DIH			1	1				Da
		CORLEY ISLAND RD					107	CST	DS	1			1				Page 5

															$\overline{}$
				STATE DO	ADS A	CONT	חי								
				STATE RC	AD5,	CONT	ע								
				2004			2005		2006			2007		2008	
				/2005			/2006		/2007			/2008		/2009	
	Project	Project	Work	Amount	Fund	Amount		Fund	Amount	Fund	Amount		Fund	Amount	Fund
County	Number	Segments	Description	000's Phase	Code	000's	Phase	Code	000's Phase	Code	000's	Phase	Code	000's Phase	Code
SR 500/US 441															
Lake	2383943	PERKINS ST	ADD LANES & RECONSTRUCT						2000 PE	DDR				1697 ROW	
 		SR 44							5 PE	DIH				278 ROW	
Lake	2383944	N.OF GRIFFIN RD	CORRIDOR IMPROVEMENT						1200 PE	DDR				210 ROW	DIH
		TO MARTIN LUTHER KING BLV							10 PE	DIH				2007 ROW	DS
Lake	2383141	FROM LAKE EUSTIS DR	ADD LANES & RECONSTRUCT	26580 CST	DDR				1500 CST	DDR	1				
		TO CR 44B		23 CST	DIH										
				2549 CST	DS										
Late	0000454	EDOMANII I O OTDEET	ADD LANEO & DECONOTRUOT	4000 CST	LF	750	COT	DDD							
Lake	2383151	FROM MILLS STREET	ADD LANES & RECONSTRUCT			750	CST	DDR							
Lake	2202054	TO W OF COLLEGE ROAD	ADD LANGE & DECONCEDUCE	50 PE	DILL	2500	DE	V A	70 FNV	۸۵۷۸	2442	DOW	DDD		
Lake	2383954	FROM MLK TO LAKE ELLA RD	ADD LANES & RECONSTRUCT	50 PE	DIH	3500	PE	XA	70 ENV	ACXA DDR	3442	ROW	DDR		
		TO LAKE ELLA RD							368 ROW 56 ROW	DIH					
Lake	2202055	FROM LAKE ELLA RD	ADD LANES & RECONSTRUCT	50 PE	DIH	4500	DE	ACXA	91 ENV	ACXA	6000	ROW	DDR		
Lake	2303933	TO AVENIDA CENTRAL	ADD LAINES & RECONSTRUCT	50 PE	חוח	4300	PE	ACAA	738 ROW	DDR	0000	KOW	אטט		
		TO AVENIDA CENTRAL							145 ROW	DIH					_
Lake	238/123	FROM W/ CR473/BLUEGILL	MISCELLANEOUS STRUCTURE	30 CST	DIH				143 11000	ווט					+
Lake	2304123	TO E/ OF CR 473/BLUEGILL	WISCELLANEOUS STRUCTURE	1200 CST	DIN										
		10 E/ OF CR 473/BEOLGIEE		10 PE	DS										
Lake	238/12/	FROM .21 MI W/COLLEGE RD	LANDSCAPING	250 CST	DS										
Lake	2004124	TO.2 MI W/LAKESHORE BLVD	271112007111110	250 001	50										+
Lake	2383942	PERKINS STREET	INTERSECTION (MAJOR)		+	146	ROW	DIH	8261 ROW	XA				7417 CST	XA
		N. OF GRIFFIN RD					ROW	XA	020111011	, , ,					
								701							
Sumter	2383957	FROM BUENOS AIRES	ADD LANES & RECONSTRUCT											5 PE	DIH
		TO MARION CO LINE												500 PE	XL
SR 91/TURNPIKE															
Lake	4042143	CR 470 INTERCHANGE (MAJOR)	THERMOPLASTIC	75 CST	PKYR										\top
Lake	4161911	,	ADD 4 LANES	6950 CST	PKBD										
		LEESBURG TOLL PLAZA		2 CST	PKYI										
Lake	4136235		GUARDRAIL IMPROVEMENTS	5889 CST	PKYI										
		LAKE COUNTY MEDIANS													
Lake	4136232	RESURFACING MP 275.7 TO	RESURFACING	11 CST	PKYI										
		281.8 SOUTHBOUND ONLY		5590 CST	PKYR										
Lake	4136233	RESURFACING MP 275.7 TO	RESURFACING				CST	PKYI							
		281.8 - THERMOPLASTIC				705	CST	PKYR							
Lake	4136234	ROADSIDE IMPROVEMENTS &	GUARDRAIL	3772 CST	PKYI										
		GUARDRAIL UPGRADES		26 CST	PKYR										Page 6

STATE ROAD PROJECTS LAKE & SUMTER COUNTIES

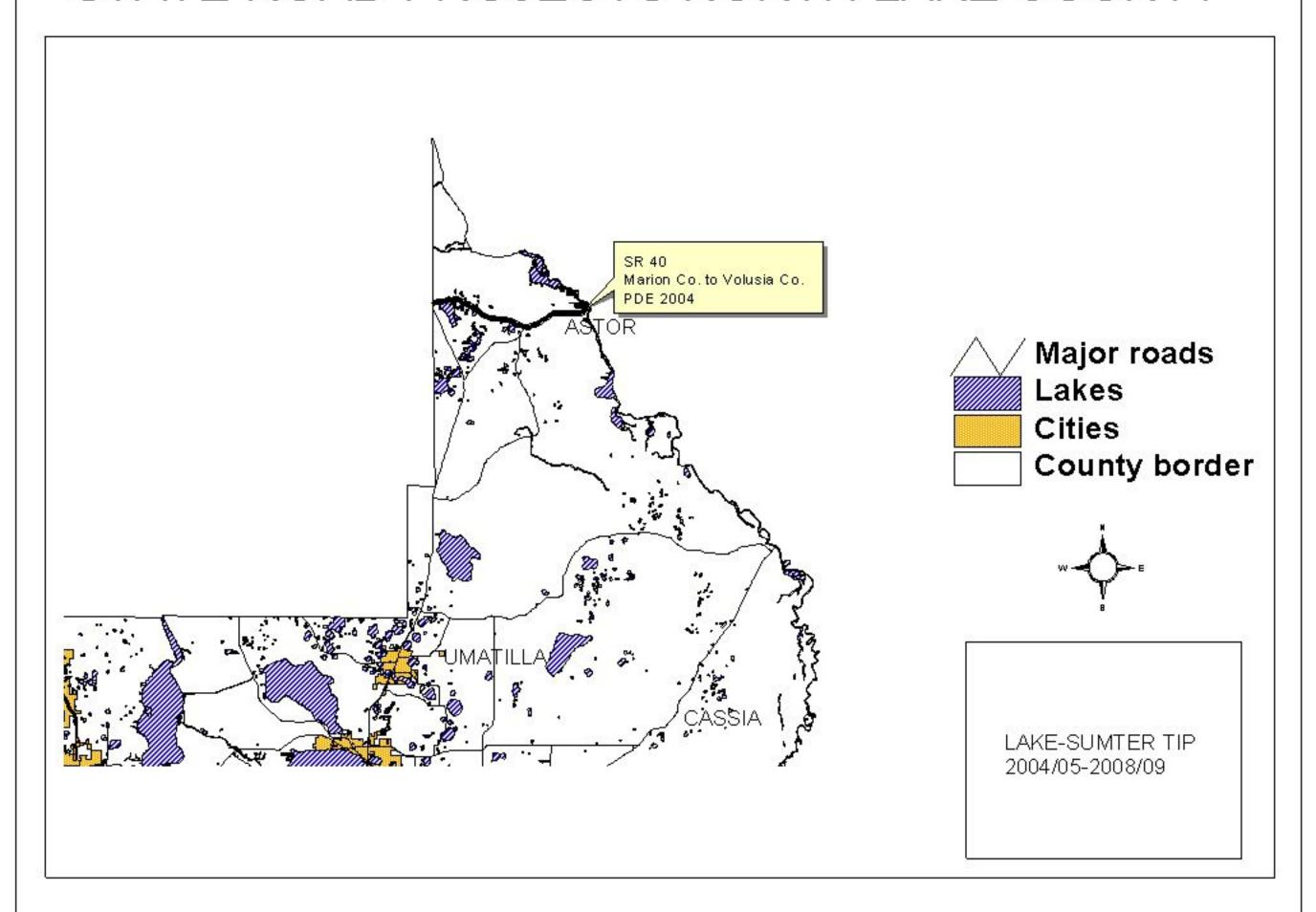




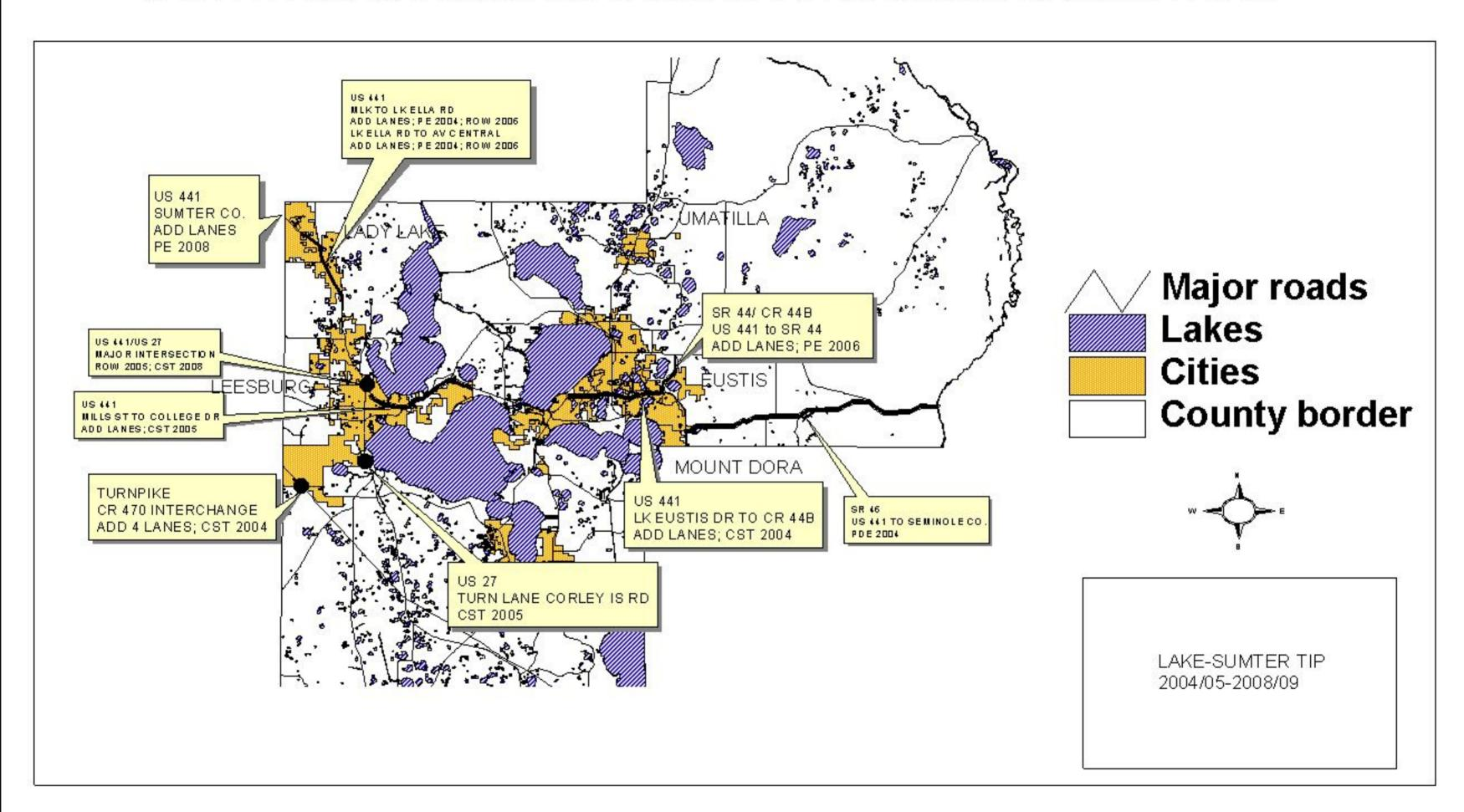


LAKE-SUMTER TIP 2004/05-2008/09

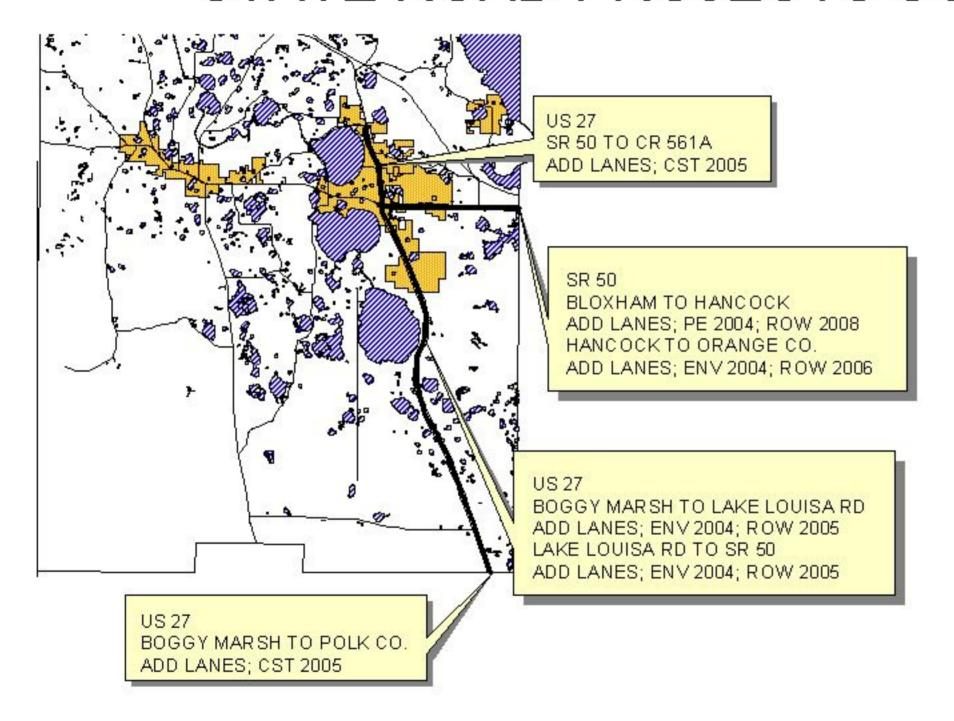
STATE ROAD PROJECTS NORTH LAKE COUNTY



STATE ROAD PROJECTS MID LAKE & SUMTER COUNTIES



STATE ROAD PROJECTS SOUTH LAKE COUNTY





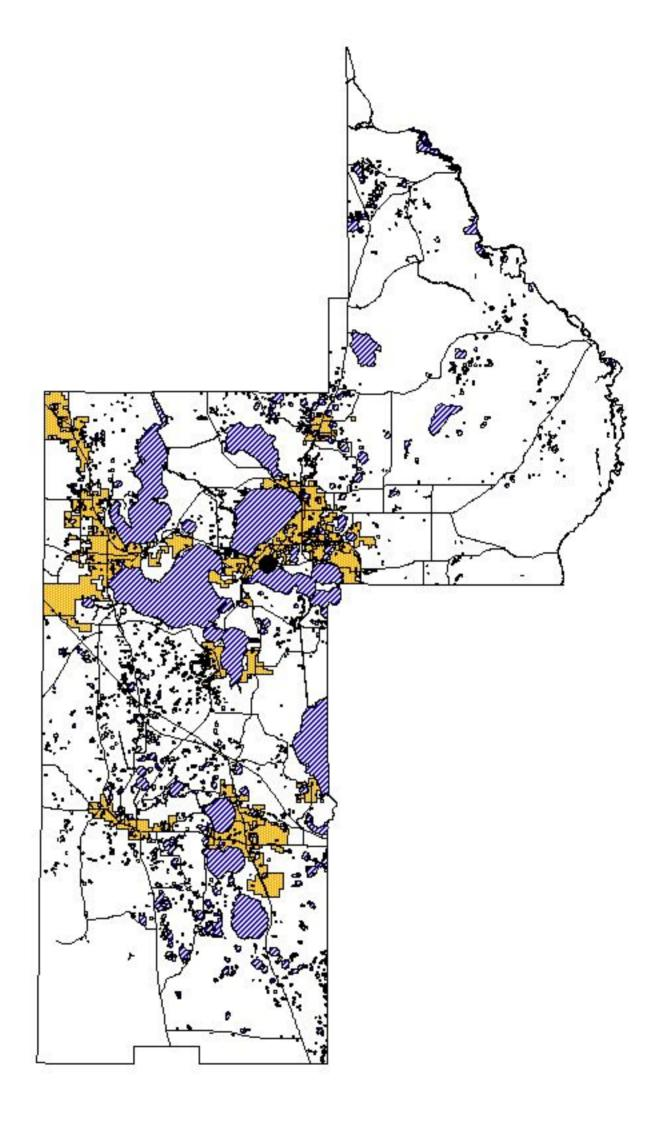


LAKE-SUMTER TIP 2004/05-2008/09


				LOCA	L RO	ADS												1
																		 I
					2004			2005			2006			2007			2008	
					/2005			/2006			/2007			/2008			/2009	
	Project	Project	Work	Amount		Fund												
County	Number	Segments	Description	000's	Phase	Code												
CR 48																		
Lake	4154721	FROM US 27	PAVE SHOULDERS				757	CST	SH									
		TO SR 19					84	PE	SH									
LAKESHORE DRIVE																		
Lake	4133121	FROM CR561	PAVE SHOULDERS	911	CST	SS												
		TO HOOK STREET																
LAKE COUNTY																		
Lake	2435191		PLANNING MODELS/DATA UPDATE				150	PLN	D									Page 11

				BIKE	PATH	IS, TR	AILS	& SIDI	EWAL	.KS								
					2004			2005			2006			2007			2008	
					/2005			/2006			/2007			/2008			/2009	
	Project	Project	Work	Amount	72003	Fund	Amount	72000	Fund	Amount	72001	Fund	Amount	/2000	Fund	Amount	12003	Fund
County	Number	Segments	Description	000's	Phase	Code	000's	Phase	Code	000's	Phase	Code	000's	Phase	Code	000's	Phase	Code
CR48 SIDEWALK	7,44,7,55,	oogo.	2000, p. 10.	0000	1 11000		0000		0000	0000	111400	0000	0000	11100	0000	0000	11100	
Lake	4121421	CR561	SIDEWALK	127	ADM	ACSE												
				127	ADM	SE												
FRUITLAND PARK TRAIL																		
Lake	4161111	FROM GRIFFIN RD	BIKE PATH							125	PDE	SE	166	PE	SE			
		TO LAKE ELLA RD																
TAV-LEE TRAIL PH II					·			·										
Lake	4154311	FROM SR500/CANAL STREET	BIKE PATH							200	PDE	SE	136	PE	SE			
		TO LAKES BLVD																
TAV-LEE TRAIL PH III																		
Lake		FROM EAGLESNEST RD	BIKE PATH							200	PDE	SE	136	PE	SE			
		TO LAKE CO/SUMTER CO LINE																
TAV-LEE TRAILHEAD																		
Lake	4139961	CITY OF TAVARES	MISCELLANEOUS CONSTRUCTION							61	CST	SE						
TRAILS MASTER PLAN																		
Lake	4139941	LAKE COUNTY TRAILS PLAN	RESEARCH				l			35	PDE	SE						Page 12

STATE ROAD PROJECTS LAKE & SUMTER COUNTIES

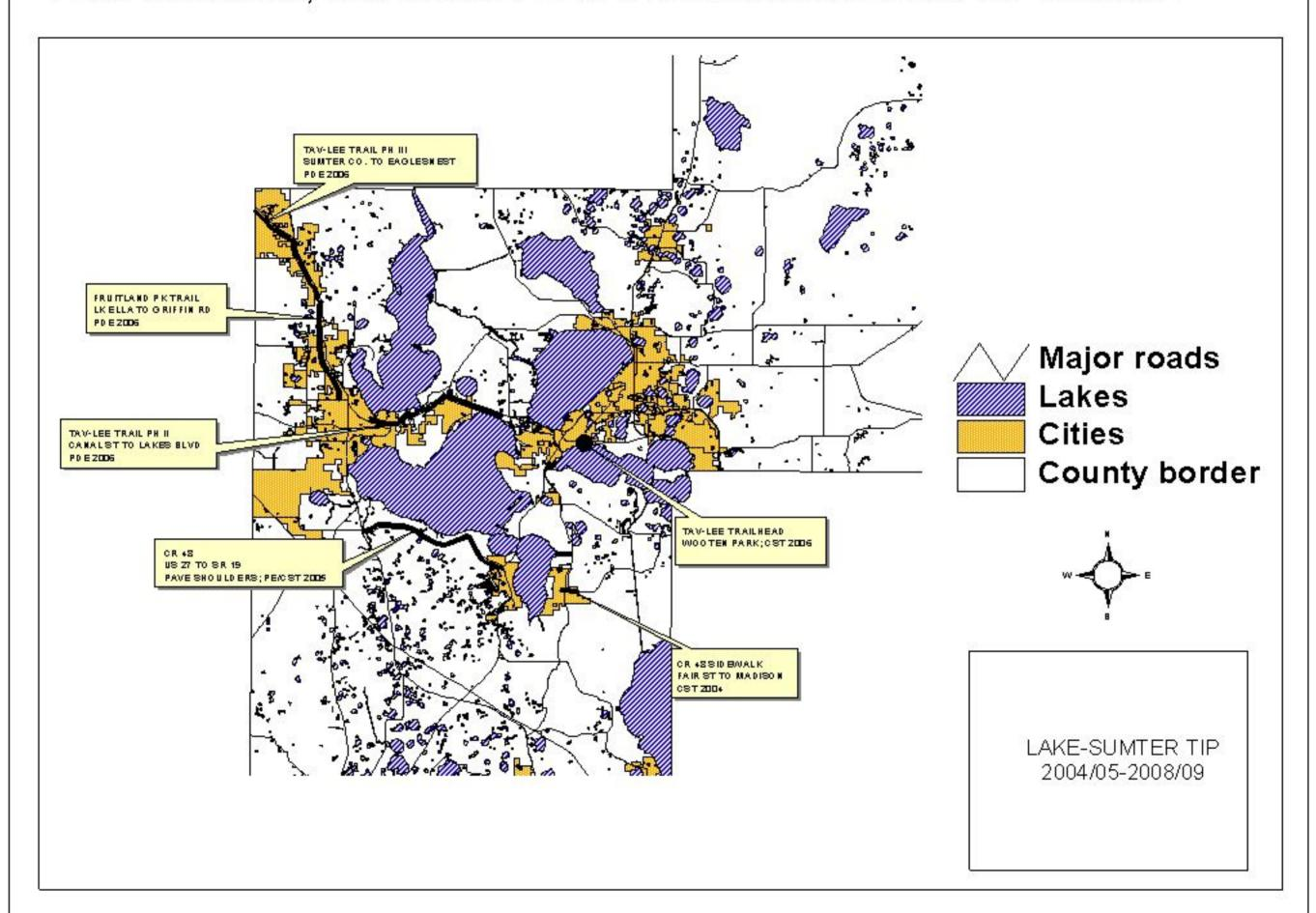


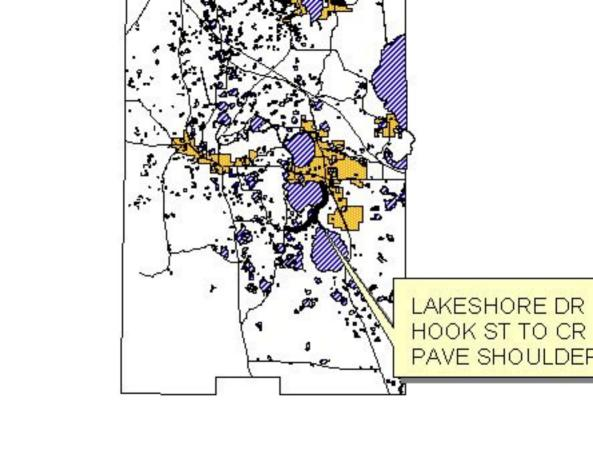




LAKE-SUMTER TIP 2004/05-2008/09

LOCAL ROADS, BIKE FACILITIES & SIDEWALKS MID LAKE COUNTY



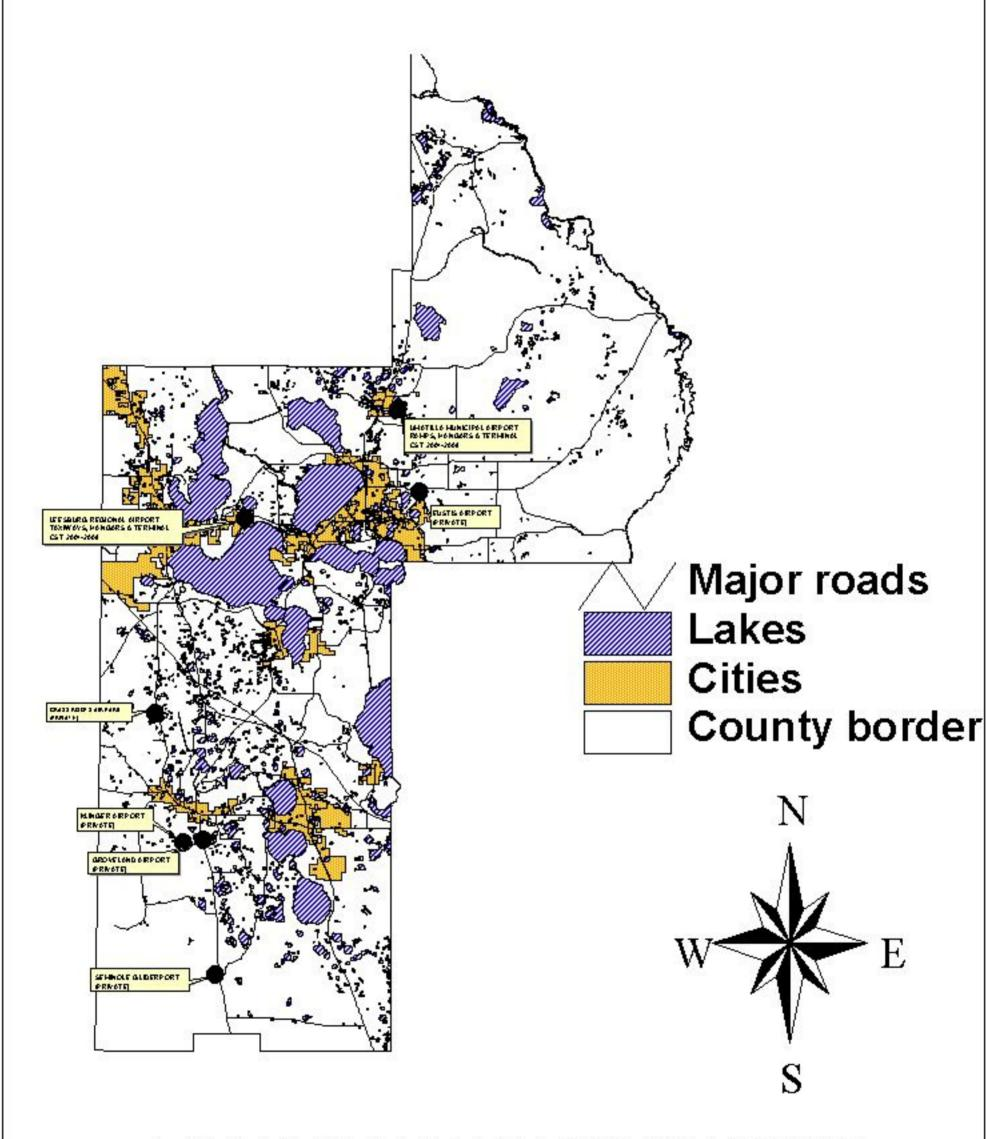


				BRID	GES,	SIGNA	LS &	DRAI	NAGE									
					2004			2005			2006			2007			2008	
	Project	Project	Work	Amount	/2005	Fund	Amount	/2006	Fund	Amount	/2007	Fund	Amount	/2008	Fund	Amount	/2009	Fund
County	Number	Segments	Description	000's	Phase	Code	000's	Phase			Phase	Code	000's	Phase	Code		Phase	
LAKE NORRIS ROAD	Number	Cogments	Becomplient	0003	THUSC	Oouc	0003	THUSC	Oode	0003	THUSE	Oode	0003	THASE	Ocac	0003	THUSC	Oodc
Lake	2414441	BR#114076 NE LAKE CO	REPLACE LOW LEVEL BRIDGE	50	PE	BZAC				1036 0	CST	BZAC						
		3.2MI N OF CR 44A																
LOIS DRIVE BRIDGE																		
Lake	4071651	North of CR 448	REPLACE BRIDGE	30	ROW		21	ROW										
OD 50							44	ENV										
SR 50 Lake	4114001	PALATLAKAHA RIVER	BRIDGE-REPAIR/REHABILITATION				381	CST	BRRP									
Lake		BR # 110027	BRIDGE-REPAIR/REHABILITATION					CST	DIH									
US 27		BIC# 110021					73	001	Diri									
Lake	4086381	BR# 110061 PALATLAKAHA CK	REPLACE LOW LEVEL BRIDGE				1908	CST	BRAC									
		SOUTH BOUND LANE					2		DIH									
US 441																		
Lake		AT LINCOLN AVE & REINIGER	INTERSECTION (MINOR)	331	CST	SS												
110.07/444		FLEA MARKET																
US 27/441 Lake	4140741	FROM CITIZENS BLVD	TRAFFIC SIGNALS		1		01	CST	DIH						1			
Lake		TO EAGLES NEST	TRAFFIC SIGNALS				801		DS									
SR 46		10 27.0220 11201					001	001										
Lake	4162181	FROM CR 437 SOUTH	TRAFFIC SIGNALS					ROW	DIH				36	CST	DIH			
							94	ROW	DS				228	CST	DS			
CR 466												_						_
Lake		INTERSECTION AT ROLLING	TRAFFIC SIGNALS		CST	SH												
SR 19		ACRES RD		11	PE	SH												
Lake	4115651	ΔT SR 44	DRAINAGE IMPROVEMENTS	122	CST	DIH			1						1			
Lake		BAY AND GROVE STREETS	DIANIMAGE HVIF NOVENIENTO	1181		DIN												
Lake	4139501	BATTAND CITCULATE	FABRIC ON SLOPES		CST	DIH												
		DRAINAGE IMPROVEMENTS			CST	DS												
SR 25/500 US 27																		
Lake	4102901	NORTH OF GRIFFIN RD	DRAINAGE IMPROVEMENTS						DIH						DIH			
							70	ROW	DS				305	CST	DS			Page 16

				TRAN	ISIT/1	D COI	MMISSION								
					2004		2005		2006		2	2007		2008	
					/2005		/2006		/2007	•	/:	2008		/2009	
	Project	Project	Work	Amount		Fund	Amount	Fund	Amount	Fund	Amount	Fund	Amount		Fund
County	Number	Segments	Description	000's	Phase	Code	000's Phase	Code	000's Phase	e Code	000's P	hase Code	000's	Phase	Code
LAKE															
Lake	2485241	TD COMMISSION	TD COMMISSION - CAPITAL	51	OPS	LF	51 OPS	LF	52 OPS	LF	52 OF	PS LF			
		T/E GRANT		42	OPS	TDDR	41 OPS	TDDR	41 OPS	TDDR	41 OF	PS TDDR			
				413	OPS	TDTF	417 OPS	TDTF	428 OPS	TDTF	428 OF	PS TDTF			
Lake	2485242	LCB ASSISTANCE	TD COMMISSION - CAPITAL	21	PLN	TDTF	22 PLN	TDTF	22 PLN	TDTF	23 PL	N TDTF			
		COMMISSION TD													
Lake	2461861		OPERATING/ADMIN. ASSISTANCE		OPS	DU	323 OPS	DU	340 OPS	DU					
				190	OPS	LF	323 OPS	LF	340 OPS	LF					
Lake-Section 5311	4161671		OPERATING FOR FIXED ROUTE	279	OPS	DS	288 OPS	DS	299 OPS	DS	308 OF	PS DS	308	OPS	DS
				279	OPS	LF	288 OPS	LF	299 OPS	LF	308 OF	PS LF	308	OPS	LF
Lake	4045381	OPERATING	OPERATING/ADMIN. ASSISTANCE								356 OF	PS DU	374	OPS	DU
		ASSISTANCE									356 OF	PS LF	374	OPS	LF
Lake-Section 5310	4133601		CAPITAL FOR NEW BUSES	36	CAP	DS									
				291	-	DU									
				36	CAP	LF									
Lake-Section 5307	4143301		CAPITAL FOR FIXED ROUTE	7000	CAP	FTA									
				-											
Lake	4143311		CAPITAL FOR FIXED ROUTE	700	CAP	FTA									
SUMTER															
Sumter	2485371	TD COMMISSION	TD COMMISSION - CAPITAL		OPS	LF	19 OPS	LF	20 OPS	LF	20 OF	-			
_		T/E GRANT			OPS	TDDR	23 OPS	TDDR	23 OPS	TDDR	23 OF				
				150	OPS	TDTF	148 OPS	TDTF	152 OPS	TDTF	152 OF	PS TDTF			
Sumter	2485372	LCB ASSISTANCE	TD COMMISSION - CAPITAL	18	PLN	TDTF	18 PLN	TDTF	19 PLN	TDTF	19 PL	N TDTF			
		COMMISSION TD													Page 18

				AIRPO	ORTS												
				AllXi	31110												
					2004			2005			2006			2007		2008	
					/2005			/2006			/2007			/2008		/2009	
	Project	Project	Work	Amount		Fund	Amount		Fund	Amount		Fund	Amount		Fund	Amount	Fund
County	Number	Segments	Description	000's	Phase	Code	000's	Phase	Code	000's	Phase	Code	000's	Phase	Code	000's Phase	Code
LEESBURG REG																	
Lake	4076201	CONSTRUCT TAXIWAY	CONSTRUCT/EXTEND TAXIWAY													250 CAP	DS
		TO HANGARS														250 CAP	LF
Lake	4076421	SECURITY IMPS	PUBLIC TRANS FACILITY SECURITY											CAP	DS		
													60	CAP	LF		
Lake	4081821	HANGAR	CONSTRUCT HANGAR	325		DS											
		CONSTRUCTION		325		LF											
Lake	4094371	FAA IMPROVEMENT PROJECT	AIRPORT IMPROVEMENT			DS											
				150		FAA											
				9	CAP	LF											
Lake	4094411	CONSTRUCT NEW HANGAR	T-HANGAR CONSTRUCTION													325 CAP	DS
																325 CAP	LF
Lake	4097781	INSTALL ADDITIONAL	INSTALL/CONST FUEL FACILITY							160 (DS					
		JET FUEL TANK	CONSTRUCT/EVENINA ARRON							40 (LF					
Lake	4144391	CONSTRUCT APRON	CONSTRUCT/EXTEND APRON							560 (DS					
		E OF TAXIWAY 'B' (PH 2)								140 (CAP	LF					
Lake	4144401	CONSTRUCT	CONST/EXPAND TERMINAL FACILITY											CAP	DS		
		TERMINAL BUILDING											750	CAP	LF		
Lake	4144411	CONSTRUCT	T-HANGAR CONSTRUCTION					CAP	DS								
		T-HANGARS N OF AIRPORT BL					600	CAP	LF								
LIMATULA MUNUCIDAL																	
UMATILLA MUNICIPAL	4004774	CONSTRUCT	T-HANGAR CONSTRUCTION				200	CAP	DS			T			T T		
Lake	4094771		I-HANGAR CONSTRUCTION					CAP	LF								
Lake	4000054	AIRCRAFT STORAGE HANGARS CONSTRUCT AIRCRAFT	CONCTRUCT/EVTEND ADDON	200	CAD	DC	200	CAP	LF								+
Lake	4098251	PARKING RAMP	CONSTRUCT/EXTEND APRON	200 150		DS FAA											+
		PARKING RAIVIP				LF											
Lake	4144561	400	AIRPORT IMPROVEMENT	25	CAP	LF				500 (240	DS					+
Lake	4144361	S TERMINAL AREA BLDGS	AIRPORT IMPROVEMENT							500 (I F					
Lake	4462254	FAA IMPROVEMENT PROJECT	AIRPORT IMPROVEMENT	0	CAP	DS				300 (JAF	LF					+
Lake	4103231	FAA IMPROVEMENT PROJECT	AIRPORT IMPROVEMENT	150		FAA											
					-	LF											+
Lake	4162251	CONSTRUCT AIRCRAFT	CONSTRUCT/EXTEND APRON	9	CAF	LF				240 (`^ D	DS					+
Land	4103331	PARKING APRON	OGNOTIVOTI/EXTEND AFRON						+	60 (I F					+
Lake	/163261	RELOCATE AIRPORT	CONSTRUCT/EXTEND AIRPORT ROAD						+	00 0	<i>></i> ^F	ഥ				320 CAP	DS
Lane	4103301	ACCESS ROAD	OGNOTINOCI/EXTEND AIRFORT ROAD				1		 							80 CAP	LF
Lake	/163271	T-HANGAR SITE DEVELOPMENT	T-HANGAR CONSTRUCTION						+				200	CAP	DS	00 CAF	+
Lanc	4103371	THANGAR SHE DEVELOPMENT	1-HANGAR CONSTRUCTION				 		1					CAP	LF		+
Lake	/163301	AIRCRAFT STORAGE HANGARS	T-HANGAR CONSTRUCTION						+				200	CAF	LF	250 CAP	DS
Land	4103301	AINORAL I STORAGE HANGARS	I-HANGAN CONCINUCTION				1		 							250 CAP 250 CAP	LF
		1							+							230 075	Page 19
							1		1				1		1		i age it

AIRPORTS-LAKE COUNTY



LAKE-SUMTER TIP 2004/05-208/09

				MISC	ΜΔΙΝ	ITENA	NCF										
					1417-411												
					2004			2005			2006			2007		2	008
					/2005			/2006			/2007			/2008			009
	Project	Project	Work	Amount		Fund	Amount		Fund	Amount		Fund	Amount		Fund	Amount	Fund
County	Number	Segments	Description	000's	Phase	Code	000's	Phase	Code	000's	Phase	Code	000's	Phase	Code	000's Ph	nase Code
LIGHTING AGREEMENTS																	
Lake	4136151		LIGHTING	31	MNT	DDR	32	MNT	DDR								
SIGNAL MAINTENANCE					T = = =	T		T = = =	T = = =					1			
Lake		TRAFFIC ENGINEERING	TRAFFIC SIGNALS	133	OPS	DDR	134	OPS	DDR	138	OPS	DDR	142	OPS	DDR	149 OP	S DDR
0 1		CONTRACTS	TRAFFIC CICALAL C	0.5	000	222		000	DDD		000	DDD	07	000	222	00 00	0 000
Sumter		TRAFFIC ENGINEERING	TRAFFIC SIGNALS	25	OPS	DDR	26	OPS	DDR	26	OPS	DDR	27	OPS	DDR	28 OP	S DDR
AESTHETICS		CONTRACTS															
Lake	4157841		ROUTINE MAINTENANCE CONTRACTS							810	MNT	D					
Lake	4137641		ROOTINE MAINTENANCE CONTRACTS							019	IVIINI	U					
AESTHETICS 'MEGA'																	
Lake	2447542	CC 592	ROUTINE MAINTENANCE CONTRACTS	836	MNT	D	836	MNT	D	836	MNT	D					
LAKE ROADWAYS																	
Lake	2441201		ROUTINE MAINTENANCE	3000	MNT	D	3000	MNT	D	3000	MNT	D					
THERMOPLASTIC																	
Lake	4157831	RPM'S AREAWIDE	ROUTINE MAINTENANCE CONTRACTS				150	MNT	D	150	MNT	D	150	MNT	D		
TREE TRIMMING																	
Lake	4157851		ROUTINE MAINTENANCE CONTRACTS	200	MNT	D											Page 21